Results from first survey and roundtable consultations

D5.2

AW-Drones

Grant: 824292

Call: H2020-MG-2-3-2018

Topic: Airworthiness of mass-market drones

Consortium coordinator: Deep Blue Edition date: 20 August 2020

Edition: 00.01.00

Authoring & Approval

Authors of the document

Name/Beneficiary	Position/Title	Date
Peter van Blyenburgh/B&C	Project Contributor	20/07/2020
Damiano Taurino/DBL	Project Coordinator	28/07/2020

Reviewers internal to the project

Name/Beneficiary	Position/Title	Date
Vera Ferraiuolo/DBL	Project Dissemination Manager	20/08/2020
Marco Ducci/DBL	Project Contributor	29/08/2020

Rejected By - Representatives of beneficiaries involved in the project

Name/Beneficiary	Position/Title	Date
------------------	----------------	------

Document History

Edition	Date	Status	Author	Justification
00.00.01	20/09/2019	Draft	Peter van Blyenburgh	Initial draft, outcomes of the first survey
00.01.00	29/11/2019	Issued	Damiano Taurino	Outcomes of the roundtable consultations, Integration of internal reviews



AW-Drones

CONTRIBUTING TO A WELL-REASONED SET OF AIRWORTHINESS STANDARDS FOR MASS-MARKET DRONES

Abstract

This document reports on the outcomes of the first survey and roundtable consultations performed between M1 and M15 in the AW-Drones project..

The document is organized as two distinct parts: the first part is devoted to the presentation of the results of the roundtable consultations with the Advisory Board of the AW-Drones project, while the second part contains the outcomes of the first online survey with stakeholders.

1 Results from first roundtable consultations

AW-Drones project is built upon a solid and structured communication with stakeholders external to the consortium. As extensively described in Deliverable 7.1, the project identified three main categories of stakeholders, with different levels of involvement and means of consultation:

1. Institutional bodies:

- EU and EC: DG-INEA, DG-MOVE (EASA and the European Commission represent the main targets of the project, to be updated constantly on progress, findings and results);
- b. European Joint Undertakings (e.g. SESAR, Clean-Sky);
- c. Regulatory and safety agencies: ICAO, EASA and National CAAs, JARUS;
- d. Standard making bodies: EUSCG, ISO, EUROCAE, ASTM, RTCA, ASD-STAN;
- e. National bodies: National Ministries of Transport, National Agencies.

2. Specialised audience:

- a. AW-Drones Advisory Board
- b. Research community
 - i. R&I institutes;
 - ii. Universities;
 - iii. Private research companies;
- c. Industry
 - i. Drones manufacturers and maintainers;
 - ii. Drones operators;
 - iii. Drones Pilots
 - iv. ANSPs;
 - v. UTM/U-Space Service Providers
 - vi. Industrial associations;
- d. Training Institutes.
- 3. General stakeholders:
 - a. General public;
 - b. Media.

1.1 Advisory Board involvement

Active contribution and participation from a large set of stakeholders are key aspects for the achievement of the objectives of the coordination action. Thus, the project constituted an Advisory Board. This group is composed by experts in the field of drone operations, regulation, airworthiness and standard development. The role of the advisory board consists in: supporting the methodological work of the project, providing review, recommendations and feedback on project activities and findings; to bring an external view into the project and help the consortium answering the following questions:





- "What are the main gaps and bottlenecks in the current development of standards for drones?"
- "What is the safety effectiveness of the standards currently available and under development?

The Advisory Board is also be a channel for the consortium to access information about activities going on worldwide in terms of safety regulation and standards development for drones. The group is exclusively composed of external organisations and will act as an independent advisory body. Its members participate on behalf of their respective organisations. Membership does not imply endorsement of the activities or results of the project by the organisations represented. The Consortium provides the AB with the administrative and logistical support necessary for its operation and compensate members for the costs of their participation. The AB can interact with the project also via mail and phone calls.

As already described in the previous sections, during year 2019 selected members of the project Advisory Board have been invited to contribute to the project workshops and have been individually contacted by the consortium for feedbacks on specific technical topics. The current composition of the Advisory Board is reported here below:

Name	Affiliation	Role	Stakeholder category	Country
Hao Liu	BUAA	JARUS Vice Chair	Safety regulator	China
Giovanni Di Antonio	ENAC	Airworthiness Regulation Department Structures Expert	Safety Regulator	Italy
Carl King	Northrop Grumman	Chair WG 2 (Product) in ISO TC/20 SC/16	Manufacturer/ Standard Making Body Member	Internati onal
Catherine Ronfle-Nadaud	DGAC		Safety Regulator/ANSP	France
Alessandro Gonçalves Adinolfi	ANAC		Safety Regulator	Internati onal
Kakuya Iwata	Japan UAS Industrial Development Association	Executive Director	Manufacturers association	Internati onal
Joe Urli	Australian Certified UAV Operators		Operators Association	Internati onal
Louise Jupp	Terreco Aviation	Director	Operator	Internati onal
Robert Jonker	Clear Flight Solutions		Manufacturer/Operat or	EU

Kenzo Nonami	Japan Drone Consortium (JDC)	Chairman	Operators Association	Japan
Franck Martin	ADP Ingienerie	Aiport Operations development	Operator for innovative applications	France
Stephane Morelli	Azur Drones	General director	Manufacturer/Operat or	France
Anne-Marie Haute	Pilgrim Technology	Maunfacturer/ JARUS advisor for DGAC	Manufacturer Operator	EU
David Roy Guerin	Ozyrpas	Regolatory consultant	Regulatory consultant	UK
Sean Reitz	United drone Holdings	CEO	Manufacturer	Internati onal
Natale Di Rubbo	EASA	Rule making officer UAS	Strategy and Safety Manager Director	EU
Mike Lissone	EUROCONTROL	UAS-ATM Integration Manager		EU
David Bowen	SESAR JU	UAS-ATM Integration Manager		EU
Félix Herrero	AESA		Safety Regulator	Spain
Karim Benmeziane		ASD-STAN WG8 Secretary	Standard Making Body	France
Andrew Thurling	NUAIR Alliance	Chief Technology Officer	Standard Making Body	US
Lorenzo Murzilli	FOCA	JARUS WG-6 Leader	Safety Regulator	Switzerl and
Josef Saurer		DIN responsible on UAS	Standard Making Body	German y
Alain Vallèe	EUROCAE		Standard Making Body	EU



Segiu Marzac	EUROCAE		Standard Making Body	EU
Ségalite Sellem-Delmar	Safran Electronics & Defense	Airworthiness Manager	Manufacturer	EU
Philip Kenul	ASTM	Chair of ASTM Committee F38 on Unmanned Aircraft Systems	Standard Making Body	US

1.2 Roundtable consultations

In June 2019 the AW-Drones consortium and selected Advisory Board Members had a meeting and a collaborative workshop with EASA in Cologne premises. The main objective of the workshop was the review of the approach to data collection (WP 2) and its preliminary results (WP3) with the Advisory Board and EASA experts. EASA personnel involved in the workshop were coming from different departments and working on the following topics:

- C3 datalink and communication, Navigation
- DAA
- Cyber Security
- Organizations
- Crew competences
- Design & Airworthiness: HMI, safety assessment, structure, ECS)

Here below the agenda of the two days' workshop is reported:

	Thursday 6 th June			
14.00	1	Welcome & Introduction	EASA/DBL	
14.05	2	Overview of the AW-DRONES project	DBL	
14.20	3	Overview of standards collection and classification framework	DLR	
14.30	4	Overview of proposed assessment methodology	NLR	
14.50	5	Introduction to group works: topics and objectives	DBL	

15.00	Coffee	Coffee Break		
15.15	6	 Group Sessions: Group 1/A: Avionics (C3 datalink and communication, DAA) Group 2: Design & Airworthiness (HMI, safety assessment) Group 3/A: Organizations 	ALL	
17.30	End o	End of 1 st day		

Friday 7 th June				
09.30	1	Group Sessions: Group 1/B: Avionics (Cyber security, software) Group 2: Design & Airworthiness (structure, ECS) Group 3/B: FCL	ALL	
11.00	Coffe	e Break		
11.15	2	Group Sessions cont'd	ALL	
12.30	3	Closure and Wrap-up	DBL	
13.00	End of 2 nd day			

The main outcome of the workshop have been integrated in AW-Drones deliverable D3.1. In particular the following feedback has been collected from EASA experts and Advisory Board members:

1. Data categorization:

- Comments received from the groups were integrated. The new categorization based on fixed domains and keywords is available in D3.1.
- In the online repository it will be possible to associate more than one keyword to each standard (using a tagging process). Each keyword can be associated to standards already classified in one or more domains (see Section 8).

2. <u>Standards collected:</u>

 All groups provided comments about the standards collected. New standards were added to the table and others removed or classified differently. The detailed feedback is included in D3.1





The minutes of the first EASA workshop with the Advisory Board members can be found at the following link: https://seafile.dblue.it/f/fb6a35daacaf4acab436/?dl=1

Another collaborative workshop in EASA was organised in January 2020, with the objective to consolidate and validate the outcomes of Work Package 4. Some of the considerations emerged in this meeting were included in D4.1.

The minutes of the second EASA workshop with the Advisory Board members can be found at the following link: https://seafile.dblue.it/f/3cf986a03d694fe3af44/?dl=1





SURVEY ON EUROPEAN UAS OPERATIONS & OPERATION RISK ASSESSMENT METHODS



Funded By The European Union





Index - 1/2



		Page
Index Introduction Terms & Exp	lanations:	1-2 3
Operators &Drone MarkeFlight MissioSurvey Mether	et Sectors on Purposes	4 5 7 9
RESULTS		10
Survey Resp - Nominal List		11
- Basic Numb	ers	13
UAS OPS	Section 1 - Current Situation	
	 Market Sectors Flight Envelopes – VLOS, EVLOS, BVLOS Flight Zones – Sparsely/Densely Populated Flight Missions 	14 16
	- Flight Envelopes – VLOS, EVLOS, BVLOS- Flight Zones – Sparsely/Densely Populated	18 20
	Section 2 - Near-Future (1-2 years)	
	 Market Sectors Flight Envelopes – VLOS, EVLOS, BVLOS Flight Zones – Sparsely/Densely Populated 	22 24
	 Flight Missions Flight Envelopes – VLOS, EVLOS, BVLOS Flight Zones – Sparsely/Densely Populated 	26 28
	Section 3 – Comparisons Between Current & Near-F	
	 - Market Sectors – Flight Envelopes - Market Sectors – Flight Zones - Flight Missions – Flight Envelopes - Flight Missions – Flight Zones 	30 31 32 33
	Section 4 - SORA Access & Use	34
OPS RISK	SORA, Standard Scenarios, Predefined Risk Assessi	ment
	Respondents Questions & Responses	35 36
	ANNEX - PART 1 – UAS OPS SURVEY	
Section 1	UAS OPS Survey – Current Operations (4 Flight Mission Purpose Selections – Each with 3 graphs)	39
	 Aerial Photography, Audio-Visual Production, Advertising Agriculture, Fishery, Fish Farming, Forestry Aircraft System or Sub-System Production Cinema & TV Industry Construction & Real Estate Entertainment, Artistic Expression & Sport Environmental Protection & Wildlife Conservation Flight Training / Instruction Heritage Site & Historical Monument Management Humanitarian Aid Insurance (Accident & Claim Investigation) 	40 44 48 52 56 60 64 68 73 77 81



Index - 2/2



		Page
	 Maintenance Mining & Exploration Miscellaneous - Air Show Miscellaneous - Demonstration Miscellaneous - Ferry/Positioning News Gathering & Broadcasting Policy Compliance & Obtaining Legal Proof (no responses) Public Services & Safety Security & Law Enforcement Remote Operations - Non-Sensing Remote Operations - Sensing Testing, Research & Science & Testing Transport Utility Companies (Public & Private) 	84 88 92 94 98 99 101 105 109 111 115 122 126
Section 2	UAS OPS Survey - Future Operations (4 Flight Mission Purpose Selections – Each with 3 graphs)	130
	Aerial Photography, Audio-Visual Production, Advertising Agriculture, Fishery, Fish Farming, Forestry Aircraft System or Sub-System Production Cinema & TV Industry Construction & Real Estate Entertainment, Artistic Expression & Sport Environmental Protection & Wildlife Conservation Flight Training / Instruction Heritage Site & Historical Monument Management Humanitarian Aid Insurance (Accident & Claim Investigation) Maintenance Mining & Exploration Miscellaneous - Air Show Miscellaneous - Demonstration Miscellaneous - Ferry/Positioning (no responses) News Gathering & Broadcasting Policy Compliance & Obtaining Legal Proof Public Services & Safety Security & Law Enforcement Remote Operations - Non-Sensing Remote Operations - Sensing Testing, Research & Science Transport Utility Companies (Public & Private)	131 135 139 143 147 151 153 156 163 167 171 175 179 183 184 187 189 191 195 199 201 205 213 217
Section 3	Risk Analysis Methods – SORA Access & Use Answers to 18 questions illustrated by bar graphs	221 222
	Annex - PART 2 – OPS RISK SURVEY	
Perception	of SORA, Standard Scenarios, Predefined Risk Assessment	227
	Answers to 31 questions illustrated by bar graphs	228

Note: Due to insufficient replies, certain entries in Sections 1 & 2 of the Annex do not contain the full set of graphs.





Introduction & Objective



The non-military Unmanned Aircraft Systems (UAS), as well as the regulatory authorities and the press, make suppositions concerning the drone market (the market sectors involved), as well as the flight operations actually taking place in these market sectors.

These suppositions are not based on inputs received from qualified and quantified UAS operator community members. In addition, there are no commonly accepted definitions of the terms used to identify the market sectors and flight operations, which adds to the confusion.

As a consequence, the information on the current & future drone markets that is getting out to industry (manufacturers & operators), potential customers & investors, policy makers, regulatory authorities, standards producing organisations, as well as the general public, is not necessarily correct. This survey endavors to contribute to correcting this situation.

The UAS OPS survey is based on an operation-centric approach (instead of drone centric). Consequently, it does not make a distinction between UAS based on their size, mass, airframe configuration, or type of propulsion. In order to make it available to the largest amount of European UAS Operators, the UAS OPS and the OPS RISK surveys were made available in 4 languages: English, German, French & Spanish.

This survey was carried out in the context of the AW-Drones Project (www.aw-drones.eu), which is funded by the European Union (EU).

Survey Objective

UAS OPS Survey	Current Situation	Identify the market sectors in which drone flight operations [VLOS, EVLOS, BVLOS - below 500 ft. (150 m) above ground level - above densely or sparsely populated areas] are currently taking place in compliance with the currently applicable rules or regulations .
		Identify the mission purposes of the flight operations [VLOS, EVLOS, BVLOS - below 500 ft. (150 m) above ground level - above densely or sparsely populated areas] currently taking place in compliance with the currently applicable rules or regulations .
	Starting 1 Jan. 2020	Identify the market sectors in which drone flight operations [VLOS, EVLOS, BVLOS - below 500 ft. (150 m) above ground level - above densely or sparsely populated areas] that will take place starting 1st January 2021 in compliance with the new EU Drone regulation.
		Identify the mission purposes of the flight operations [VLOS, EVLOS, BVLOS - below 500 ft. (150 m) above ground level - above densely or sparsely populated areas] that will take place starting 1st January 2021 in compliance with the new EU Drone regulation.
		on the use of SORA / Standard Scenarios / Predefined Risk cation to participate in the OPS RISK Survey.
OPS RISK Survey	Obtain detailed feedbac Risk Assessment.	ck on the use of SORA / Standard Scenarios / Predefined





Terms & Explanations (Of terms used in this survey)



Operator

All respondents to this survey are drone "Operators". In the context of this survey, drone "Operator" should be understood as a company or organisation (non-governmental or governmental) conducting, or planning to conduct, commercial or non-commercial flight operations with drones.

Types of Operation

Commercial

Flights carried out by companies for paying customers (incl. Flight Schools and Test & Demonstration Site Management organisations).

Non Commercial

Flights carried out by companies or organisations without external financial compensation from a customer.

Non-commercial operations include «Corporate Operations», which should be understood as: «Flights carried out by companies or organisations to meet their own internal requirements».

Types of Operator

In the context of this survey, the following types of operators are recognised:

Corporate Entity - Drone Manufacturer & Operator

Corporate Entity - Drone Operator

Corporate Entity - Flight School

Corporate Entity - Research

Corporate Entity - Test & Demonstration Site Management

Corporate Entity - U-Space Service Provider

Governmental Entity - Drone Operator

(non-military; including fire civil defence, coast guard, customs authorities, emergency services, police, environmental & infrastructure maintenance agencies, fire brigades)

Governmental Entity - Research

Academia / University

Non-governmental organisation (NGO)

(e.g. Red Cross, Doctors Without Borders, environmental protection groups)





Terms & Explanations Drone Market Sectors – 1/2



1	Aerial Photography, Audio-Visual Production, Advertising	Flight operations relative to the production of aerial imagery for educational & publicity & informational purposes.
2	Agriculture, Fishery, Fish Farming, Forestry	Flight operations relative to farming (crop cultivation & livestock breeding), inshore & offshore fishing, fish farming, tree cultivation.
3	Aircraft System or Sub-system	Flight operations relative to the research & development and production of drone systems or sub-systems.
4	Production Cinema & TV Industry	Flight operations for the cinema & TV industry relative to the production of feature & documentary films and the creation of special effects.
5	Construction & Real Estate	Flight operations for various purposes relative to all phases of construction & related promotional & sales activities. All applications except maintenance.
6	Entertainment, Artistic Expression & Sport	Flight operations for public entertainment purposes, artistic expression, sporting events and drone races.
7	Environmental Protection & Wildlife Conservation	Flight operations carried out with the purpose to contribute to maintaining or restoring the quality of the natural environment and protecting wildlife.
8	Flight Training / Instruction	Flight operations conducted by flight schools for the purpose of training/instruction of drone pilots (Duo & Solo Flights), qualification verification of pilot license holder (Check Flights) and flights conducted to maintain pilot competence.
9	Heritage Site & Historical Monument Management	Flight operations (incl. maintenance) relative to the conservation & documentation of historical sites & monuments.
10	Humanitarian Aid	Flight operations carried out within the context of natural & man-made disasters by or for non-governmental organisations (NGOs) with the purpose to assist people in need.
11	Insurance (Accident & Claim Investigation)	Flight operations by or for insurance companies.
12	Maintenance	Flight operations for maintenance purposes [e.g. aircraft hulls, buildings, critical infrastructure (breakwaters, bridges, cable cars, canals & locks, dams, dikes, harbours, railways, rivers, relay antennae, roads, highways, runways), industrial installations (e.g. chimneys, cooling towers, flare stacks, holding tanks, offshore platforms, power plants, powerlines, pipelines, pylons, quarries, refineries, solar farms, wind turbines, ships), housing & buildings (thermal isolation mapping)].



13 Mining & Exploration

maintenance.

Flight operations related to exploration (incl. oil & gas), mining and quarry exploitation. All applications, except



Terms & Explanations Drone Market Sectors – 2/2



14	Miscellaneous - Air Show	Flight operation conducted within the context of a public air show.
15	Miscellaneous - Demonstration	Flight operations conducted for regulatory (certification) authorities or potential customers.
16	Miscellaneous - Ferry/Positioning	Delivery flights for the purpose of returning a drone to its base of operations, delivering a new drone from its place of manufacture to its customer, flying a drone from one base of operations to another or flying a drone to or from a maintenance facility for repairs, overhaul or other work.
17	News Gathering & Broadcasting	Flight operations carried out for journalistic purposes.
18	Policy Compliance & Obtaining Legal Proof	Flight missions conducted by international, regional or national governmental organisations (e.g. United Nations agencies, European Commission agencies, national agencies) or by contractors for such organisations, to verify compliance with specific policies and/or to obtain specific legal proof of non-compliance (e.g. International Criminal Court; illegal construction verification; non-respect of agricultural policies).
19	Public Services & Safety	Flight operations conducted by or for civil protection, emergency services, fire brigades & firefighting services, public services (incl. weather & health services), rescue services and utility companies, relative to safety of the general public.
20	Security & Law Enforcement	Flight operations conducted by or for municipal, regional or state police, border guards, coast guard, custom authorities, harbour authorities, authorities responsible for critical infrastructure & sensitive industrial site management.
21	Remote Operations - Non- Sensing	Flight operations with drones equipped with non-imaging payloads, or without any payload, for specific purposes other than indicated in this list.
22	Remote Operations - Sensing	Flight operations with drones equipped with imaging & non-imaging payloads for remote sensing purposes other than indicated in this list.
23	Research & Science	Flight operations conducted for private or public research or scientific purposes. Includes flight operations carried out for the purpose of testing, experimentation, or validation of new concepts and/or technologies for company internal assessment purposes.
24	Transport	Flight carried out for the carriage & delivery of goods or persons.
25	Utility Companies (Public & Private)	Corporate entity or governmental agency performing a service subject to governmental regulation (e.g. communications, gas, railways, transportation, water, WIFI). All applications, except maintenance.



Terms & Explanations Flight Mission Purposes – 1/2



1	Advertising	Towing publicity banners, skywriting, airships with publicity projected from inside on the external envelope or mounted on the external envelope.
2	Aerobatics, Special Effects & Sport	Flight operations for the cinema & TV industry and for public entertainment & sport purposes.
3	Aerial Photography & Film/Video Footage	Production of aerial photography & film/video footage for the production of documentaries, advertisements/video clips, printed publications or news broadcasting (news illustration purposes on television).
4	Broadcasting	Production of aerial film/video footage for news coverage & illustration on TV.
5	Deterring	Flight operation with the purpose to chase animals (e.g. birds) from specific sites.
6	Dispensing	Aerial distribution of solids (e.g. fertiliser, granulates, insects, pamphlets, pellets, seeds, other).
7	Exploration	The act of searching the earth's surface & subsurface with the intent of finding minerals, oil, etc.
8	Identification	The process of recognizing as being a certain person or thing or activity.
9	Inspection	Examination with the intent to find faults, errors, problems, malfunctions or specific phenomena.
10	Localisation	Supplying the geographical coordinates of activities, faults, errors, malfunctions, equipment, structures, persons, livestock or specific phenomena.
11	Manipulation	The modification of a direction or position, or the displacement, of an inert object.
12	Mapping	Process of creating a diagrammatic representation (incl. 3D modelling).
13	Measuring	The process of measuring using a particular standard.
14	Monitoring	Observation on a regular basis over a period of time.
15	Observation	Examination of an activity, person, group, area or phenomena.
16	Patrolling	Searching for a specific activity, person, group or phenomena in a given geographical area on a regular basis
17	Relief Flight	Flight carried out for humanitarian purposes to carry relief supplies such as food, clothing, shelter, medical and other items during or after an emergency and/or disaster.
18	Search & Rescue	Looking for missing persons.
19	Security	Flights carried out to safeguard against unlawful acts
20	Sensing	Looking for & analysing or defining the geographical coordinates of phenomena incl. weather) & transmitting or registering them.
21	Sky Painting	Flights carried out by drones equipped with various types of lighting and/or smoke generating devices to create an aerial spectacle.
22	Sky Writing	Flight carried out to create an aerial written message using smoke generated on the aircraft involved. A computer can generate the master plan and electronic signals can control the smoke output.



Terms & Explanations Flight Mission Purposes – 2/2



23	Special Purpose	Flights serving a specific purpose [e.g. communication & WIFI relay; (tethered) aerial electricity generation].
24	Spotting	Looking for an activity, object, person, group or phenomena & registering their geographical coordinates.
25	Spraying	The process of spreading liquid substances [e.g. insecticide, fertiliser]
26	Surveillance	Close observation of an activity, person, group, area or phenomena.
27	Surveying	Detailed inspection of a geo-referenced section of the earth's surface (incl. structures) with the purpose to study or measure altitudes, angles, distances, phenomena & structures flown over, and recording them.
28	Testing	Ascertaining a capability or correct functioning.
29	Tracking	The process of following something or someone.
30	Transport - Goods	Flight carried out for the carriage & delivery of goods.
31	Transport - Persons	Flight carried out for the carriage & delivery of persons.
32	Validation	Confirmation by examination and provision of objective evidence that the particular requirements for a specific intended use are fulfilled.
33	Water Bombing	Flight carried out to discharge large quantities of liquid on a fire with the intent to extinguish it or stop it from spreading.



Survey Methodology



UAS OPS SURVEY

SECTION 1 - Current Situation

- 1) The respondent declared that he/she is a drone operator.
- 2) The respondent indicated if he/she conducts:
 - "Commercial" operations; or
 - "Non-Commercial" operations.
- 3) The respondent could select:
 - Up to 4 Market Sectors in which he/she is currently active; and
 - Up to 5 Mission Purposes (currently being flown) in each selected Market Sector, indicating if the flight missions are:
 - ♦ VLOS, EVLOS, or BVLOS
 - ♦ Above densely or sparsely populated areas

The respondent selected a first Market Sector (Current) in which he/she is active, and then selected the Flight Missions being flown by him/her in this Market Sector on the next page. The respondent could then continue to a second Market Sector (2 of 4 Market Sectors – Current) in which he/she is active, followed by the corresponding Flight Mission(s) selection on the next page. Subsequently, the respondent could continue to the third and forth Market Sectors in which he/she is active, and the corresponding Flight Mission(s) selection.

If the respondent is currently active in only 1 Market Sector, he/she could continue directly to the Market Sectors in which he/she plans to be active in the future (starting 1 January 2021).

If the respondent is not active in more than one Market Sector (Current), he/she could proceed directly to Section 2 – Situation Starting 1 January 2020.

SECTION 2 - Situation Starting 1 January 2020

The respondent can select:

- Up to 4 Market Sectors in which he/she plans to be active in the future; and
- Up to 5 Mission Purposes that he/she anticipates to fly in each selected Market Sector, indicating if the flight missions are:
 - ♦ VLOS, EVLOS, or BVLOS
 - ♦ Above densely or sparsely populated areas

The procedure is identical to the procedure indicated above.

If the respondent is planning to be active in only one Market Sector in the future he/she can proceed directly to the survey section concerning SORA / Standard Scenarios / Predefined Risk Assessment.

SECTION 3 - SORA / Standard Scenarios / Predefined Risk Assessment - Preliminary

This section has questions with two types of answers: Yes/No & multiple choice.

The purpose of this section is to identify the respondents with knowledge and/or experience with SORA which were then invited to contribute to the more detailed separate "OPS RISK" survey on the same subject matter.

OPS RISK SURVEY

This is a separate survey that was nominally addressed to only the qualified respondents that were identified in the UAS OPS survey. It has questions with two types of answers: Yes/No & multiple choice.

The objective is to obtain feedback on the use of SORA, Standard Scenarios, and Predefined Risk Assessment.







UAS OPS SURVEY

RESULTS



Survey Respondents – 1/2



@ye films bretagne-videos fr France Sollimages be Belgium Actibot DELA R France Germany Delta Adviser France Germany Delta Activation France Delta Activation Germany Delta Activation Delta Adviser Germany Delta Activation Delta Adviser Germany Delta Activation Delta Perspectives Delta Adviser Germany Delta Perspectives				
Actua Drone AEA Energy Ireland AEA Energy Ireland AEA Energy Ireland AEA Energy Ireland Doks. Innovation Dominore Aerial Pictures France Aerial Ventures Demmark Aero Enterprise Austria Aeromedias Aeromedias Aeromedias France Aerol Austria Autrono Mielide Spain Aufricano	@ye.films bretagne-vidéos.fr	France	DELAIR	
Acta Energy Ireland Aeria Pictures France Aerial Ventures Dommark Aero Enterprise Austria Drone Class France Aero-Naulic Formation France Aero-Naulic Formation France Aero-Raulic Formation France Artican Drone Forum UK All'Drone Melide Spain Drone Proble and Video Services Ireland All'Drone All'Drone All'Drone Allamine France Drone Supervision France Drone Allamine France Drones Allamine France Drones Allamine France Drones Allamine France Drones All'Licip, france Drones Allamine France Drones Dronewatch Drone Services France Drones Allamine France Drones Drones Drones Drone Services France France Drones Allamine Dronivo Germany Allametria Dronivo Germany Dronivo Germany Dronivo Germany Allametria Dronivo Germany Dronivo Dronivo Germany Dronivo Germany Dronivo Dronivo Germany Dronivo Dro	360images.be			
AEA Energy Aerlal Pictures France Aerlal Ventures Denmark Aero Enterprise Austria Aeromedias France Drona Dirona Dirona Dirona Dirona Dirona Dirona Metheralands Aeromedias France Aero-Nautic Formation France Aero-Nautic Formation France Aero-Nautic Formation France Aero-Nautic Formation France Aeries Solutions Spain African Drone Forum UK Drone Elegiter Air Mobility by Setec Air Brance Air Mobility by Setec Air Mob	Actibot	Belgium		
Aerial Pictures Demark Aero Enterprise France Aero Adulto Formation France Aero Avalto Formation Air Mobility by Setec Airbus Defence and Space Airb				
Aerial Ventures Aero Enterprise Austria Aeromedias Aeromedias France Aero-Audic Formation France Aero-Nautic Formation France African Drone Forum UK Drone Elegion France Alforone Melide Spain Air Mobility by Setec France Airo-Nautic Formation Airo-Mobility by Setec France Alto-Lip, fr F				
Aero Enterprise Aeromedias France Airomome Forum UK Airomome Melide Airomome Melide Airomome Melide Airomome Melide Airomome Melide Airomomedias Airomomedias Airomomedias Airomomedias Airomomedias Alametris France Altichip in France Alternation Alternation Alternation Alternatio				
Aeromedias France Aero-Naulic Formation Spain Affican Drone Forum UK Drone Effect France Affican Drone Forum UK Drone Effect France AirDrone Melide Spain France AirDrone A				•
Aero-Pautic Formation France Aertes Solutions Spain Arto-Nautic Formation France Aertes Solutions Spain Arto-Nautic Formation France Aertes Solutions Spain Air Drone Forum UK Drone Estakadi Drone Estakadi Spain Air Mobility by Setec France Airbus Defence and Space Germany AlphaLink Engineering Germany Germany Drone Supervision France Alticulp. France Drone Supervision France Drone Supervision France Drone Supervision Metherlands Alto Drone Supervision Metherlands Dunarea de Jos University of Galati Dunarea de Jos University of Gal	· ·			
Aero-Nautic Formation Artec Solutions Spain African Drone Forum UK African Drone Forum UK African Drone Forum UK AirDrone Mellide Air Mobility by Setec Airbus Defence and Space Airbus Defence and				
Aertec Solutions African Drone Forum UK African Drone Melide Ajrobolity by Stetc Airbus Defence and Space Airbus Defence and Space Airbus Defence and Space Airbus Defence and Space Alticlip.fr France Applied IPR Association A l'Ouest Images France Alteracy Alteracy France Alteracy Alteracy France Alteracy Alteracy Alteracy Alteracy Alteracy Alteracy Alteracy France Alteracy				
African Drone Forum AirDrone Mellide AirDrone Mellide Air Mobility by Setec Airbus Defence and Space Airbus Defence Airbus Drone Right Airbus Defence Airbus Drones Airbus Defence Airbus Drones Airbus Defence Airbus Drones Airbus D			1	
AirDrone Melide Air Mobility No Setec Altraner Altraner Altraner Altraner Altraner Altraner Altraner Anto Drones Altraner Applied IPR Ansociation A l'Ouest Images Areance A				
Air Mobility by Setec Airbus Defence and Space AlphaLink Engineering Allametris Alticip, fr France Drone Prance Drone Prance Netherlands Netherlands Netherlands Alticip, fr Netherlands ACZ-LFPM ANWE Medical Air Assistance ANE Akademie / Drone Safety Association A l'Ouest Images France Alticip, fr France Drone Service Alticip, fr Netherlands ACZ-LFPM ANWE Medical Air Assistance Alticip, fr Netherlands ACZ-LFPM ASACAL Colip, fr France Alticip, fr France Dronewatch Netherlands Droning You Droning You Droning You Droning You Dronivo Germany France Dronede the Viewlerlands Netherlands Alticip, fr France Dronede Su University of Galati Dutch Filingnoup Alterlands Alterlan		_		
Airbus Defence and Space AphaLink Engineering Germany Altametris France Drones Supervision France Alticulp. France Drones Supervision Prance Drones France Drones France Drones France Drones Supervision Prance Prance Drones France Drones Supervision Prance Prance Prance Alticulp. France Drones Supervision Prance Prance Prance Prance Prance Prance Prance Alto Drones Supervision Prance Pr		•		
Albalink Engineering Altametris France Alticilip.fr France Alticilip.fr France Alticilip.fr France Alticilip.fr France Alticilip.fr France Alticilip.fr France France Alticilip.fr France Alticilip.fr France France Alticilip.fr France France Trance Droneable Dronely Dronely Dronely Dronely Netherlands Dronily Netherlands Netherlands Netherlands Netherlands Netherlands Netherlands Netherlands Netherlands N				
Altanetris Alticilp, fr France Applied IPR Alticilp, fr Applied IPR Alticilp, fr Applied IPR Alticilp, fr Alticilp, fr Applied IPR Alticilp,	·	•		
Alticlip.fr Alticlip.fr Alticlip.fr Alticlip.fr France Altinime France France DroneDreams! DroneWatch Dronify Netherlands Alticlip.fr Netherlands Alticlip.fr France Italy Dronify Netherlands Alticlip.fr Netherlands Dronify Netherlands Net				
Altinime Alto Drones Alto Droning Alto Hilling Alto France Belgium Belgium Belgium Alto Alto Alto Drone Belgium Alto Drone AniWalls Production Belgium Altoniew Drone Aniwalls Prance Belgium Altoniew Drone Aniwalls Prance Belgium Altoniew Drone Belgium Altoniew Drone Belgium Prone Aniwalls Prance Belgium Prone Aniwalls Prone Belgium Prone Aniwalls Prone Belgium Prone Belgi				
Alto Drones Italy UK Dronify Netherlands AML Technology UK Droning You Spain Oroning You Spain Oroning You Germany ANNWB Medical Air Assistance Netherlands France Prance Dronotique France Netherlands Association A l'Ouest Images France UK Dronotique Prance Netherlands Association A l'Ouest Images France Dronotique Prance Prance ASSOciation A l'Ouest Images France Dronotique Netherlands Association A l'Ouest Images France Dronotique Prance Prance Prance Prance Prance Prance Prance EBS Construction Ireland Italiantique Expertises Drones Aftenior Prance EBS Construction Ireland Litality Prance Prance EBS Construction Ireland Prance Prance EBS Construction Ireland Prance Pranc	•			
AMU Technology ANWB Medical Air Assistance ANWB Medical Air Assistance ANWB Medical Air Assistance ANZ-LFPM ACZ-LFPM Applied IPR UK UK Association Air Ouest Images ATE Akademie / Drone Safety Atechsys Atechsys Atechsys Atechsys Atechsys Atechsys Atenosys Atenosys Atenosys Attenosys Attanor Altantique Expertises Drones Altanor Altantique Expertises Drones Altanor Authonormous Flight Technology Authonormous Flight Technology AvCA Logistics AVR Ingénierie AvR Ingénierie AvItrain Autor Drone Aurtain Autor Drone AvItrain AvItrain Autor Drone AvItrain AvItrain AvItrain Belgium BowalRia Be Drone & Engineering Belgium BowalRia Be Drone & Engineering Belgium BowalRia Be Drone & Engineering Belgium BowalRis Nederland Netherlands Belgium Brobac-Cartec Avitrain Avitrain Avitrain Belgium Brone Belgium Brobac-Cartec Avitrain Avitrain Belgium Brone Belgium Brobac-Cartec Avitrain Belgium Brobac-Cartec Avitrain Avitrain Avitrain Avitrain Belgium Brone Belgium Brobac-Cartec Avitrain Belgium Brobac-Cartec Avitrain Belgium Brobac-Cartec Avitrain Belgium Brone Belgium Brone Belgium Brone Belgium Brone Belgium Brone Belgium France France France France France France France France France Frovial France F			l .	
ANWB Medical Āir Assistance AOZ-LFPM Applied IPR UK Dronotique Dronotique Dronotique Dronotique Netherlands Association Āir Ouest Images France Association Āir Ouest Images France ATE Akademie / Drone Safety Germany Atechsys France Attantique Expertises Drones Atlantique Expertises Drones France E-BC Construction Ireland Iteland E-Drone-Tech E-BS Construction Ireland E-Drone-Tech E-BS Construction E-Byle Company Ireland E-Byle Company Ireland E-Byle Company Ireland E-Drone-Tech E-Byle Company Ireland E-Drone-Tech E-Byle Company Ireland E-Byle Company Irelan				
AOZ-LFPM Applied IPR Applied I	<u> </u>		1	
Applied IPR Association À l'Ouest Images Association À l'Ouest Images ATE Akademie / Drone Safety Atte Attantor France Attantique Expertises Drones France Attantique Expertises Drones Attantique Expertises Drones France Attantique Expertises Drones France Attantique Expertises Drones France Auf Kingler France Auf Kingler France Avraur Drone Auf Kingler France Avraur Drones Avrain Ireland Ireland ESSP-SAS Spain ESTACA Euro USC-Benelux EsSP-SAS Spain France BAM Galère Belgium FADA-CATEC France Estra Drone & Engineering Belgium FADA-CATEC France France Boxalis Nederland Souygues E&S EnerTrans Switzerland Bouygues E&S EnerTrans Bureau de géomètres-Experts Morimont Briland Bureau de géomètres-Experts Morimont Briland Bureau de géomètres-Experts Morimont Briland Bureau de géomètres-Experts Morimont Belgium Faculty of Aeronautics France Fellner Organisation Foland Feurowal Feurow				
Association À l'Ouest Images ATE Akademie / Drone Safety Germany Atechsys Atechsys Atechsys Atenanor Attantique Expertises Drones France Autonomous Flight Technology Avolution Autonomous Flight Technology AVCA Logistics AVR Ingénierie France AVR Ingénierie France France Eska Drones France EstACA France France France France France France-Adad France France France-Adad France Fr				
ATE Akademie / Drone Safety Atechsys Atechsys France Atlandro France Atlandro Atlandroue Expertises Drones Belgium Autonomous Flight Technology Avc A Logistics AVR Ingénierie BAM Galère Belgium Belgium Belgium Belgium Belgium Belgium Belgium Belgium Boinic Eye (The) UK FADA-CATEC Spain Boinic Eye (The) UK FADA-CATEC - Atlas Test Range Spain FaDA-CATEC - Atlas Test Range Spain Feuerwehr Fellner Organisation Poland Souygues E&S EnerTrans Belgium BUdrone BVL de Winter Calepsum Aeronautics France France BVL de Winter Capture4cad Capture4cad Capture4cad France CARAH Capture4cad France CARAH Capture4cad Capture		_	Dunarea de Jos University of Galati	
Atchanor Athanor Aug Kiel Atmoview Drone - AniWalls Production Aug Kiel Autonomous Flight Technology AvCA Logistics AVCA Logistics AVCA Logistics AVR Ingénierie AVTain AVR Ingénierie Avtrain Aurin Bushafer Bus		Germany		Netherlands
Athanor Atlantique Expertises Drones Atlantique Expertises Drones Atmoview Drone - AniWalls Production AuG Kiel Autonomous Flight Technology Autonomous Flight Technology Avalingénierie Avrain Avrain Avrain Augur Drones Avrain Augur Drones Belgium Engie Belgium Engie Belgium Essa Drones Brance Eska Drones Eska Drones Esta Drones		•		UK
Atmoview Drone - AniWalls Production Auß Kiel Autonomous Flight Technology Autonomous Flight Technology AVCA Logistics AVR Ingénierie AVRIngénierie France Eska Drones France Eska Drones France Eska Drones France Eska Drones France ESSP-SAS Spain Azur Drones France BAM Galère Belgium BowAlRia Be Drone & Engineering Belgium Bionic Eye (The) UK FADA-CATEC France Belgium Boskalis Nederland Bureau de géomètres-Experts Morimont BVI dro Winter BVI de Winter Calepsum Aeronautics Calepsum Aeronautics France France France France France France Belgium Fo Services Aériens France Filned Firne Popart Malecki Figher Department Trento Italy Casper Smit Fotografie Centre de formation Olivier Careau Essa Drones France Filned France Filned France Filned France Filned France Filned France Filned Filned Filned Firned Filned France Filned Filned Filned France France France France Filned Filned France France France Filned France France France France France France Filned France France France France France France Filned France		France	EBS Construction	Ireland
AuG Kiel Germany Autonomous Flight Technology AVCA Logistics Spain AVR Ingénierie AVR Ingénierie AVR Ingénierie France France France France France France France Eska Drones France Eska Drones France Eska Drones France ESSP-SAS Spain Azur Drones BAM Galère Belgium Belgium BavAlRia BE Drone & Engineering Bionic Eye (The) UK FADA-CATEC Boskalis Nederland Bouygues E&S EnerTrans Bureau de géomètres-Experts Morimont BVdrone BVL de Winter Calepsum Aeronautics France	Atlantique Expertises Drones	France	ecdrone	Italy
Autonomous Flight Technology AVCA Logistics Spain AVR Ingénierie France Erance Erance Eska Drones France ESSP-SAS Spain Azur Drones BAM Galère BAM Galère BAM Galère BEgium BEDrone & Engineering BEDgium Faculty of Aeronautics Spain Faculty of Aeronautics France Faculty of Aeronautics Spain Faculty of Aeronautics Spain Faculty of Aeronautics France Abalts active of France Faculty of Aeronautics France Faculty of Aeronautics Slovakia Feller or Outsian Faculty of Aeronautics France Poland Feller Organisation Feller Or	Atmoview Drone - AniWalls Production	Belgium	E-Drone-Tech	France
AVCA Logistics AVR Ingénierie AVR Ingénierie AVR Ingénierie AVR Ingénierie AVR Ingénierie France France ESka Drones France ESSP-SAS Spain Azur Drones France BAM Galère Belgium Belgium Belgium BE Drone & Engineering Belgium Belgium BoxAlRia BE Drone & Engineering Belgium Belgium Box Alrei Box		Germany		Ireland
AVR Ingénierie France Ireland Ireland Ireland Ireland Ireland ESSP-SAS Spain Azur Drones France ESTACA France ESTACA France BAM Galère Belgium EuroUSC-Benelux Belgium EuroUSC-Benelux Belgium BuvAlRia Germany Faculty of Aeronautics Slovakia BE Drone & Engineering Belgium FADA-CATEC Spain Bionic Eye (The) UK FADA-CATEC Atlas Test Range Spain Boskalis Nederland Netherlands Fellner Organisation Poland Bouygues E&S EnerTrans Switzerland Ferrovial Spain Bureau de géomètres-Experts Morimont Belgium Feuerwehr Germany BVdrone Finland FG Services Aériens France BVL de Winter Netherlands FHU eMPi Piotr Malecki Poland France Flying Manta France Flying Manta France Flying Manta France CARAH Belgium FlyNex Germany FlyNex Germany Flower Grone Services France Forschungsanstalt Baden-Wuerttemberg Fotokite Switzerland France Flotokite Switzerland France Civil Aviation Authority Poland France Survol France Germany Germany Geo Infra Netherlands Copter Squad UAS UG Germany Geo Infra Netherlands Copterphot Switzerland Germany Geolors Germany Ge		Romania		
Avtrain Azur Drones France BAM Galère BAM Galère Bayling BE Drone & Engineering Belgium Boskalis Nederland Bouygues E&S EnerTrans Bureau de géomètres-Experts Morimont BVI de Winter Calepsum Aeronautics Capture4cad CARAH Capture4cad CARAH Belgium Casper Smit Fotografie Centre Drones Services Centre Drones Services City of Jyväskylä Cityl Gylyäskylä Colferon - Self Employed Colfbrex Condor IMS Copter Squad UAS UG Copter Squad UAS UG Cermany Capture4cad Copter Squad UAS UG Copter Squad UAS UG Cermany Capture4cad Copter Squad UAS UG Cermany Centre Condor Stark Cempany Centre Squad UAS UG Cepter Squad UAS UG Cermany Centre Drones Squad Consulting Cepter Squad UAS UG Cepter Squad UAS UG Cermany Centre Consulting Cepter Germany Capture4cad Copter Squad UAS UG Cepter Squad UAS UG Cepter Squad UAS UG Cermany Centre Consulting Cepter Germany Cepter Georeau Cepter Squad UAS UG Cepter Squad UAS UG Cepter Squad UAS UG Cermany Centre Drones Searices Cepter Squad UAS UG Cepter Squad UAS		•		
Azur Drones BAM Galère BAM Galère Belgium bavAlRia BE Drone & Engineering Bionic Eye (The) Boskalis Nederland Bouygues E&S EnerTrans Bureau de géomètres-Experts Morimont BVI ne BVL de Winter Calepsum Aeronautics Belgium Faculty of Aeronautics Slovakia FADA-CATEC Spain FADA-CATEC - Atlas Test Range Fellner Organisation Fellner Organisation Feuerwehr Ferance BVL de Winter Calepsum Aeronautics France France France France France France Firefighter Department Trento Italy Casper Smit Fotografie Centre de formation Olivier Careau Espace Modélisme Argeles Sur Mer Centre Drones Services France City of Jyväskylä Finland Finland France Cofferon - Self Employed Colibrex Condor IMS Copter Squad UAS UG Germany Copter Squad UAS UG Germany Centre Quantific Careau France Cermany Georemany France Georesearch Forschungsgesellschaft Georany Georench Georen				
BAM Galère bavAlRia BE Drone & Engineering Belgium Bionic Eye (The) Boskalis Nederland Bouygues E&S EnerTrans Bureau de géomètres-Experts Morimont BVdrone BVL de Winter Capture4cad Calepsum Aeronautics Capture4cad Casper Smit Fotografie Centre de formation Olivier Careau Espace Modélisme Argeles Sur Mer Centre Drones Services City of Jyväskylä Civil Aviation Authority Colibrex Condorn Self Employed Colibrex Copter Squad UAS UG Copterphot Day Starck Day Carenany Faculty of Aeronautics Faculty of A				•
bavAlRiaGermany BelgiumFaculty of AeronauticsSlovakiaBE Drone & EngineeringBelgiumFADA-CATECSpainBionic Eye (The)UKFADA-CATEC - Atlas Test RangeSpainBoskalis NederlandNetherlandsFellner OrganisationPolandBouygues E&S EnerTransSwitzerlandFerrovialSpainBureau de géomètres-Experts MorimontBelgiumFeuerwehrGermanyBVdroneFinlandFG Services AériensFranceBVL de WinterNetherlandsFHU eMPi Piotr MaleckiPolandCalepsum AeronauticsFranceFirefighter Department TrentoItalyCapture4cadFranceFlyNexGermanyCapture4cadFranceFlyNexGermanyCasper Smit FotografieNetherlandsFlyover di Vania Di FrancescoItalyCentre de formation Olivier Careau - Espace Modélisme Argeles Sur MerFranceForschungsanstalt Baden-WuerttembergGermanyCentre Drones ServicesFranceFotostudio SteblerSwitzerlandCity of JyväskyläFinlandFotostudio SteblerSwitzerlandCivil Aviation AuthorityPolandFrance SurvolFranceCofferon - Self EmployedIrelandFraunhofer IFAMGermanyCondor IMSGermanyGeormanyFeuiwillige Feuerwehr HechingenGermanyCopter Squad UAS UGGermanyGeol InfraNetherlandsCopterphotSwitzerlandGeodron SolutionsSpainD3E ElectroniqueFranceGe				
BE Drone & Engineering Bionic Eye (The) UK FADA-CATEC - Atlas Test Range Spain Boskalis Nederland Netherlands Bouygues E&S EnerTrans Switzerland Burgau de géomètres-Experts Morimont BVdrone BVL de Winter Calepsum Aeronautics Capture4cad CARAH Belgium France CARAH Belgium France Espace Modélisme Argeles Sur Mer Centre Drones Services City of Jyväskylä Civil Aviation Authority Cofferon - Self Employed Civil Aviation Condor IMS Copter Squad UAS UG Copter Squad UAS UG Cermany Da Engineering & Consulting Da Engineering & Consulting Da Electronique Da Engineering & Consulting Da Electronique Da Germany Geormany Geormany Georenany Georenany FADA-CATEC FADA-CATEC FADA-CATEC FADA-CATEC FADA-CATEC FADA-CATEC FADA-CATEC FADA-CATEC FADA-CATEC - Atlas Test Range Spain FADA-CATEC - Atlas Test Range Spain Fellenc Organisation Poland Fellenc Organisation Fellench Organisation Fellench Feuvewhr Feuve Germany Feuvering Manta France Survol France Forschungsanstalt Baden-Wuerttemberg France Fotokite Switzerland Fotostudio Stebler France Survol Franc		-		
Bionic Eye (The) Boskalis Nederland Bouygues E&S EnerTrans Bureau de géomètres-Experts Morimont BVdrone BVL de Winter Calepsum Aeronautics Carbure4cad CARAH Casper Smit Fotografie Centre de formation Olivier Careau Espace Modélisme Argeles Sur Mer Civil Aviation Authority Cofferon - Self Employed Colibrex Control MS Copter Squad UAS UG Copter Squad UAS UG Copter Squad UAS UG Copter Gormany Coermany Coel Fireland France France Forschungsanstalt Baden-Wuerttemberg France Fotostudio Stebler France Coermany Coel Italy Coermany Coel France Coermany Coel France Coermany Coel Italy Coermany Coel France Coermany Coel France Coermany Coel Italy Coel France Coermany Coel Italy Coel France Coel France Coel Italy Coel France Coel France Coel Italy Coel France Coel France Coel Coel France Coel Italy Coel France Coel France Coel Italy Coel France Coel France Coel Coel Forschungsgesellschaft Coel France Coel Coel Forschungsgesellschaft Coel France Coel Coel Coel Coel Coel Coel Coel Coel				
Boskalis Nederland Bouygues E&S EnerTrans Bureau de géomètres-Experts Morimont BVdrone BVL de Winter Calepsum Aeronautics Capture4cad CARAH Casper Smit Fotografie Centre de formation Olivier Careau Espace Modélisme Argeles Sur Mer City of Jyväskylä Civil Aviation Authority Cofferon - Self Employed Colibrex Condor IMS Copter Squad UAS UG Copterphot Copter Day Copter Day Copter Squad UAS UG Copterphot Copter Day Copter Day Copter Day Copter Squad UAS UG Copterphot Copter Day Copter Day Copter Day Copter Day Copter Day Copter Squad UAS UG Copter Day Copter Copter Copter Day Copter Copter Copter Day Copter Copter Copter Copter Copter Day Copter				
Bouygues E&S EnerTrans Bureau de géomètres-Experts Morimont BVdrone BVL de Winter Calepsum Aeronautics Calepsum Aeronautics Capture4cad CARAH Casper Smit Fotografie Centre de formation Olivier Careau Espace Modélisme Argeles Sur Mer Centre Drones Services City of Jyväskylä Civil Aviation Authority Cofferon - Self Employed Colibrex Condor IMS Copter Squad UAS UG Cermany Cermany Centre Days Ageics Cermany Contre Drones Services City of Squad UAS UG Copter Squad UAS				
Bureau de géomètres-Experts Morimont BVdrone BVL de Winter Calepsum Aeronautics Capture4cad CARAH Casper Smit Fotografie Centre de formation Olivier Careau Espace Modélisme Argeles Sur Mer Centre Drones Services City of Jyväskylä Civil Aviation Authority Cofferon - Self Employed Colibrex Condor IMS Copter Squad UAS UG Copter Squad UAS UG Copter Department Trento Italy Feuerwehr Fed Services Aériens FHU eMPi Piotr Małecki Firefighter Department Trento Italy Firefighter Department Trento Italy Firefighter Department Trento Italy Firefighter Department Trento Italy Fireinging Manta Firefighter Department Trento Italy Forschungsanstalt Baden-Wuerttemberg Forschungsanstalt Baden-Wuerttemberg Forschungsanstalt Baden-Wuerttemberg Forschungsanstalt Baden-Wuerttemberg France Forschungsanstalt Baden-Wuerttemberg Forschungsanstalt Baden-Wuerttemberg Forschungsanstalt Baden-Wuerttemberg Forschungsanstalt Baden-Wuerttemberg Forschungsanstalt Baden-Wuerttemberg Fermany Fotokite France Survol France Surv			1	
BVdrone Finland FG Services Aériens France BVL de Winter Netherlands Calepsum Aeronautics France Filying Manta France CARAH Belgium FlyNex Germany Casper Smit Fotografie Netherlands Centre de formation Olivier Careau - Espace Modélisme Argeles Sur Mer France City of Jyväskylä Finland Fotostudio Stebler Cofferon - Self Employed Ireland France Survol France Cofferon - Self Employed Germany Colibrex Germany Condor IMS Germany Copter Squad UAS UG Germany Copter Squad UAS UG Germany DB Engineering & Consulting BVL de Winter Netherlands FHU eMPi Piotr Małecki Poland Firefighter Department Trento Italy Foland Firefighter Department Trento Italy France France FlyNex Germany Flyover di Vania Di Francesco Italy Forstliche Versuchs- & Forschungsanstalt Baden-Wuerttemberg Germany Fotokite Switzerland Fotostudio Stebler France Survol France Survol France Survol France Freiwillige Feuerwehr Hechingen Germany Geoforn Solutions Spain Geoforn Solutions Spain D3E Electronique France Georesearch Forschungsgesellschaft Austria Dany Starck Belgium GEOsat Germany Belgium	, ,			•
BVL de Winter Calepsum Aeronautics Calepsum Aeronautics Capture4cad CARAH Casper Smit Fotografie Centre de formation Olivier Careau - Espace Modélisme Argeles Sur Mer City of Jyväskylä City of Jyväskylä Cofferon - Self Employed Collibrex Condor IMS Condor IMS Copter Squad UAS UG Capture4cad France Survol France Survol France Survol France France France France France Survol France France France Survol France France France France France Survol France Survol France France France France France France France France France Survol Fr				,
Calepsum Aeronautics Capture4cad France CARAH Belgium Casper Smit Fotografie Centre de formation Olivier Careau Espace Modélisme Argeles Sur Mer Centre Drones Services France Civil Aviation Authority Cofferon - Self Employed Colibrex Condor IMS Copter Squad UAS UG Copter Squad UAS UG Copter phot Copter phot Copter Squark Dany Starck Dany Starck Despired Agenany Cermany France France France Firefighter Department Trento Italy France FlyNex FlyNex Germany Flyover di Vania Di Francesco Italy Forstliche Versuchs- & Forschungsanstalt Baden-Wuerttemberg Germany Fotokite Fotostudio Stebler France Survol France Survol France Survol France Germany Freiwillige Feuerwehr Hechingen Germany Geo Infra Geodron Solutions Spain Geodron Solutions Georesearch Forschungsgesellschaft Austria Germany Deomany Geoffech Belgium GEOsat Germany Belgium				
Capture4cad CARAH Casper Smit Fotografie Centre de formation Olivier Careau Espace Modélisme Argeles Sur Mer Centre Drones Services City of Jyväskylä Civil Aviation Authority Cofferon - Self Employed Colibrex Condor IMS Copter Squad UAS UG Copter Squad UAS UG Copter Squad UAS UG Copter Squad UAS UG Company Cermany Centre Drones Cermany Centre Drones Services France France France France France Fotokite Fotostudio Stebler France Survol France Survol France Survol France France France France France France Forschungsanstalt Baden-Wuerttemberg Fotokite Switzerland France Survol France Survol France France France France France France Forschungsanstalt Baden-Wuerttemberg Germany Fotostudio Stebler France Survol France Survol France France France France France France France France Fotokite France Survol France Survol France Survol France Survol France Germany Freiwillige Feuerwehr Hechingen Germany FuVeX Spain Netherlands Geodron Solutions Spain D3E Electronique France Georesearch Forschungsgesellschaft Austria Dany Starck Belgium GEOsat Germany GeoTech Belgium				
CARAH Casper Smit Fotografie Centre de formation Olivier Careau Espace Modélisme Argeles Sur Mer Centre Drones Services City of Jyväskylä Civil Aviation Authority Cofferon - Self Employed Colibrex Condor IMS Copter Squad UAS UG Copter phot Copter phot Dany Starck DB Engineering & Consulting Centre Drones Centre Drones Services France France France France France Fotokite Fotostudio Stebler Fotostudio Stebler France Survol France Survol France Fraunhofer IFAM Germany Freiwillige Feuerwehr Hechingen Geodron Solutions Spain Geodron Solutions Geormany Belgium	·			•
Casper Smit Fotografie Centre de formation Olivier Careau - Espace Modélisme Argeles Sur Mer Centre Drones Services City of Jyväskylä City of Jyväskylä Civil Aviation Authority Cofferon - Self Employed Colibrex Condor IMS Copter Squad UAS UG Copter phot Das Electronique Dany Starck DB Engineering & Consulting Finand France Fotokite Forschungsanstalt Baden-Wuerttemberg Forschungsanstalt Baden-Wuerttemberg Forschungsanstalt Baden-Wuerttemberg Fotokite Fotostudio Stebler France Switzerland France Survol France Survol France Fraunhofer IFAM Freiwillige Feuerwehr Hechingen Germany Geo Infra Geodron Solutions Georesearch Forschungsgesellschaft Austria Geormany GeoTech Belgium GeoTech Belgium Belgium Belgium				
Centre de formation Olivier Careau - Espace Modélisme Argeles Sur Mer Centre Drones Services France City of Jyväskylä Finland Civil Aviation Authority Cofferon - Self Employed Colibrex Condor IMS Copter Squad UAS UG Copter Squad UAS UG Copterphot D3E Electronique Dany Starck DB Engineering & Consulting France France France France Frostliche Versuchs- & Forschungsanstalt Baden-Wuerttemberg Fotokite Switzerland Fotostudio Stebler France Survol France Survol Fraunhofer IFAM Freiwillige Feuerwehr Hechingen Germany FuVeX Spain Netherlands Geodron Solutions Spain Georesearch Forschungsgesellschaft Austria Georesearch Forschungsgesellschaft Dany Starck Belgium GEOsat Germany Belgium				•
Espace Modélisme Argeles Sur Mer Centre Drones Services France City of Jyväskylä Finland Civil Aviation Authority Cofferon - Self Employed Colibrex Condor IMS Copter Squad UAS UG Copterphot D3E Electronique Dany Starck DB Engineering & Consulting France France France Froschungsanstalt Baden-Wuerttemberg Fotokite Switzerland Fotostudio Stebler France Survol France Survol France Survol Fraunhofer IFAM France Sermany Freiwillige Feuerwehr Hechingen Germany FuVeX Spain Geol Infra Georesearch Forschungsgesellschaft Germany GeoTech Belgium GeoTech Fotokite Switzerland Fotostudio Stebler Switzerland France Survol France Survol France Fraunhofer IFAM Germany Germany Germany Germany Germany Germany GeoTech France Germany GeoTech Forschungsanstalt Baden-Wuerttemberg Germany Switzerland Germany Germany Germany Germany Belgium			1 · · ·	,
Centre Drones Services France City of Jyväskylä Finland Fotostudio Stebler Switzerland Fotostudio Stebler France Survol France Cofferon - Self Employed Colibrex Colibrex Germany Condor IMS Germany Copter Squad UAS UG Germany Copter Squad UAS UG Germany D3E Electronique Dany Starck DB Engineering & Consulting France France Fotokite Switzerland Fotostudio Stebler France Survol France Survol Fraunhofer IFAM France Fraunhofer IFAM Germany Freiwillige Feuerwehr Hechingen France Georesearch Geo Infra Geodron Solutions Spain Georesearch Forschungsgesellschaft Germany GeoTech Belgium GeoTech Belgium GeoTech		France		Germany
City of Jyväskylä Civil Aviation Authority Poland France Survol France Cofferon - Self Employed Colibrex Collibrex Condor IMS Copter Squad UAS UG Copterphot D3E Electronique Dany Starck DB Engineering & Consulting Finland Fotostudio Stebler Fotostudio Stebler France Survol France Survol Fraunhofer IFAM Germany Freiwillige Feuerwehr Hechingen France Geormany FuVeX Spain Geo Infra Geodron Solutions Spain Georesearch Forschungsgesellschaft Germany GeoTech Belgium GeoTech Belgium GeoTech			_	-
Civil Aviation Authority Cofferon - Self Employed Colibrex Colibrex Condor IMS Copter Squad UAS UG Copterphot D3E Electronique Dany Starck DB Engineering & Consulting Poland France Survol Fraunhofer IFAM Germany Freiwillige Feuerwehr Hechingen France Fraunhofer IFAM Germany Freiwillige Feuerwehr Hechingen France Germany FuVeX Spain Oeo Infra Geodron Solutions Spain Georesearch Forschungsgesellschaft Germany GeoTech Belgium GeoTech Belgium GeoTech			Fotostudio Stebler	
Cofferon - Self EmployedIrelandFraunhofer IFAMGermanyColibrexGermanyFreiwillige Feuerwehr HechingenGermanyCondor IMSGermanyFuVeXSpainCopter Squad UAS UGGermanyGeo InfraNetherlandsCopterphotSwitzerlandGeodron SolutionsSpainD3E ElectroniqueFranceGeoresearch ForschungsgesellschaftAustriaDany StarckBelgiumGEOsatGermanyDB Engineering & ConsultingGermanyGeoTechBelgium		Poland	France Survol	France
ColibrexGermanyFreiwillige Feuerwehr HechingenGermanyCondor IMSGermanyFuVeXSpainCopter Squad UAS UGGermanyGeo InfraNetherlandsCopterphotSwitzerlandGeodron SolutionsSpainD3E ElectroniqueFranceGeoresearch ForschungsgesellschaftAustriaDany StarckBelgiumGEOsatGermanyDB Engineering & ConsultingGermanyGeoTechBelgium		Ireland	Fraunhofer IFAM	
Copter Squad UAS UG Copterphot Switzerland D3E Electronique Dany Starck DB Engineering & Consulting Germany Geo Infra Geo Infra Geodron Solutions Georesearch Forschungsgesellschaft GEOsat Germany GeoTech Retherlands Spain Georesearch Forschungsgesellschaft GEOsat Germany GeoTech Belgium	Colibrex	Germany		Germany
CopterphotSwitzerlandGeodron SolutionsSpainD3E ElectroniqueFranceGeoresearch ForschungsgesellschaftAustriaDany StarckBelgiumGEOsatGermanyDB Engineering & ConsultingGermanyGeoTechBelgium	Condor IMS	Germany		•
D3E Electronique France Georesearch Forschungsgesellschaft Austria Dany Starck Belgium GEOsat Germany DB Engineering & Consulting Germany	Copter Squad UAS UG			
Dany Starck Belgium GEOsat Germany DB Engineering & Consulting Germany GeoTech Belgium				•
DB Engineering & Consulting Germany GeoTech Belgium			~ ~	
		-		•
Documerone by DProds France GeoZICHT - Drone Projecten Netherlands		•		
	Dcomdrone by DProds	France	Geozich i - Drone Projecten	netnerlands



Survey Respondents – 2/2



		1	
Germandrones	Germany	Roberto Pavoni	Italy
Goldy Aviations	Belgium	Rohner Bedachungen & Spenglerei	Switzerland
Gran Sasso Science Institute	Italy	Rotterdam Brands and more	Netherlands
GrijsGroen Advies	Netherlands	RPAS Services	Netherlands
HD for YOU	Belgium	Rusca	Italy
Heijdens Karwei Producties	Netherlands	Rutger Lamers Fotoreportages	Netherlands
Heliseo SAGL	Switzerland	SATS	Finland
Henri Coanda Labs	Italy	SBB CFF FFS - Swiss Federal Railways	Switzerland
Hit & Run	Belgium	Scandrone	France
Hivebotics	France	SDIS - Service Départemental	
Holding The Drones	Netherlands	d'Incendie et de Secours 11	France
Hubschrauberzentrum	Germany	SDIS - Service Départemental	
IAV	Germany	d'Incendie et de Secours 58	France
ID2MOVE	Belgium	Seateam Aviation	France
ILT - Human Environment &		Securitas Belgium	Belgium
Transport Inspectorate	Netherlands	Shetland Flyer Aerial Media	UK
Insensiv	Germany	Siemens	Germany
Instadrone Pau	France	SilentWings	Germany
Interconsulting	Italy	Silesian Aviation Cluster	Poland
ISE	Spain	Sky4D	Belgium
KEMEA	Greece	Skycorp	Estonia
Knuckles5	Ukraine	SkyFun	Belgium
Koetter Group	Germany	Skyledrone	Netherlands
Kolordrone Kontor Profi	France	Skyline Spawdron LIAS	Italy UK
Kopter-Profi	Germany	Snowdrop UAS SOTREFI	_
Kragten Lancs Fire Service	Netherlands UK	Space53	Belgium Netherlands
Leica Geosystems	Germany	SpaceS3 SpaceFactory	Spain
Leitek Innovative Solutions	Portugal	Sport Turf Consulting	Italy
Leondron	Spain	Star Engineering	France
Liebenau Gebäude- & Anlagenservice	Germany	Stichting Kenniscentrum Reeën	Netherlands
Live Emotions Studio	Belgium	STRABAG	Germany
Logiroad	France	SupAirVision	France
Luchtbeeld.nl	Netherlands	SVZD - Swiss Federation of Civil Drones	Switzerland
Lukas	France	Tech Drone Audiovisual Services	Spain
LZCreation	Belgium	Technical University of Košice	Slovakia
Martin Detry	Belgium	Techn. Hochschule Ostwestfalen-Lippe	Germany
Martin Keydel - Aerial Karlsruhe	Germany	Télépilote	France
MB-Drones	Netherlands	Tethered Drone Systems	UK
MD Drone	Belgium	Thales Avionics	France
MinuteDrone	France	Thales AVS	France
National Aviation University	Ukraine	Thrust-Intelligent UAV Systems	Lithuania
Neva Aerospace	France	Thyssengas	Germany
NLR – Netherlands Aeropace Centre	Netherlands	Tomedia	Belgium
NOI Techpark	Italy	UAS Consulting	Belgium
Oasis	UK	UAV Navigation	Spain
Oceansport Limited	Ireland	UAV Works Group.	Spain
Office National des Forêts	France	UniversalDrone	France
OO-Drones	Belgium	Universität Rostock	Germany
Origin Stories	Netherlands	Université de Liège	Belgium
Paisajes Gallegos	Spain	Unmanned Systems Bulgaria	Bulgaria
Pascal Themans Productions	Belgium	Vecteur Tech	France
Perlaux Graphics	Belgium	Visiodrone	Belgium
Phoenix Aerial	Italy	VisioFly	France
Pilgrim Technology	France	VisualSky	Switzerland
Pix-D DividALD	Belgium	Webinfomd	Belgium
PixxelAIR	Germany	Yannick Andrea	Switzerland
PJF Drone	Spain	Zangano Zanji Dronos	Spain
Prodrones Poplizacia Obrazu Marcin Kulos	France	Zenit Drones	Spain
Realizacja Obrazu Marcin Kules Rijkswaterstaat	Poland Netherlands	Zetta Drones	France
Rijkswaterstaat Rijkswaterstaat	Netherlands	Zipline	France
RM Drones	Spain		
I VINI DI DI DI DE S	Ομαίι 1		





Survey Respondents - Basic Numbers



UAS OPS Survey Respondents: 247

From 22 Countries - In Alphabetical Order

Austria	2
Belgium	34
Bulgaria	1
Denmark	1
Estonia	1
Finland	3
France	64

Germany	34
Greece	1
Ireland	7
Italy	13
Lithuania	1
Netherlands	30
Poland	5
Portugal	1

Romania	1
Serbia	1
Slovakia	2
Spain	23
Switzerland	10
Ukraine	2
United Kingdom	10

From 22 Countries - In Order of Quantity of Participants/Country

France	64
Belgium	34
Germany	34
Netherlands	30
Spain	23
Italy	13
Switzerland	10

United Kingdom	10
Ireland	7
Poland	5
Finland	3
Austria	2
Slovakia	2
Ukraine	2
Bulgaria	1

Denmark	1
Estonia	1
Greece	1
Lithuania	1
Portugal	1
Romania	1
Serbia	1

Operator Categories – Quantity/Category

188 Commercial Operators

Conduct flights for paying customers...

59 Non Commercial Operators

Carry out flights without external financial compensation from a customer. Non-commercial operations include "Corporate Operations", which should be understood as: "Flights carried out by companies or organisations to meet their own internal requirements".

Operator Categories – Quantity/Category

Corporate Entity Governmental Entity	216 12
Research Organisation (non-commercial)	5
Association, Federation, Union, TechCluster	6
Academia / University	8

SORA - Comprehension & Use - Quantity

Understand the SORA methodology	155
Use SORA	86
Have submitted a SORA to their NAA	47

OPS RISK Survey Respondents: 20





MARKET SECTORS Current Status FLIGHT ENVELOPES



			FL	IGHT EN	IVELOPI	ES		
MARKET SECTORS - CURRENT	vLos	EVLOS	BVLOS	VLOS EVLOS	VLOS BVLOS	EVLOS BVLOS	VLOS EVLOS BVLOS	Total
Aerial Photography, Audio-Visual, Production, Advertising	140	3	3	27	14	1	18	206
2 Agriculture, Fishery, Fish Farming, Forestry	64	2	23	5	10	0	39	143
3 Aircraft System or Sub-system Production	23	0	2	2	6	2	22	57
4 Cinema & TV Industry	57	0	1	8	7	1	8	82
5 Construction & Real Estate	180	19	7	20	11	1	24	262
6 Entertainment, Artistic Expression & Sport	13	0	4	7	0	0	5	29
7 Environmental Protection & Wildlife Conservation	55	4	13	19	14	0	19	124
8 Flight Training / Instruction	40	1	7	4	18	0	38	108
Heritage Site & Historical Monument Management	17	0	1	0	5	1	2	26
10 Humanitarian Aid	10	0	6	1	0	0	7	24
11 Insurance (Accident & Claim Investigation)	2	0	0	7	0	0	0	9
12 Maintenance	125	6	11	29	27	0	33	231
13 Mining & Exploration	19	3	21	1	0	0	32	76
14 Miscellaneous - Air Show	2	0	0	0	0	0	0	2
15 Miscellaneous - Demonstration	6	0	1	1	1	0	4	13
16 Miscellaneous - Ferry/Positioning	0	0	1	0	0	0	0	1
17 News Gathering & Broadcasting	8	0	0	0	0	0	0	8
18 Policy Compliance & Obtaining Legal Proof	0	0	0	0	0	0	0	0
19 Public Services & Safety	48	0	18	8	22	0	36	132
20 Security & Law Enforcement	6	0	33	1	3	0	19	62
21 Remote Operations - Non-Sensing	0	0	2	0	0	0	2	4
22 Remote Operations - Sensing	9	2	7	3	3	2	1	27
23 Research & Science	91	0	25	19	57	0	69	261
24 Transport	0	0	14	4	5	0	0	23
25 Utility Companies (Public & Private)	26	0	5	2	0	5	2	40
Total	941	40	205	168	203	13	380	1950





MARKET SECTORS Current Status FLIGHT ENVELOPES



In Decreasing Order of Importance

				FLIC	GHT EN	IVELOI	PES		
	MARKET SECTORS - CURRENT	vLos	EVLOS	BVLOS	VLOS EVLOS	VLOS BVLOS	EVLOS BVLOS	VLOS EVLOS BVLOS	Total
1	Construction & Real Estate	180	19	7	20	11	1	24	262
2	Research & Science	91	0	25	19	57	0	69	261
3	Maintenance	125	6	11	29	27	0	33	231
4	Aerial Photography, Audio-Visual, Production, Advertising	140	3	3	27	14	1	18	206
5	Agriculture, Fishery, Fish Farming, Forestry	64	2	23	5	10	0	39	143
6	Public Services & Safety	48	0	18	8	22	0	36	132
7	Environmental Protection & Wildlife Conservation	55	4	13	19	14	0	19	124
8	Flight Training / Instruction	40	1	7	4	18	0	38	108
9	Cinema & TV Industry	57	0	1	8	7	1	8	82
10	Mining & Exploration	19	3	21	1	0	0	32	76
11	Security & Law Enforcement	6	0	33	1	3	0	19	62
12	Aircraft System or Sub-system Production	23	0	2	2	6	2	22	57
13	Utility Companies (Public & Private)	26	0	5	2	0	5	2	40
14	Entertainment, Artistic Expression & Sport	13	0	4	7	0	0	5	29
15	Remote Operations - Sensing	9	2	7	3	3	2	1	27
16	Heritage Site & Historical Monument Management	17	0	1	0	5	1	2	26
17	Humanitarian Aid	10	0	6	1	0	0	7	24
18	Transport	0	0	14	4	5	0	0	23
19	Miscellaneous - Demonstration	6	0	1	1	1	0	4	13
	Insurance (Accident & Claim Investigation)	2	0	0	7	0	0	0	9
21	News Gathering & Broadcasting	8	0	0	0	0	0	0	8
22	Remote Operations - Non-Sensing	0	0	2	0	0	0	2	4
23	Miscellaneous - Air Show	2	0	0	0	0	0	0	2
	Miscellaneous - Ferry/Positioning	0	0	1	0	0	0	0	1
25	Policy Compliance & Obtaining Legal Proof	0	0	0	0	0	0	0	0
	Total	941	40	205	168	203	13	380	1950





MARKET SECTORS Current Status FLIGHT ZONES



		FL	IGHT ZON	ES	
	MARKET SECTORS - CURRENT	Densely Populated (Only)	Sparsely Populated (Only)	Densely & Sparsely Populated	Total
1	Aerial Photography, Audio-Visual, Production, Advertising	20	90	136	246
2	Agriculture, Fishery, Fish Farming, Forestry	7	107	9	123
3	Aircraft System or Sub-system Production	10	37	11	58
4	Cinema & TV Industry	9	27	48	84
5	Construction & Real Estate	48	91	116	255
6	Entertainment, Artistic Expression & Sport	1	15	12	28
7	Environmental Protection & Wildlife Conservation	2	81	32	115
8	Flight Training / Instruction	6	23	74	103
9	Heritage Site & Historical Monument Management	0	3	22	25
10	Humanitarian Aid	0	7	19	26
11	Insurance (Accident & Claim Investigation)	6	3	0	9
12	Maintenance	27	98	108	233
13	Mining & Exploration	0	48	25	73
14	Miscellaneous - Air Show	0	2	0	2
15	Miscellaneous - Demonstration	0	7	5	12
16	Miscellaneous - Ferry/Positioning	0	1	0	1
17	News Gathering & Broadcasting	0	3	4	7
18	Policy Compliance & Obtaining Legal Proof	0	0	0	0
19	Public Services & Safety	8	33	82	123
20	Remote Operations - Non-Sensing	11	12	46	69
21	Remote Operations - Sensing	0	2	2	4
22	Research & Science	2	17	7	26
23	Security & Law Enforcement	7	149	97	253
24	Transport	1	6	13	20
25	Utility Companies (Public & Private)	6	10	24	40
	Total	171	872	892	1935





MARKET SECTORS Current Status FLIGHT ZONES



In Decreasing Order of Importance

		FL	IGHT ZON	ES	
	MARKET SECTORS - CURRENT	Densely Populated (Only)	Sparsely Populated (Only)	Densely & Sparsely Populated	Total
1	Construction & Real Estate	48	91	116	255
2	Security & Law Enforcement	7	149	97	253
3	Aerial Photography, Audio-Visual, Production, Advertising	20	90	136	246
4	Maintenance	27	98	108	233
5	Agriculture, Fishery, Fish Farming, Forestry	7	107	9	123
6	Public Services & Safety	8	33	82	123
7	Environmental Protection & Wildlife Conservation	2	81	32	115
8	Flight Training / Instruction	6	23	74	103
9	Cinema & TV Industry	9	27	48	84
10	Mining & Exploration	0	48	25	73
11	Remote Operations - Non-Sensing	11	12	46	69
12	Aircraft System or Sub-system Production	10	37	11	58
13	Utility Companies (Public & Private)	6	10	24	40
14	Entertainment, Artistic Expression & Sport	1	15	12	28
15	Humanitarian Aid	0	7	19	26
16	Research & Science	2	17	7	26
17	Heritage Site & Historical Monument Management	0	3	22	25
18	Transport	1	6	13	20
19	Miscellaneous - Demonstration	0	7	5	12
20	Insurance (Accident & Claim Investigation)	6	3	0	9
21	News Gathering & Broadcasting	0	3	4	7
22	Remote Operations - Sensing	0	2	2	4
23	Miscellaneous - Air Show	0	2	0	2
24	Miscellaneous - Ferry/Positioning	0	1	0	1
25	Policy Compliance & Obtaining Legal Proof	0	0	0	0
	Total	171	872	892	1935





FLIGHT MISSIONS Current Status FLIGHT ENVELOPES



				FLIGH	IT ENVE	LOPES			
	FLIGHT MISSIONS - CURRENT	vLOS	EVLOS	BVLOS	VLOS EVLOS	VLOS BVLOS	EVLOS BVLOS	VLOS EVLOS BVLOS	Total
1	Advertising	13	0	0	4	2	0	2	21
2	Aerobatics, Special Effects & Sport	20	0	0	7	0	0	5	32
3	Aerial Photography & Film/Video Footage	189	6	4	24	17	0	42	282
4	Broadcasting	49	1	1	4	3	0	9	67
5	Deterring	6	0	0	2	0	0	2	10
6	Dispensing	15	0	4	3	3	0	5	30
7	Exploration	4	0	3	0	2	0	5	14
8	Identification	18	0	9	3	5	0	10	45
9	Inspection	128	5	18	23	19	1	37	231
10	Localisation	55	2	12	6	12	2	21	110
11	Manipulation	17	4	2	3	1	1	8	36
12	Mapping	20	0	8	2	5	1	25	61
13	Measuring	59	5	5	9	12	0	16	106
14	Monitoring	74	4	12	20	12	1	17	140
15	Observation	44	2	13	13	13	1	19	105
16	Patrolling	6	0	10	0	2	0	6	24
17	Relief Flight	18	0	42	0	10	0	23	93
18	Search & Rescue	14	0	6	2	8	0	10	40
19	Security	1	1	6	0	3	0	11	22
20	Sensing	13	0	7	4	5	1	7	37
21	Sky Painting	2	0	0	0	0	0	0	2
22	Sky Writing	3	0	0	0	0	0	0	3
23	Special Purpose	4	0	6	4	0	0	1	15
	Spotting	16	2	14	2	10	0	16	60
	Spraying	6	0	0	1	0	0	0	7
26	Surveillance	13	0	7	1	9	1	11	42
	Surveying	68	6	17	14	14	0	27	146
	Testing	38	1	9	9	18	2	30	107
	Tracking	24	0	3	0	9	1	16	53
	Transport - Goods	2	0	11	4	2	0	2	21
	Transport - Persons	1	0	1	0	0	0	1	3
	Validation	19	1	5	4	12	1	13	55
33	Water Bombing	0	0	0	0	0	0	1	1
	Total	959	40	235	168	208	13	398	2021





FLIGHT MISSIONS Current Status FLIGHT ENVELOPES



In Decreasing Order or Importance

				FLIGH	T ENV	ELOPES	;		
	FLIGHT MISSIONS - CURRENT	VLOS	EVLOS	BVLOS	VLOS EVLOS		EVLOS BVLOS	VLOS EVLOS BVLOS	Total
1	Aerial Photography & Film/Video Footage	189	6	4	24	17	0	42	282
2	Inspection	128	5	18	23	19	1	37	231
3	Surveying	68	6	17	14	14	0	27	146
4	Monitoring	74	4	12	20	12	1	17	140
5	Localisation	55	2	12	6	12	2	21	110
6	Testing	38	1	9	9	18	2	30	107
7	Measuring	59	5	5	9	12	0	16	106
8	Observation	44	2	13	13	13	1	19	105
9	Relief Flight	18	0	42	0	10	0	23	93
10	Broadcasting	49	1	1	4	3	0	9	67
11	Mapping	20	0	8	2	5	1	25	61
12	Spotting	16	2	14	2	10	0	16	60
13	Validation	19	1	5	4	12	1	13	55
14	Tracking	24	0	3	0	9	1	16	53
15	Identification	18	0	9	3	5	0	10	45
16	Surveillance	13	0	7	1	9	1	11	42
17	Search & Rescue	14	0	6	2	8	0	10	40
18	Sensing	13	0	7	4	5	1	7	37
19	Manipulation	17	4	2	3	1	1	8	36
20	Aerobatics, Special Effects & Sport	20	0	0	7	0	0	5	32
21	Dispensing	15	0	4	3	3	0	5	30
22	Patrolling	6	0	10	0	2	0	6	24
23	Security	1	1	6	0	3	0	11	22
24	Advertising	13	0	0	4	2	0	2	21
25	Transport - Goods	2	0	11	4	2	0	2	21
26	Special Purpose	4	0	6	4	0	0	1	15
27	Exploration	4	0	3	0	2	0	5	14
28	Deterring	6	0	0	2	0	0	2	10
29	Spraying	6	0	0	1	0	0	0	7
30	Sky Writing	3	0	0	0	0	0	0	3
31	Transport - Persons	1	0	1	0	0	0	1	3
32	Sky Painting	2	0	0	0	0	0	0	2
33	Water Bombing	0	0	0	0	0	0	1	1
	Total	959	40	235	168	208	13	398	2021





FLIGHT MISSIONS Current Status FLIGHT ZONES



		FL	IGHT ZON	ES	
·	FLIGHT MISSION - CURRENT	Densely Populated	Sparsely Populated	Densely & Sparsely Populated	Total
1	Advertising	3	14	8	25
2	Aerobatics, Special Effects & Sport	1	18	15	34
3	Aerial Photography & Film/Video Footage	32	95	164	291
4	Broadcasting	5	21	54	80
5	Deterring	0	6	5	11
6	Dispensing	1	20	6	27
7	Exploration	0	11	4	15
8	Identification	10	23	29	62
9	Inspection	22	87	102	211
10	Localisation	7	60	41	108
11	Manipulation	1	20	8	29
12	Mapping	1	33	20	54
13	Measuring	12	43	47	102
14	Monitoring	14	55	58	127
15	Observation	13	43	60	116
16	Patrolling	2	17	7	26
17	Relief Flight	0	7	12	19
18	Search & Rescue	5	18	21	44
19	Security	2	9	17	28
20	Sensing	1	14	19	34
21	Sky Painting	0	3	0	3
22	Sky Writing	0	4	0	4
23	Special Purpose	0	13	4	17
24	Spotting	3	28	22	53
25	Spraying	0	6	1	7
26	Surveillance	4	22	16	42
27	Surveying	13	61	62	136
28	Testing	5	60	34	99
29	Tracking	5	14	9	28
30	Transport - Goods	1	5	16	22
31	Transport - Persons	0	2	3	5
32	Validation	8	40	27	75
33	Water Bombing	0	0	1	1
	Total	171	872	892	1935



FLIGHT MISSIONS Current Status FLIGHT ZONES



In Decreasing Order of Importance

		FL	IGHT ZON	ES	
	FLIGHT MISSION - CURRENT	Densely Populated	Sparsely Populated	Densely & Sparsely Populated	Total
1	Aerial Photography & Film/Video Footage	32	95	164	291
2	Inspection	22	87	102	211
3	Surveying	13	61	62	136
4	Monitoring	14	55	58	127
5	Observation	13	43	60	116
6	Localisation	7	60	41	108
7	Measuring	12	43	47	102
8	Testing	5	60	34	99
9	Broadcasting	5	21	54	80
10	Validation	8	40	27	75
11	Identification	10	23	29	62
12	Mapping	1	33	20	54
13	Spotting	3	28	22	53
14	Search & Rescue	5	18	21	44
15	Surveillance	4	22	16	42
16	Aerobatics, Special Effects & Sport	1	18	15	34
17	Sensing	1	14	19	34
18	Manipulation	1	20	8	29
19	Security	2	9	17	28
20	Tracking	5	14	9	28
21	Dispensing	1	20	6	27
22	Patrolling	2	17	7	26
23	Advertising	3	14	8	25
24	Transport - Goods	1	5	16	22
25	Relief Flight	0	7	12	19
26	Special Purpose	0	13	4	17
27	Exploration	0	11	4	15
28	Deterring	0	6	5	11
29	Spraying	0	6	1	7
30	Transport - Persons	0	2	3	5
31	Sky Writing	0	4	0	4
32	Sky Painting	0	3	0	3
33	Water Bombing	0	0	1	1
	Total	171	872	892	1935





MARKET SECTORS Near-Future (1-2 years) FLIGHT ENVELOPES



			FLIG	HT ENV	ELOPES			
MARKET SECTORS - FUTURE	vLos	EVLOS	BVLOS	VLOS EVLOS	VLOS BVLOS	EVLOS BVLOS	VLOS EVLOS BVLOS	Total
Aerial Photography, Audio-Visual, Production, Advertising	70	4	2	41	8	0	21	146
2 Agriculture, Fishery, Fish Farming, Forestry	44	1	14	14	22	0	73	168
3 Aircraft System or Sub-system Production	17	0	1	1	3	1	13	36
4 Cinema & TV Industry	18	0	0	5	3	0	5	31
5 Construction & Real Estate	63	2	8	23	39	0	25	160
6 Entertainment, Artistic Expression & Sport	3	0	1	2	6	0	8	20
7 Environmental Protection & Wildlife Conservation	22	0	15	14	20	3	23	97
8 Flight Training / Instruction	14	16	19	24	26	0	75	174
9 Heritage Site & Historical Monument Management	30	1	0	0	5	0	24	60
10 Humanitarian Aid	18	0	14	0	7	0	4	43
11 Insurance (Accident & Claim Investigation)	14	0	0	9	4	0	7	34
12 Maintenance	54	0	22	22	33	1	67	199
13 Mining & Exploration	9	0	12	0	4	0	20	45
14 Miscellaneous - Air Show	0	0	0	2	0	0	0	2
15 Miscellaneous - Demonstration	2	0	2	0	3	1	1	9
16 Miscellaneous - Ferry/Positioning	0	0	0	0	0	0	0	0
17 News Gathering & Broadcasting	2	0	0	0	2	0	2	6
18 Policy Compliance & Obtaining Legal Proof	5	0	0	2	0	0	6	13
19 Public Services & Safety	25	2	16	1	8	3	29	84
20 Security & Law Enforcement	18	3	41	0	3	0	19	84
21 Remote Operations - Non-Sensing	0	0	0	2	7	0	0	9
22 Remote Operations - Sensing	4	0	5	3	8	0	6	26
23 Research & Science	44	3	14	12	48	0	116	237
24 Transport	0	0	24	0	5	1	14	44
25 Utility Companies (Public & Private)	4	0	6	1	12	0	20	43
Total	480	32	216	178	276	10	578	1770





MARKET SECTORS Near-Future (1-2 years) FLIGHT ENVELOPES



In Decreasing Order of Importance

	FLIGHT ENVELOPES								
MARKET SECTORS - FUTURE	vLos	EVLOS		VLOS EVLOS	VLOS BVLOS	EVLOS BVLOS	VLOS EVLOS BVLOS	Total	
1 Research & Science	44	3	14	12	48	0	116	237	
2 Maintenance	54	0	22	22	33	1	67	199	
3 Flight Training / Instruction	14	16	19	24	26	0	75	174	
4 Agriculture, Fishery, Fish Farming, Forestry	44	1	14	14	22	0	73	168	
5 Construction & Real Estate	63	2	8	23	39	0	25	160	
6 Aerial Photography, Audio-Visual, Production, Advertising	70	4	2	41	8	0	21	146	
7 Environmental Protection & Wildlife Conservation	22	0	15	14	20	3	23	97	
8 Public Services & Safety	25	2	16	1	8	3	29	84	
9 Security & Law Enforcement	18	3	41	0	3	0	19	84	
10 Heritage Site & Historical Monument Management	30	1	0	0	5	0	24	60	
11 Mining & Exploration	9	0	12	0	4	0	20	45	
12 Transport	0	0	24	0	5	1	14	44	
13 Humanitarian Aid	18	0	14	0	7	0	4	43	
14 Utility Companies (Public & Private)	4	0	6	1	12	0	20	43	
15 Aircraft System or Sub-system Production	17	0	1	1	3	1	13	36	
16 Insurance (Accident & Claim Investigation)	14	0	0	9	4	0	7	34	
17 Cinema & TV Industry	18	0	0	5	3	0	5	31	
18 Remote Operations - Sensing	4	0	5	3	8	0	6	26	
19 Entertainment, Artistic Expression & Sport	3	0	1	2	6	0	8	20	
20 Policy Compliance & Obtaining Legal Proof	5	0	0	2	0	0	6	13	
21 Miscellaneous - Demonstration	2	0	2	0	3	1	1	9	
22 Remote Operations - Non-Sensing	0	0	0	2	7	0	0	9	
23 News Gathering & Broadcasting	2	0	0	0	2	0	2	6	
24 Miscellaneous - Air Show	0	0	0	2	0	0	0	2	
25 Miscellaneous - Ferry/Positioning	0	0	0	0	0	0	0	0	
Total	480	32	216	178	276	10	578	1770	





MARKET SECTORS Near-Future (1-2 years) FLIGHT ZONES



		FL			
	MARKET SECTORS - FUTURE	Densely Populated (Only)	Sparsely Populated (Only)	Sparsely & Densely Populated	Total
1	Aerial Photography, Audio-Visual, Production, Advertising	39	11	115	165
2	Agriculture, Fishery, Fish Farming, Forestry	9	124	28	161
3	Aircraft System or Sub-system Production	2	19	19	40
4	Cinema & TV Industry	7	5	20	32
5	Construction & Real Estate	21	44	83	148
6	Entertainment, Artistic Expression & Sport	2	4	14	20
7	Environmental Protection & Wildlife Conservation	10	38	56	104
8	Flight Training / Instruction	15	56	106	177
9	Heritage Site & Historical Monument Management	6	9	49	64
10	Humanitarian Aid	0	20	21	41
11	Insurance (Accident & Claim Investigation)	0	0	34	34
12	Maintenance	9	51	130	190
13	Mining & Exploration	6	29	8	43
14	Miscellaneous - Air Show	0	0	2	2
15	Miscellaneous - Demonstration	1	2	5	8
16	Miscellaneous - Ferry/Positioning	0	0	0	0
17	News Gathering & Broadcasting	0	0	6	6
18	Policy Compliance & Obtaining Legal Proof	3	0	9	12
19	Public Services & Safety	12	19	59	90
20	Remote Operations - Non-Sensing	8	17	53	78
21	Remote Operations - Sensing	1	3	3	7
22	Research & Science	0	8	14	22
23	Security & Law Enforcement	1	95	128	224
24	Transport	1	6	30	37
25	Utility Companies (Public & Private)	0	16	28	44
	Total	153	576	1020	1749





MARKET SECTORS Near-Future (1-2 years) FLIGHT ZONES



In Decreasing Order of Importance

		FL			
	MARKET SECTORS - FUTURE	Densely Populated (Only)	Sparsely Populated (Only)	Sparsely & Densely Populated	Total
1	Security & Law Enforcement	1	95	128	224
2	Maintenance	9	51	130	190
3	Flight Training / Instruction	15	56	106	177
4	Aerial Photography, Audio-Visual, Production, Advertising	39	11	115	165
5	Agriculture, Fishery, Fish Farming, Forestry	9	124	28	161
6	Construction & Real Estate	21	44	83	148
7	Environmental Protection & Wildlife Conservation	10	38	56	104
8	Public Services & Safety	12	19	59	90
9	Remote Operations - Non-Sensing	8	17	53	78
10	Heritage Site & Historical Monument Management	6	9	49	64
11	Utility Companies (Public & Private)	0	16	28	44
12	Mining & Exploration	6	29	8	43
13	Humanitarian Aid	0	20	21	41
14	Aircraft System or Sub-system Production	2	19	19	40
15	Transport	1	6	30	37
16	Insurance (Accident & Claim Investigation)	0	0	34	34
17	Cinema & TV Industry	7	5	20	32
18	Research & Science	0	8	14	22
19	Entertainment, Artistic Expression & Sport	2	4	14	20
20	Policy Compliance & Obtaining Legal Proof	3	0	9	12
21	Miscellaneous - Demonstration	1	2	5	8
22	Remote Operations - Sensing	1	3	3	7
23	News Gathering & Broadcasting	0	0	6	6
24	Miscellaneous - Air Show	0	0	2	2
25	Miscellaneous - Ferry/Positioning	0	0	0	0
	Total	153	576	1020	1749





FLIGHT MISSIONS Near-Future (1-2 years) FLIGHT ENVELOPES



		FLIGHT ENVELOPE							
F	LIGHT MISSIONS - FUTURE	vLos	EVLOS	BVLOS	VLOS EVLOS	VLOS BVLOS	EVLOS BVLOS	VLOS EVLOS BVLOS	Total
1	Advertising	6	1	0	4	2	0	1	14
2	Aerobatics, Special Effects & Sport	3	0	0	7	1	0	7	18
3	Aerial Photography & Film/Video Footage	105	7	7	38	22	1	44	224
4	Broadcasting	18	1	0	13	2	0	10	44
5	Deterring	6	0	1	3	1	0	4	15
6	Dispensing	16	1	2	3	2	0	8	32
7	Exploration	2	0	4	0	1	0	5	12
8	Identification	12	2	8	6	9	0	21	58
9	Inspection	53	2	20	23	30	2	61	191
10	Localisation	22	2	14	8	20	0	40	106
11	Manipulation	10	0	6	2	5	0	9	32
12	Mapping	12	0	5	6	12	0	27	62
13	Measuring	27	1	7	9	21	0	35	100
14	Monitoring	35	1	19	14	24	0	41	134
15	Observation	24	3	13	10	16	0	28	94
16	Patrolling	2	1	5	0	1	0	7	16
17	Relief Flight	1	0	14	0	4	0	7	26
18	Search & Rescue	10	5	7	1	9	1	16	49
19	Security	1	1	6	3	5	0	9	25
20	Sensing	5	1	9	0	6	0	12	33
21	Sky Painting	4	0	0	0	1	0	0	5
22	Sky Writing	4	0	0	0	1	0	0	5
23	Special Purpose	5	0	4	2	4	0	10	25
24	Spotting	6	1	7	3	7	0	18	42
25	Spraying	10	0	3	1	1	0	8	23
26	Surveillance	5	0	6	0	4	0	18	33
27	Surveying	36	1	13	10	22	2	45	129
28	Testing	15	0	10	3	21	1	34	84
29	Tracking	8	0	2	0	2	0	12	24
30	Transport - Goods	0	0	10	0	4	2	11	27
31	Transport - Persons	0	0	2	2	0	0	0	4
32	Validation	15	1	10	7	16	1	28	78
33	Water Bombing	2	0	0	0	0	1	2	5
	Total	480	32	214	178	276	11	578	1769





FLIGHT MISSIONS Near-Future (1-2 years) FLIGHT ENVELOPES



In Decreasing Order of Importance

				FLIG	HT ENV	ELOPE			
F	LIGHT MISSIONS - FUTURE	VLOS	EVLOS	BVLOS	VLOS EVLOS		EVLOS BVLOS	VLOS EVLOS BVLOS	Total
1	Aerial Photography & Film/Video Footage	105	7	7	38	22	1	44	224
2	Inspection	53	2	20	23	30	2	61	191
3	Monitoring	35	1	19	14	24	0	41	134
4	Surveying	36	1	13	10	22	2	45	129
5	Localisation	22	2	14	8	20	0	40	106
6	Measuring	27	1	7	9	21	0	35	100
7	Observation	24	3	13	10	16	0	28	94
8	Testing	15	0	10	3	21	1	34	84
9	Validation	15	1	10	7	16	1	28	78
10	Mapping	12	0	5	6	12	0	27	62
11	Identification	12	2	8	6	9	0	21	58
12	Search & Rescue	10	5	7	1	9	1	16	49
13	Broadcasting	18	1	0	13	2	0	10	44
14	Spotting	6	1	7	3	7	0	18	42
15	Sensing	5	1	9	0	6	0	12	33
16	Surveillance	5	0	6	0	4	0	18	33
17	Dispensing	16	1	2	3	2	0	8	32
18	Manipulation	10	0	6	2	5	0	9	32
19	Transport - Goods	0	0	10	0	4	2	11	27
20	Relief Flight	1	0	14	0	4	0	7	26
21	Security	1	1	6	3	5	0	9	25
22	Special Purpose	5	0	4	2	4	0	10	25
23	Tracking	8	0	2	0	2	0	12	24
24	Spraying	10	0	3	1	1	0	8	23
25	Aerobatics, Special Effects & Sport	3	0	0	7	1	0	7	18
26	Patrolling	2	1	5	0	1	0	7	16
27	Deterring	6	0	1	3	1	0	4	15
28	Advertising	6	1	0	4	2	0	1	14
29	Exploration	2	0	4	0	1	0	5	12
30	Sky Painting	4	0	0	0	1	0	0	5
31	Sky Writing	4	0	0	0	1	0	0	5
32	Water Bombing	2	0	0	0	0	1	2	5
33	Transport - Persons	0	0	2	2	0	0	0	4
	Total	480	32	214	178	276	11	578	1769





FLIGHT MISSIONS Near-Future (1-2 years) FLIGHT ZONES



		F	FLIGHT ZONI	ES	
	FLIGHT MISSIONS - FUTURE	Densely Populated (Only)	Sparsely Populated (Only)	Densely & Sparsely Populated	Total
1	Advertising	8	2	9	19
2	Aerobatics, Special Effects & Sport	5	2	16	23
3	Aerial Photography & Film/Video Footage	26	42	148	216
4	Broadcasting	7	5	40	52
5	Deterring	1	14	5	20
6	Dispensing	1	20	7	28
7	Exploration	2	9	1	12
8	Identification	5	18	33	56
9	Inspection	16	61	105	182
10	Localisation	6	41	51	98
11	Manipulation	1	16	15	32
12	Mapping	3	27	30	60
13	Measuring	9	42	47	98
14	Monitoring	12	42	77	131
15	Observation	10	22	67	99
16	Patrolling	1	5	9	15
17	Relief Flight	0	7	16	23
18	Search & Rescue	7	11	33	51
19	Security	1	8	17	26
20	Sensing	0	12	19	31
21	Sky Painting	5	0	0	5
22	Sky Writing	5	0	0	5
23	Special Purpose	0	14	10	24
24	Spotting	1 1	21	19	41
25	Spraying	1	17	9	27
26	Surveillance	1 1	9	24	34
27	Surveying	8	39	74	121
28	Testing	4	25	53	82
29	Tracking	4	13	13	30
30	Transport - Goods	1 1	7	18	26
31	Transport - Persons	0	2	2	4
32	Validation	3	22	50	75
33	Water Bombing	0	3	4	7
	Total	154	578	1021	1753





FLIGHT MISSIONS Near-Future (1-2 years) FLIGHT ZONES



In Decreasing Order of Importance Order

			LIGHT ZONI	ES	
	FLIGHT MISSIONS - FUTURE	Densely Populated (Only)	Sparsely Populated (Only)	Densely & Sparsely Populated	Total
1	Aerial Photography & Film/Video Footage	26	42	148	216
2	Inspection	16	61	105	182
3	Monitoring	12	42	77	131
4	Surveying	8	39	74	121
5	Observation	10	22	67	99
6	Localisation	6	41	51	98
7	Measuring	9	42	47	98
8	Testing	4	25	53	82
9	Validation	3	22	50	75
10	Mapping	3	27	30	60
11	Identification	5	18	33	56
12	Broadcasting	7	5	40	52
13	Search & Rescue	7	11	33	51
14	Spotting	1	21	19	41
15	Surveillance	1	9	24	34
16	Manipulation	1	16	15	32
17	Sensing	0	12	19	31
18	Tracking	4	13	13	30
19	Dispensing	1	20	7	28
20	Spraying	1	17	9	27
21	Security	1	8	17	26
22	Transport - Goods	1	7	18	26
23	Special Purpose	0	14	10	24
24	Aerobatics, Special Effects & Sport	5	2	16	23
25	Relief Flight	0	7	16	23
26	Deterring	1	14	5	20
27	Advertising	8	2	9	19
28	Patrolling	1	5	9	15
29	Exploration	2	9	1	12
30	Water Bombing	0	3	4	7
31	Sky Painting	5	0	0	5
32	Sky Writing	5	0	0	5
33	Transport - Persons	0	2	2	4
	Total	154	578	1021	1753





MARKET SECTORS FLIGHT ENVELOPES



Comparison Current (C) - Near-Future (F)

					FLIGH	IT ENVI	ELOPES				
MARKET SECTORS						VIOS		EVLOS	VLOS	Total	Total
	C = Current - F = Future		VLOS	EVLOS	BVLOS		BVLOS			Current	Future
1	Aerial Photography, Audio-Visual,		140	3	3	27	14	1	18	206	
	Production, Advertising	F	70	4	2	41	8	0	21		146
2	Agriculture, Fishery, Fish Farming,	С	64	2	23	5	10	0	39	143	400
	Forestry Aircraft System or Sub-system	F C	44 23	1 0	14 2	14 2	22 6	0 2	73 22	57	168
3	Aircraft System or Sub-system Production	F	17	0	1 1	1 1	3	1	13] J1	36
		C	57	0	1	8	7	1	8	82	00
4	Cinema & TV Industry	F	18	0	0	5	3	0	5	j	31
5	Construction & Real Estate	С	180	19	7	20	11	1	24	262	
		F	63	2	8	23	39	0	25	00	160
6	Entertainment, Artistic Expression & Sport	C F	13 3	l 0 l 0	4 1	7 2	0 6	0	5 8	29 I	20
	Environmental Protection & Wildlife		55	4	13	19	14	0	19	124	20
7	Conservation	F	22	0	15	14	20	3	23		97
۰	Elight Training / Instruction	С	40	1	7	4	18	0	38	108	
8	Flight Training / Instruction	F	14	16	19	24	26	0	75		174
9	Heritage Site & Historical Monument		17	0	1	0	5	1	2	26	
	Management	F	30	1	0	0	5	0	24	04	60
10	Humanitarian Aid	C F	10 18	0 0	6 14	1 0	0 7	0 0	7 4	24 I	43
	Insurance (Accident & Claim		2	0	0	7	0	0	0	9	70
11	Investigation)	F	14	0	0	9	4	0	7		34
12	Maintenance	С	125	6	11	29	27	0	33	231	
12	Mantenance	F	54	0	22	22	33	1	67		199
13	Mining & Exploration	С	19	3	21	1	0	0	32	76	
	0 1	F C	9	0 0	12 0	0 0	4 0	0	20 0	2	45
14	Miscellaneous - Air Show	F	l 2 l 0	l 0	l 0	2	l 0	0 0	l 0	<u> </u>	2
		С	6	0	1 1	1	1	0	4	13	
15	Miscellaneous - Demonstration	F	2	0	2	0	3	1	1		9
16	Miscellaneous - Ferry/Positioning	С	0	0	1	0	0	0	0	1	
10	Wildelianeous Terry/Tositioning	F	0	0	0	0	0	0	0		0
17	News Gathering & Broadcasting	C F	8	0 0	0 0	0 0	0	0	0	9	6
	Policy Compliance & Obtaining Legal	-	2	0	0	0	2 0	0	2	0	0
18	Proof	F	5	0	0	2	0	0	6		13
10	Public Services & Safety	С	48	0	18	8	22	0	36	132	
19	I UDIIC SELVICES & SAIELY	F	25	2	16	1	8	3	29		84
20	Security & Law Enforcement	С	6	0	33	1	3	0	19	62	
	,	F	18	3	41	0	3	0	19	1	84
21	Remote Operations - Non-Sensing	C F	0	0	0	0 2	0 7	0	2 0	4	9
		С	9	2	7	3	3	2	1	27	J
22	Remote Operations - Sensing	F	4	0	5	3	8	0	6	İ	26
23	Research & Science	С	91	0	25	19	57	0	69	261	
	. Coodion & Colonio	F	44	3	14	12	48	0	116	00	237
24	Transport	С	0 0	0 0	14	4 0	5	0	0 14	23	14
		F C	0 26	0	24 5	0 2	5 0	1 5	14 2	40	44
25	Utility Companies (Public & Private)	F	4	0	6	1	12	0	20		43
	Total - Current	С	941	40	205	168	203	13	380	1950	
	Total - Future	F	480	32	216	178	276	10	578		1770





MARKET SECTORS FLIGHT ZONES



Comparison Current (C) - Near-Future (F)

			F	LIGHT ZON	ES		
	MARKET SECTORS C = Current - F = Future		Densely Populated (Only)	Sparsely Populated (Only)	Densely & Sparsely Populated	Total Current	Total Future
1	Aerial Photography, Audio-Visual, Production,		20	90	136	246	405
	Advertising	F C	39 7	11 107	115 9	123	165
2	Agriculture, Fishery, Fish Farming, Forestry	F	9	124	28	120	161
3	Aircraft System or Sub-system Production	С	10	37	11	58	
3	Aircraft System of Sub-system Froduction	F	2	19	19	0.4	40
4	Cinema & TV Industry	C F	9 7	27 5	48 20	84 	32
_	Operation & Deal Estate	С	48	91	116	255	02
5	Construction & Real Estate	F	21	44	83		148
6	Entertainment, Artistic Expression & Sport	С	1	15	12	28	00
	Environmental Protection & Wildlife	F C	2	4 81	14 32	115	20
7	Conservation	F	10	38	56	110	104
8	Flight Training / Instruction	С	6	23	74	103	
Ŭ	-	F	15	56	106	25	177
9	Heritage Site & Historical Monument Management	C F	0 6	3 9	22 49	25	64
40		С	0	7	19	26	01
10	Humanitarian Aid	F	0	20	21		41
11	Insurance (Accident & Claim Investigation)	С	6	3	0	9	0.4
		F C	0 27	0 98	34 108	233	34
12	Maintenance	F	9	51	130	200	190
13	Mining & Exploration	С	0	48	25	73	
.0	Thining & Exploration	F	6	29	8	2	43
14	Miscellaneous - Air Show	C F	0 0	2 0	0 2		2
15	Miscellaneous - Demonstration	С	0	7	5	12	_
15	Miscellaneous - Demonstration	F	1	2	5		8
16	Miscellaneous - Ferry/Positioning	C F	0 0	1 0	0 0	l 1 I	0
		С	0	3	4	7	0
17	News Gathering & Broadcasting	F	0	0	6		6
18	Policy Compliance & Obtaining Legal Proof	C	0	0	0	0	40
		F C	3 8	0 33	9 82	123	12
19	Public Services & Safety	F	12	19	59	123	90
20	Remote Operations - Non-Sensing	С	11	12	46	69	
20	Nonete Operations (1011-0chaing	F	8	17	53		78
21	Remote Operations - Sensing	C F	0 1	2 3	2 3	4	7
22	Dagarah & Sajanaa	С	2	17	7	26	,
22	Research & Science	F	0	8	14		22
23	Security & Law Enforcement	С	7	149	97	253	224
		F C	1	95 6	128 13	20	<u> </u>
24	Transport	F	1	6	30	j	37
25	Utility Companies (Public & Private)	С	6	10	24	40	
	Total	F C	0 171	16 872	28 892	1935	44
	Total	F		012	032	1939	1749



FLIGHT MISSIONS FLIGHT ENVELOPES



Comparison Current (C) - Near-Future (F)

	FLIGHT ENVELOPES										
	FLIGHT MISSIONS C = Current - F = Future		VLOS	EVLOS		VLOS EVLOS	VLOS BVLOS	EVLOS BVLOS	VLOS EVLOS BVLOS	Total Current	Total Future
1	Advertising	C F	13 6	0	0	4	2 2	0	2	21	14
2	Aerobatics, Special Effects & Sport	С	20	0	0	4 7	0	0	1 5	32	<u> </u>
3	Aerial Photography & Film/Video	F C	3 189	0 6	0 4	7 24	1 17	0	7 42	282	18
	Footage	F	105 49	7 1	7 1	38 4	22 3	1 0	44 9	67	224
4	Broadcasting	F	18	1	0	13 2	2	0	10 2	10	44
5	Deterring	F	6	0	1	3	1	0	4		15
6	Dispensing	C F	15 16	0	4 2	3	3 2	0 0	5 8	30	l 32
7	Exploration	C F	4 2	0	3 4	0	2	0	5 5	14	12
8	Identification	C F	18 12	0 2	9 8	3 6	5 9	0	10 21	45	j i 58
9	Inspection	С	128	5	18	23	19	1	37	231	
10	Localisation	F C	53 55	2 2	20 12	23 6	30 12	2	61 21	110	191
		F	22 17	2 4	14 2	8	20 1	0	40 8	36	106
11	Manipulation	F C	10 20	0	6 8	2	5 5	0 l 1	9 25	61	32
12	Mapping	F	12	0	5	6	12	0	27		62
13	Measuring	C F	59 27	5 1	5 7	9 9	12 21	0	16 35	106	100
14	Monitoring	C F	74 35	4 1	12 19	20 14	12 24	l 1 l 0	17 41	140	 134
15	Observation	C F	44 24	2	13 13	13 10	13 16	1 1 0	19 28	105	j I 94
16	Patrolling	С	6	0	10	0	2	0	6	24	
17	Relief Flight	F C	2 18	1 0	5 42	0	1 10	0	7 23	93	16
	Search & Rescue	F C	1 14	0	14 6	0 2	4 8	0	7 10	40	26
18		F	10 1	5 1	7 6	1 0	9	1 0	16 11	22	49
19	Security	F	1 13	1	6 7	3	5 5	0	9		25
20	Sensing	F	5	1	9	0	6	0	12	37	33
21	Sky Painting	C F	2 4	0	0	0	0 1	0	0	2	5
22	Sky Writing	C F	3 4	0	0 1 0	0	0 1	0 I 0	0 0	3	 5
23	Special Purpose	C	4 5	0	6 4	4	0	0	1 10	15	25
24	Spotting	С	16	2	14	2	10	0	16	60	
	Spraying	F C	6 6	1 0	7 0	3 1	7 0	0	18 0	7	42
		F C	10 13	0	3 7	1	1 9	0 1	8 11	42	23
26	Surveillance	F C	5 68	0	6 17	0 14	4 14	0	18 27	146	33
27	Surveying	F	36	1	13	10	22	2	45		129
28	Testing	C	38 15	0	9	9	18 21	2	30 34	107	84
29	Tracking	C F	24 8	0	3	0	9	1 0	16 12	53	24
30	Transport - Goods	C F	l 2 l 0	0	11 10	4 0	2 4	0 2	2 11	21	 27
31	Transport - Persons	C F	1 0	0	1 2	0 2	0	0	1 0	3	4
32	Validation	С	19	1	5	4	12	1	13	55	İ
	Water Bombing	F C	15 0	1 0	10 0	7 0	16 0	1 0	28 1	1	78
33	Total Current	F C	2 959	0 40	0 235	0 168	0 208	1 13	2 398	2021	5
	Total Future	F	480	32	214	178	276	11	578		1769



FLIGHT MISSIONS FLIGHT ZONES



Comparison Current (C) - Near-Future (F)

	FLIGHT MISSIONS			IGHT ZON	ES Densely &	Total	Total
	C = Current - F = Future		Densesely Populated	Sparsely Populated	Sparsely Populated	Current	Future
1	Advertising	C F	3 8	14 2	8 9	25	l 19
2	Aerobatics, Special Effects & Sport	C F	1 1 5	18 2	15 16	34	23
3	Aerial Photography & Film/Video Footage	C	32 26	95 42	164 148	291	216
4	Broadcasting	C F	5 1 7	21	54	80	İ
5	Deterring	C	0	5	40 5	11	52
6	Dispensing	F C	1 ! 1	14 20	5 6	27	20
7	Exploration	F C	1 0	20 11	7 4	15	28
		F	2 10	9 23	1 29	62	12
8	Identification	F C	5 22	18 87	33 102	211	56
9	Inspection	F	16 7	61 60	105 41	108	182
10	Localisation	F	j 6	41	51		98
11	Manipulation	C	1 1	20 16	8 15	29	32
12	Mapping	C F	1 3	33 27	20 30	54 	l 60
13	Measuring	C F	12 9	43 42	47 47	102	98
14	Monitoring	C F	12 12	43 42	47 77	102	131
15	Observation	C	13	43 22	60 67	116	99
16	Patrolling	C	2	17	7	26	i
17	Relief Flight	F	0	5 7	9	19	15
18	Search & Rescue	F C	0 5	7 18	16 21	44	23
19		F C	7 2	11 9	33 17	28	51
	Security	F	1 1 1	8 14	17 19	34	26
20	Sensing	F	0	12 3	19 0	3	31
21	Sky Painting	F	5	0	0	4	5
22	Sky Writing	C F	0 5	0	0		5
23	Special Purpose	C F	0 0	13 14	4 10	17	24
24	Spotting	C F] 3] 1	28 21	22 19	53 	41
25	Spraying	C F	0 1	6 17	1 9	7	27
26	Surveillance	C F	i 4 i 1	22 9	16 24	42	34
27	Surveying	C F	13	61 39	62 74	136	121
28	Testing	C F	5 5	60	34 53	99	82
29	Tracking	C	5	14	9	28	
30	Transport - Goods	F	4 1	13 5	13 16	22	30
31	Transport - Persons	F C	1 0	7 2	18 3	5	26
		F C	0 8	2 40	2 27	75	4
32	Validation	F C	3 0	22 0	50 1	1	75
33	Water Bombing Total Current	F	0 171	3 872	4 892	1935	7
	Total Future	F	154	578	1021	1000	1753



SORA ACCESS & USE



		Yes	No	Qnty
1	Have you heard of the SORA guidelines?	203	48	Gilly
2	Do you know what the SORA guidelines are?	172	79	
3	Have you got an electronic copy of the SORA guidelines?	113	138	
4	Have you read the SORA guidelines?	132	119	
5	In what language did you read the SORA guidelines?	100	32	
	English	100	02	100
	In your national language			32
	Do you master English well enough to fully comprehend the SORA		_	0_
6	guidelines & apply them?	47	6	
7	How did you obtain the SORA guidelines?			
	JARUS website			5
	EASA website			29
	My national aviation authority (NAA)			19
	My NAA & EASA website			4
	EASA website & JARUS website			3
	EASA website & Another source			3
	Another source			99
	Not applicable			6
_	Has your NAA translated the SORA guidelines into your national	00	455	
8	language?	92	155	
9	Is your NAA translating the SORA guidelines into your national	81	72	
	language?			
10	Do you master the SORA terminology?	122	125	
11	Do you understand the SORA methodology?	157	89	
12	Do you currently use the SORA guidelines for the safety risk assessment of your operations?	87	161	
13	Have you submitted a SORA to your NAA?	58	190	
14	If you do not use SORA, how do you currently carry out the safety			
14	risk assessment?			
	Process approved by my NAA			123
	Use of a National Standard Scenario (STS)			26
	Use of a Predefined Risk Assessment (PDRA)			15
	By other means			57
15	Do you use an independent competent third party to conduct your safety risk assessment?	36	214	
16	Would an online tool guiding you through the establishment of SORA	229	21	
10	be of interest?	223	2 I	
17	Regarding the language of the online SORA tool			
	English is acceptable			72
	National language is preferred			138
18	What type of independent competent party do you use to conduct your safety risk assessment?			
	Qualified Entity			9
	Qualified Entity, Notified Body (e.g. Bureau Veritas, RINA, TUV)			1
	Qualified Entity, NAA approved organisation			1
	Qualified Entity, Consultant (not NAA-approved)			2
	NAA-approved organisation			10
	Consultant (not NAA-approved)			9
	Other			3



OPS RISK - 1/4



The Respondents

(Qualified to contribute in function of responses supplied in the UAS OPS survey)

1	Goldy Aviarions	Belgium
2	DeltaCopter SRL	Belgium
3	UAS Consulting	Belgium
4	Sky Fun	Bulgaria
5	Unmanned Systems Bulgaria	Bulgaria
6	Dronotique	France
7	Kopter-Profi GmbH	Germany
8	Aerodrone (Ireland)	Ireland
9	Skyline	Italy
10	Operator X	Italy
11	Flyover di Vania Di Francesco	Italy
12	ANWB Medical Air Assistance	Netherlands
13	NLR	Netherlands
14	Drone Class	Netherlands
15	CNBOP-PIB	Poland
16	Civil Aviation Authority	Poland
17	Zangano	Spain
18	Nordluft	Sweden
19	Fotokite	Switzerland
20	Tethered Drone Systems Ltd	UK

Types of Contributing Operators

Corporate Entity - Drone Manufacturer &	25%
Operator	25/0
Corporate Entity - Drone Operator	35%
Corporate Entity - Flight School	15%
Corporate Entity - Research	15%
Governmental Entity - Drone Operator	10%

Types of Operations

Corporate	75%
Non-Corporate	25%





OPS RISK - 2/4



		Yes	No
1	Does your organisation have a LUC?	20%	80%
2	Does your organisation plan to apply for a LUC?	75%	25%
3	Your company & its employees are conversant in English?	85%	15%
4	Do you know what is meant by the indicated terms?	85%	15%
5	Are you aware of the requirements in your country applicable to:		
	Security	85%	15%
	Privacy & data protection	100%	
	Environmental protection	95%	5%
	Use of radio frequency spectrum	85%	15%
6	Have you ever drawn up a ConOps?	55%	45%
7	Are you using a national standard scenario?	55%	45%
8	Are you using an EU standard scenario (STS)?	10%	90%
9	Are you using a Predefined Risk Assessment (PDRA)?	25%	75%
10	Have you already conducted a SORA?	55%	45%
11	Are you capable of conducting a SORA for each of your flight missions?	70%	30%
12	Regarding the Ground Risk Class (GRC), do you know the strategies to be followed in view of the following:		
	Strategic mitigations for ground risk	75%	25%
	Effects of ground impact are reduced	75%	25%
	An Emergency Response Plan (ERP) is in place, operated, validated & effective	75%	25%
13	Regarding the Ground Risk Class (GRC) mitigation:		
	Is it clear to you when the applied strategic mitigations are sufficient to lower the initial ARC?	70%	30%
	How do you quantity strategic mitigations?	65%	35%
	Do you know what "Atypical Airspace" is?	70%	30%
	Do you know at what distance from an airport/heliport a flight operation is NOT considered to be taking place in an airport/heliport environment?	100%	
14	Regarding the Air Risk Class (ARC) - 1:		
	Do you know how to calculate the kinetic energy?	70%	30%
	Do you know what to do of the calculated kinetic energy does not match with the characteristic dimensions of your drone in the GRC table?	70%	30%
	Do you know what a "Controlled Ground Area" is?	90%	10%
	Do you know what "Active Participants" are?	90%	10%
15	Regarding the Air Risk Class (ARC) - 2:		
	Is it clear to you when the applied strategic mitigations are sufficient to lower the initial ARC?	70%	30%
	Do you know how to quantify strategic mitigations?	65%	35%
	Do you know what "Atypical Airspace" is?	70%	30%
	Do you know at what distance from an airport/heliport a flight operation is NOT considered to be taking place in an airport/heliport environment?	100%	
16	Regarding the Air Risk Class (ARC) mitigation measures:		
	Do you master the standards of RTCA SC-228?	15%	85%
	Do you master the standards of EUROCAE WG-105?	15%	85%
	Do you master the standards of ASD-STAN?	10%	90%



OPS RISK - 3/4



		Qnty	Yes	No
17	Are you capable of determining if a flight operation is taking place in an "urban area"?		85%	15%
18	How do you detect other aircraft in the operational airspace volume?			
	ADS-B	45%		
	FLARM	10%		
	Transponder	15%		
	4G/5G-based solution	20%		
	Web-based tracking system	40%		
	Other	35%		
19	Can you detect all other air traffic in uncontrolled airspace?		20%	80%
20	Do you understand the requirements that are applicable to the adjacent area/airspace?		80%	20%
21	Is drone incident reporting a legal obligation in your country?		85%	15%
22	If drone incident reporting is not a legal obligation, do you still report drone incidents?		80%	20%
23	What kind of third parties do you currently use when required by the OSO?			
	National Aviation Authority (NAA)	75%		
	Consultancy / training / airworthiness organisation (approved by NAA)	20%		
	Consultancy / training / airworthiness organisation (not approved by NAA)	5%		
	None	20%		
24	Are there entities in your country (besides your NAA) allowed to authorise drone operations based on SORA?		25%	75%
25	Are the following entities allowed to authorise drone operations based on SORA:			
	Qualified Entity - Training	40%		
	Qualified Entity - Airworthiness determination	30%		
	Qualified Entity - Operational procedure/manual	45%		
	Conformity Assessment Body - Training	0		
	Conformity Assessment Body - Airworthiness determination	5%		
	Conformity Assessment Body - Operational procedure/manual	5%		
	Notified Body - Training	5%		
	Notified Body - Airworthiness determination	15%		
	Notified Body - Operational procedure/manual	15%		
	U-Space/UTM service provider - Training	5%		
	U-Space/UTM service provider - Airworthiness determination	10%		
	U-Space/UTM service provider - Procedure/manual	15%		





OPS RISK - 4/4



		Qnty	Yes	No
	If you use SORA, from which organisation do you use standards to	Q.I.Ly	100	110
26	demonstrate compliance?			
	ANSI, USA	5%		
	ASD-STAN, Europe	15%		
	ASTM, USA	0		
	CEN, Europe	10%		
	ETSI, Europe	5%		
	EUROCAE, Europe	25%		
	EUROCONTROL, Europe	20%		
	ICAO, International	20%		
	ISO, International	10%		
	RTCA, USA	5%		
	SAE, USA	0		
	Other	40%		
27	If you currently use SORA, have you experienced difficulties in showing compliance with the required safety objectives due to the lack of standards/guidance material etc.?		40%	60%
28	If you have experienced difficulties in showing compliance with the required safety objectives, indicate where you face these difficulties.			
	Operational safety objective (OSO)	100%		
	Strategic mitigations	88%		
	Technical information on your drone to be obtained from the drone manufacturer	88%		
29	If you use SORA, to which SAIL level are your operations associated?			
	SAIL 1	20%		
	SAIL 2	40%		
	SAIL 3	25%		
	SAIL 4	15%		
	SAIL 5	5%		
	SAIL 6	5%		
	SAIL 7	5%		
	Do not know	55%		
30	Up to which SAIL level can you currently demonstrate compliance?			
	SAIL 1	15%		
	SAIL 2	35%		
	SAIL 3	20%		
	SAIL 4	20%		
	SAIL 5	10%		
	SAIL 6	5%		
	SAIL 7	5%		
	Not certain	45%		





ANNEX

PART 1 – UAS OPS

SECTION 1

CURRENT SITUATION

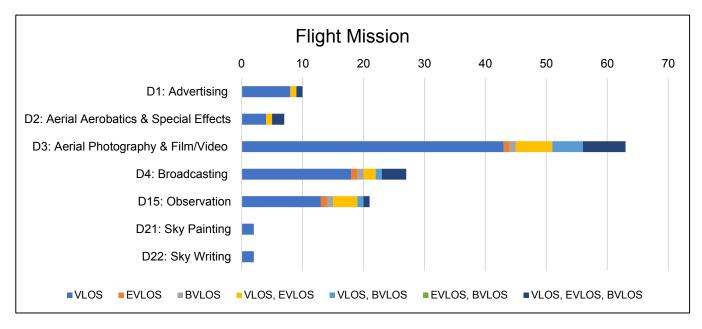
DETAILED RESULTS

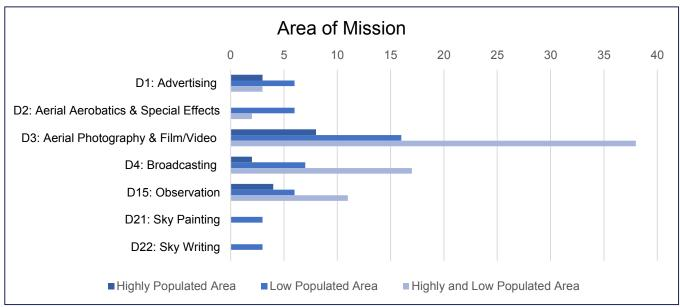


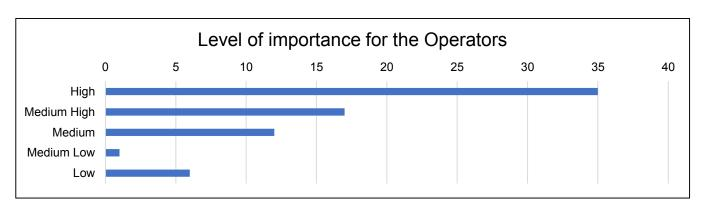
Current Operations 1/4

C1: Aerial Photography, Audio-Visual Production, Advertising









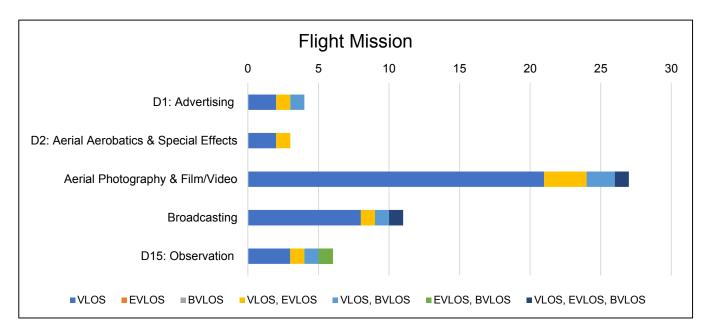


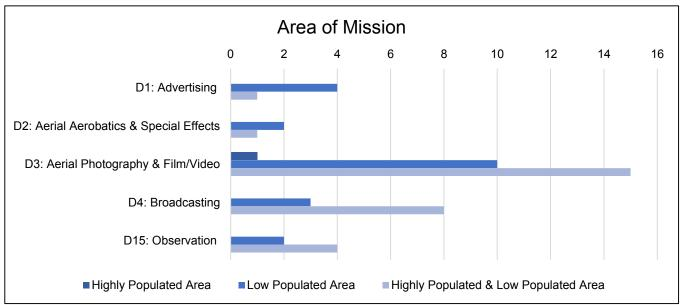


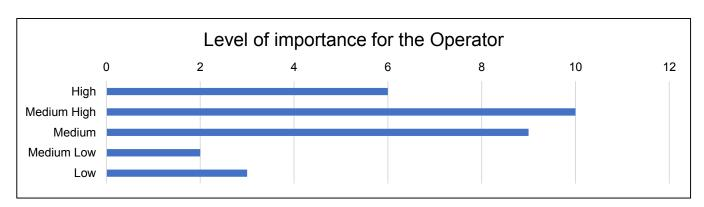
Current Operations 2/4

C1: Aerial Photography, Audio-Visual Production, Advertising









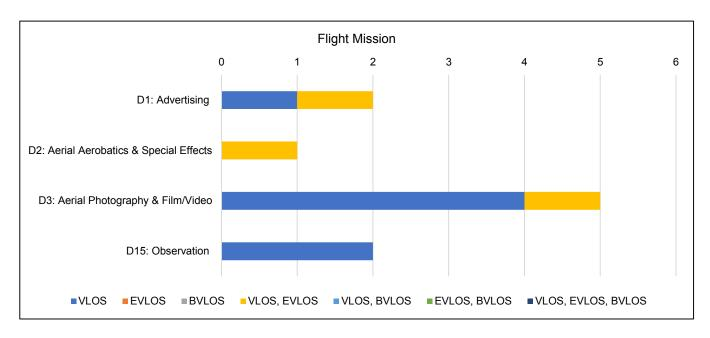


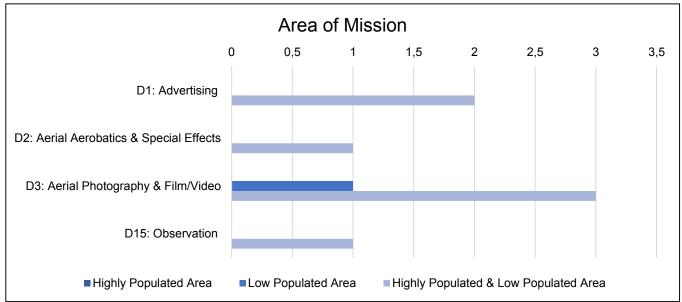


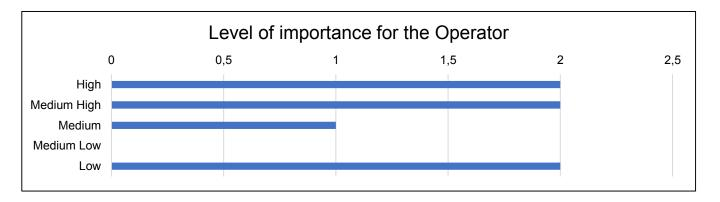
Current Operations 3/4

C1: Aerial Photography, Audio-Visual Production, Advertising









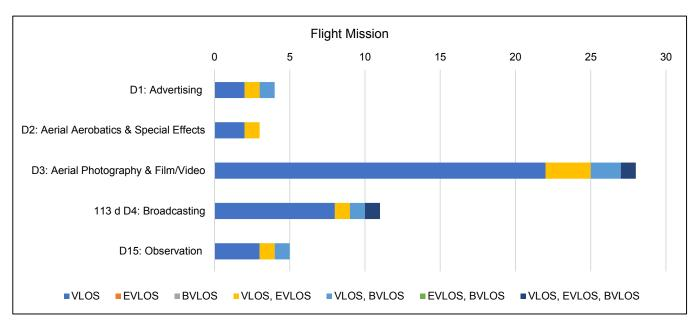


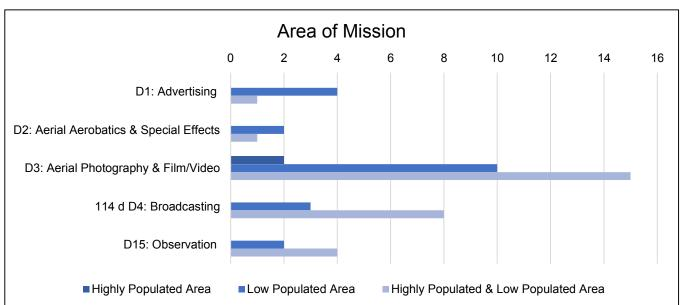


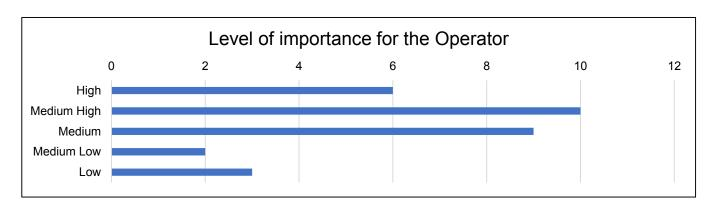
Current Operations 4/4

C1: Aerial Photography, Audio-Visual Production, Advertising









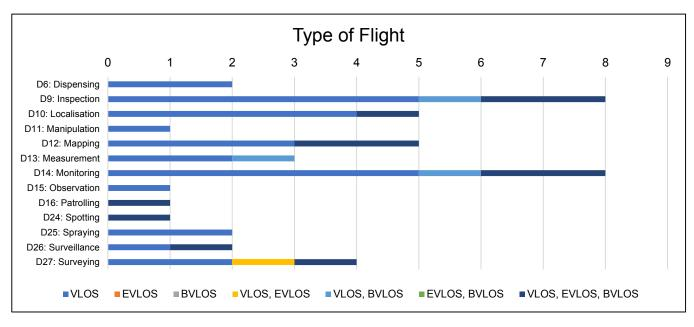


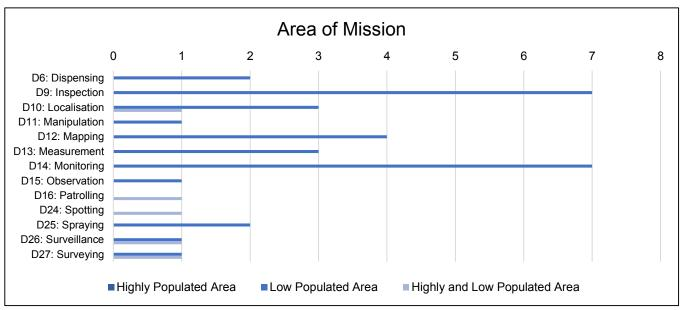


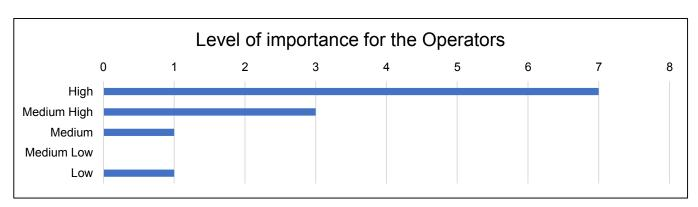
Current Operations 1/4

C2: Agriculture, Fishery/Fish Farming, Forestry







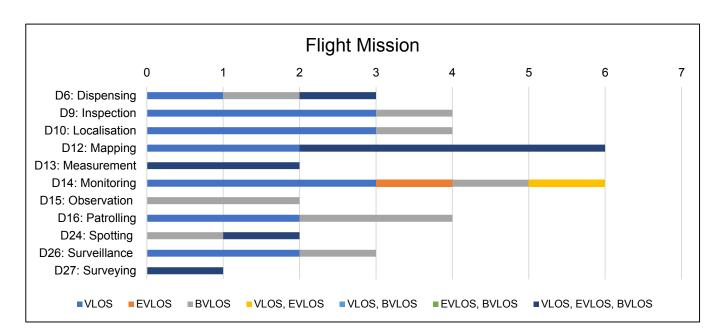


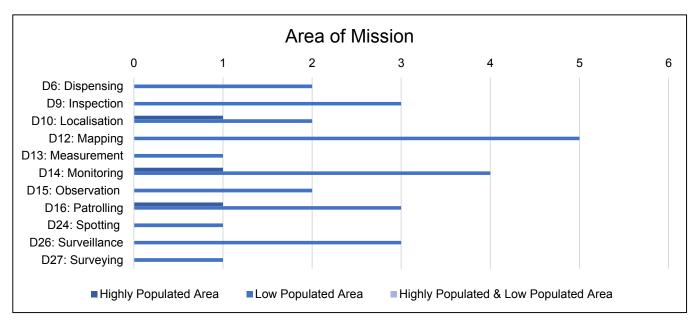


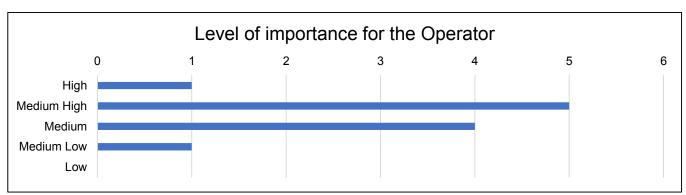


Current Operations 2/4 C2: Agriculture, Fishery/Fish Farming, Forestry







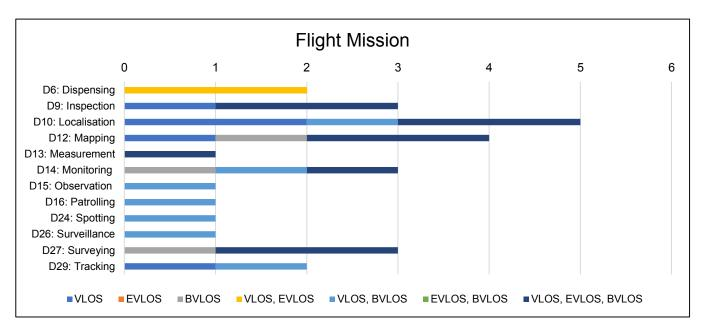


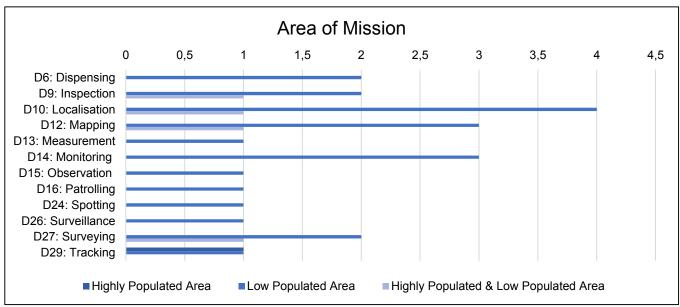


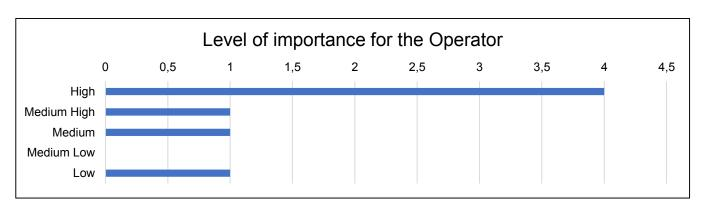


Current Operations 3/4 C2: Agriculture, Fishery/Fish Farming, Forestry





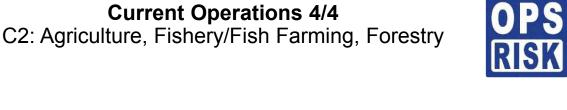


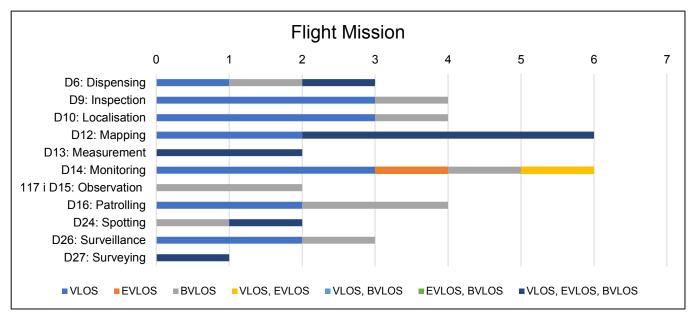


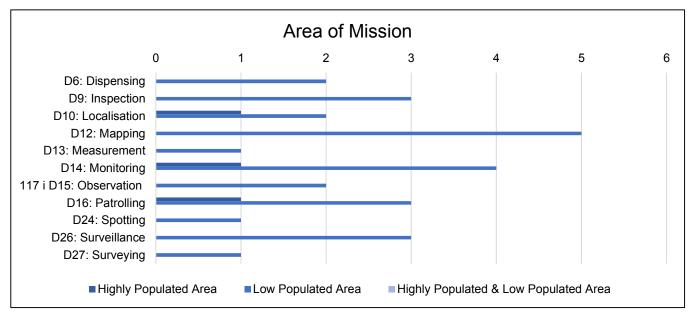


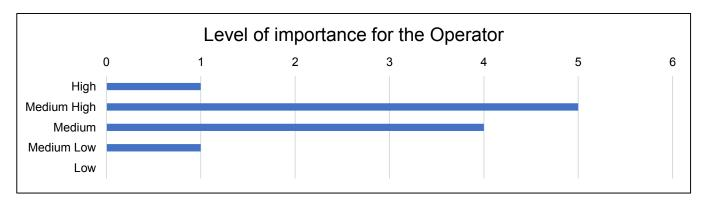










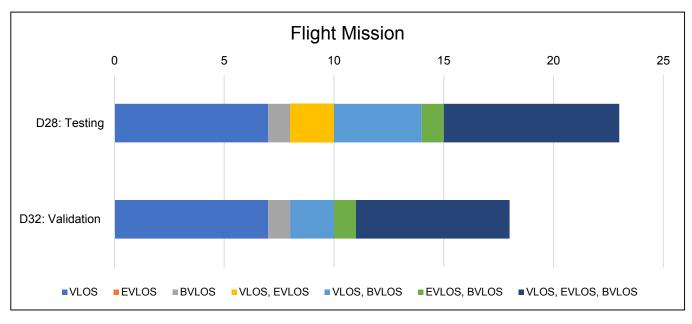


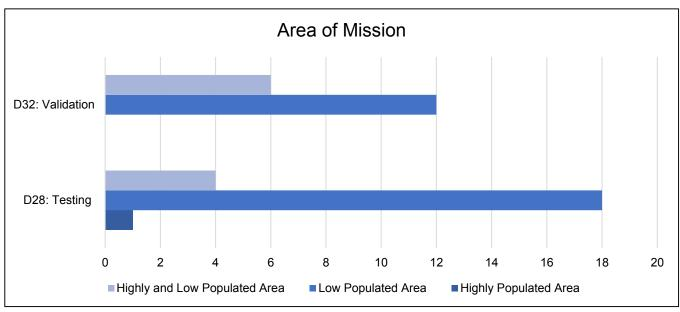


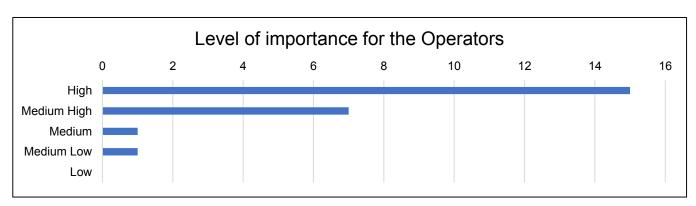


Current Operations 1/4 C3: Aircraft System or Sub-system Production







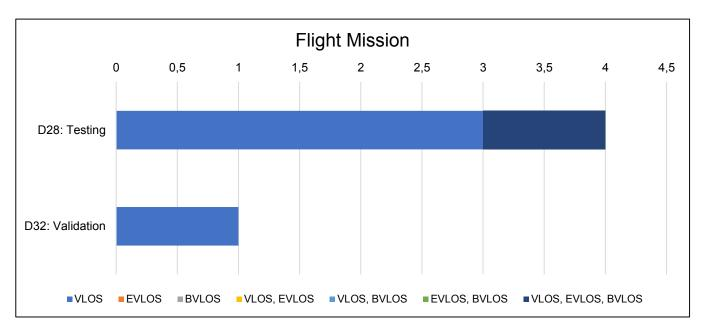


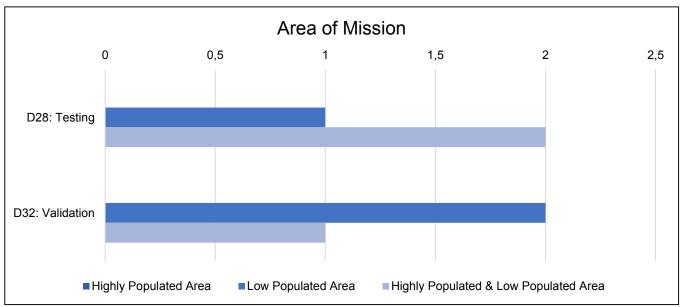


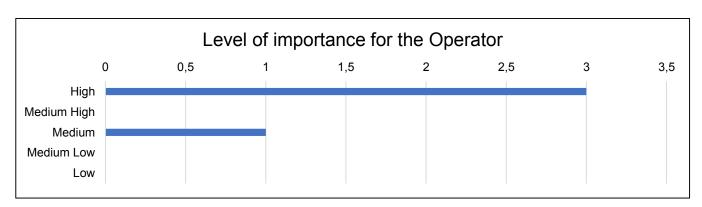


Current Operations 2/4 C3: Aircraft System or Sub-system Production







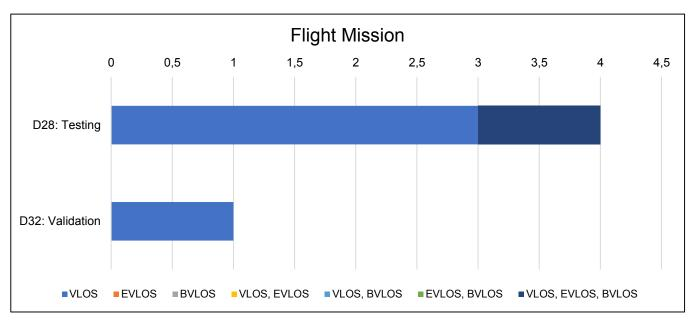


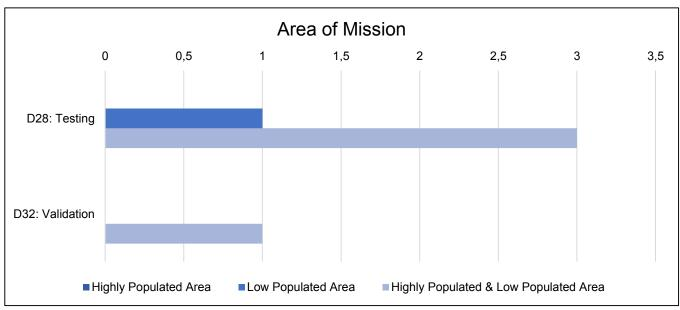


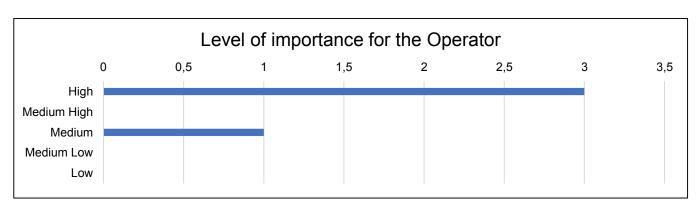


Current Operations 3/4 C3: Aircraft System or Sub-system Production







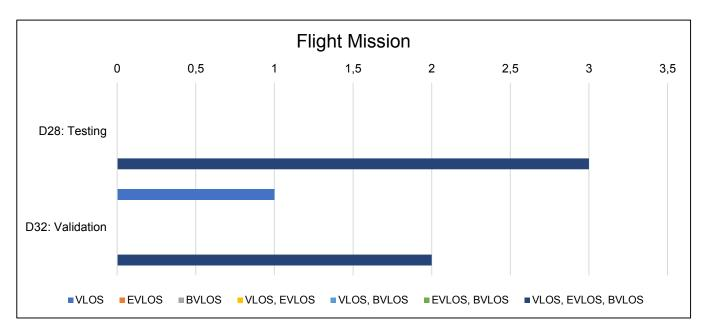


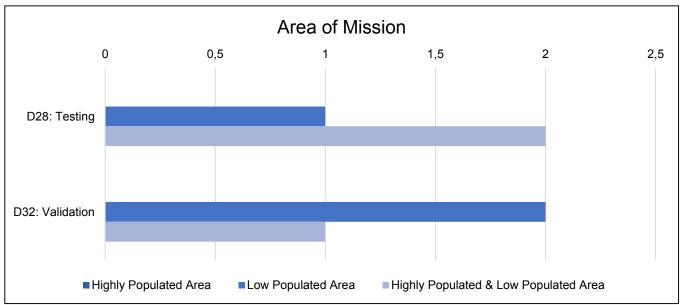


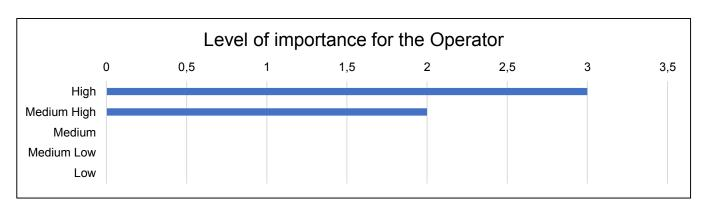


Current Operations 4/4 C3: Aircraft System or Sub-system Production







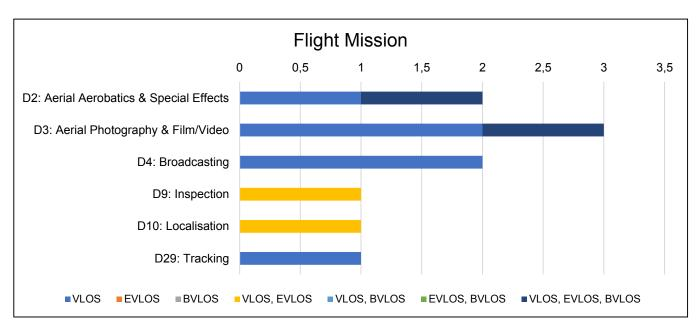


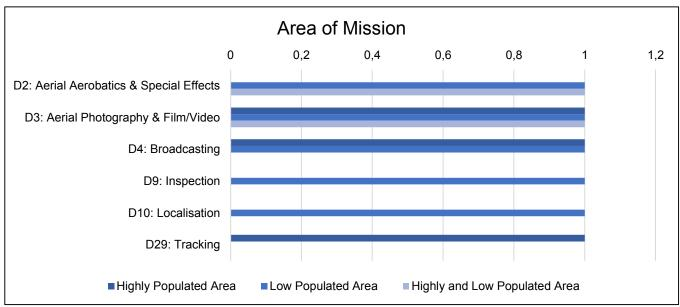


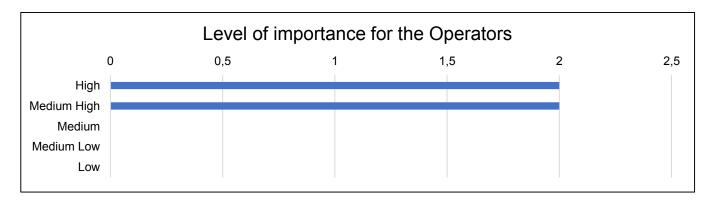


Current Operations 1/4 C4: Cinema &TV Industry







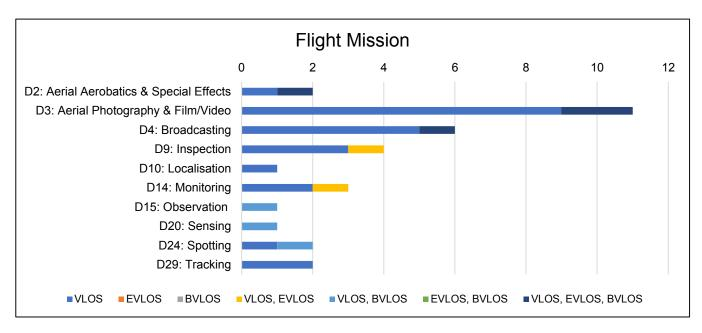


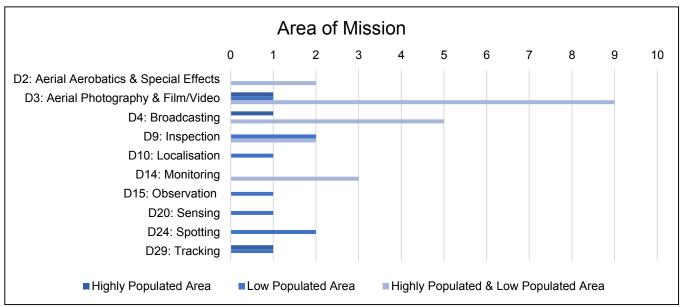


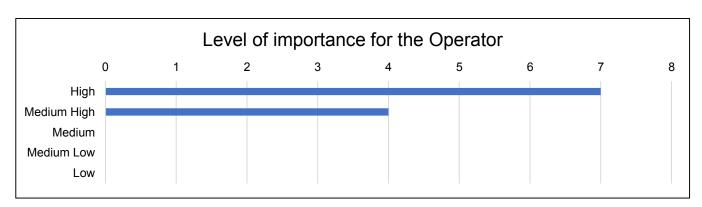


Current Operations 2/4 C4: Cinema &TV Industry







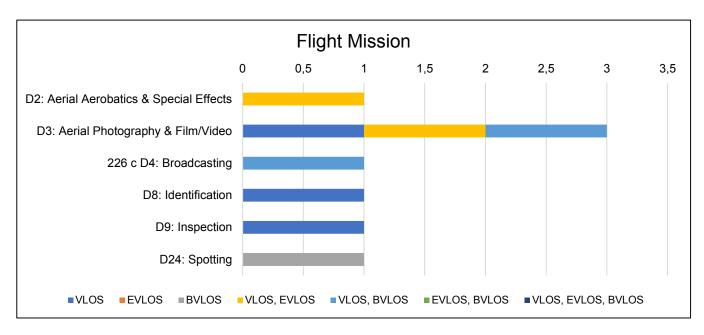


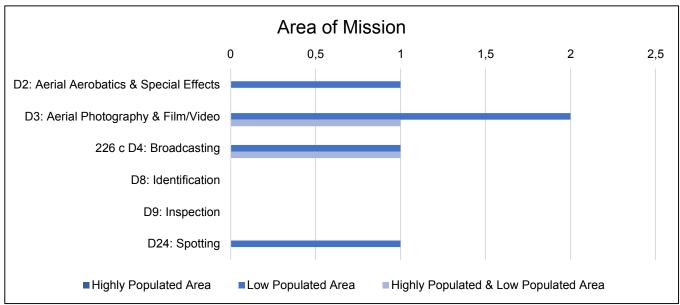


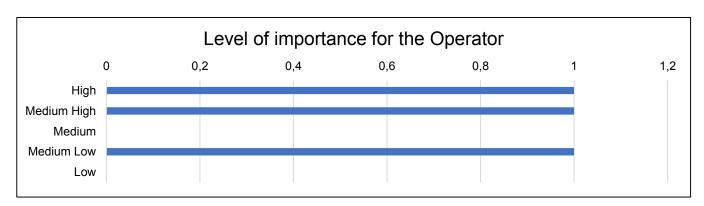


Current Operations 3/4 C4: Cinema &TV Industry







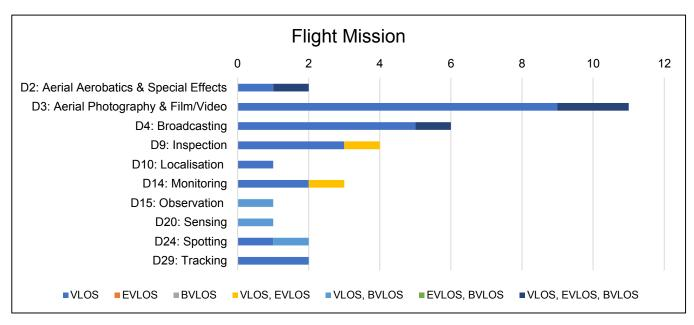


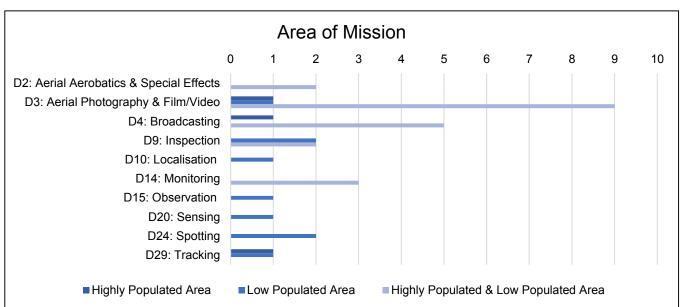


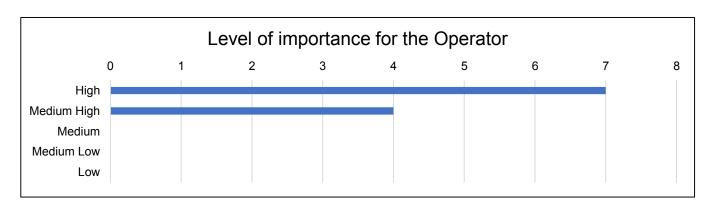


Current Operations 4/4 C4: Cinema &TV Industry







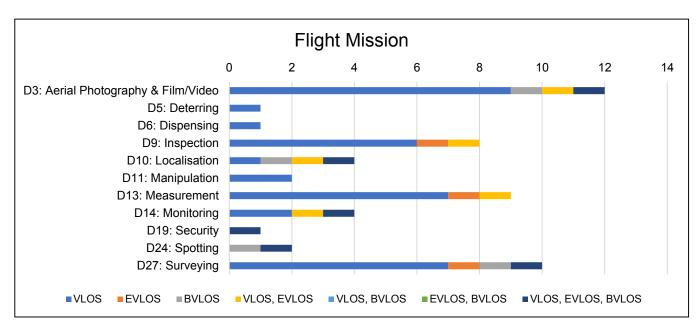


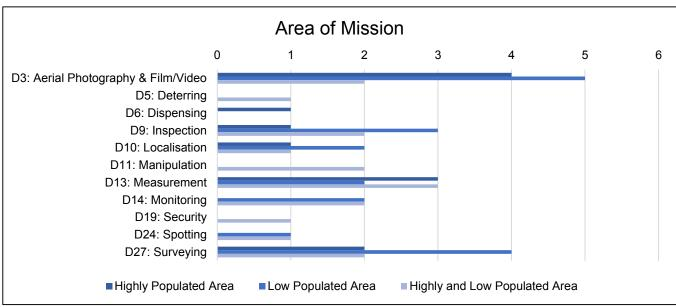


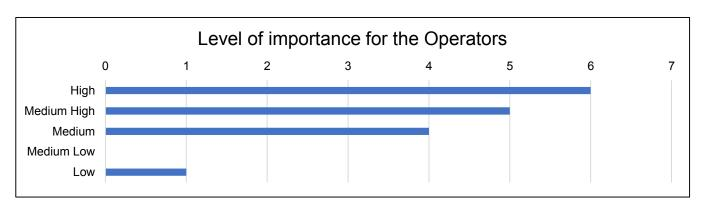


Current Operations 1/4 C5: Construction &Real Estate







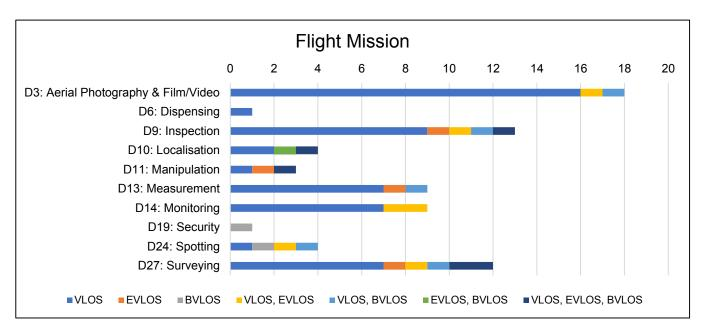


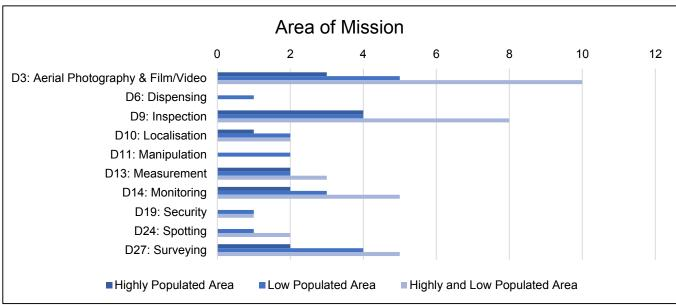


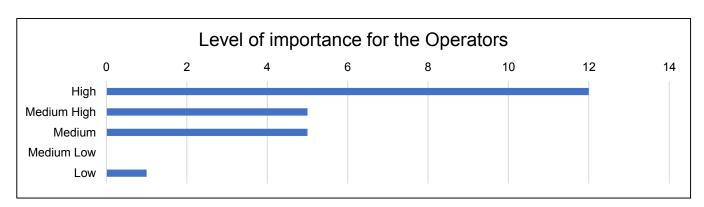


Current Operations 2/4 C5: Construction & Real Estate







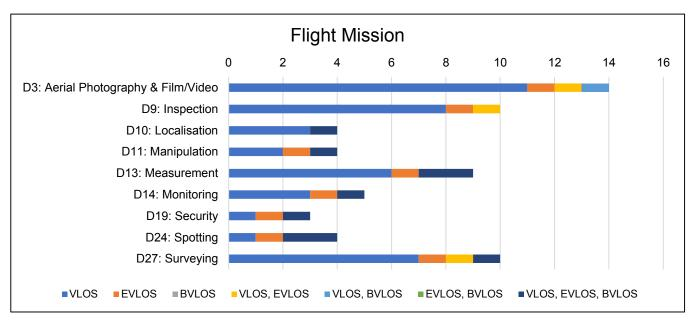


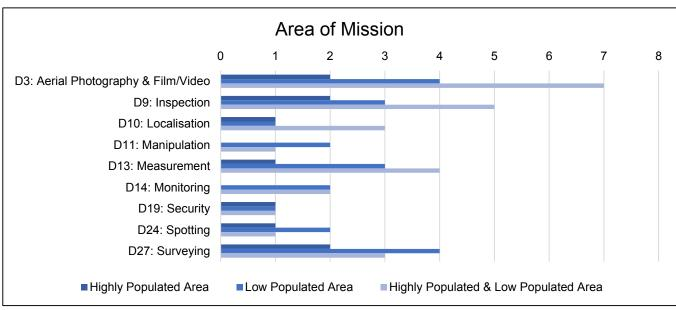


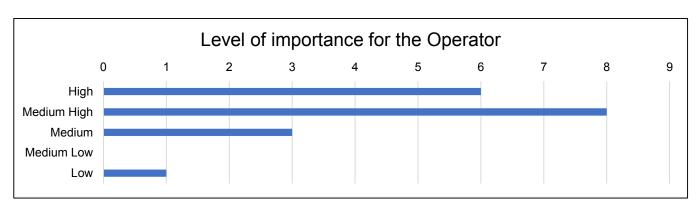


Current Operations 3/4 C5: Construction & Real Estate







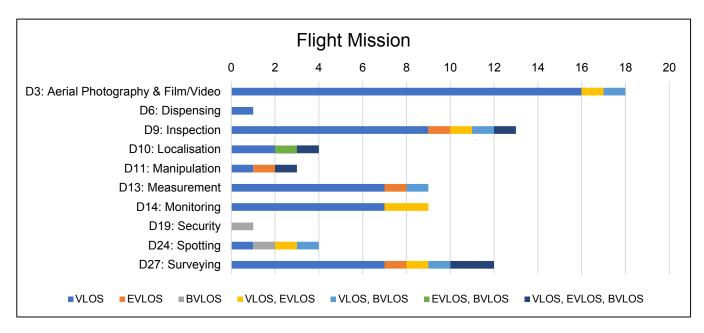


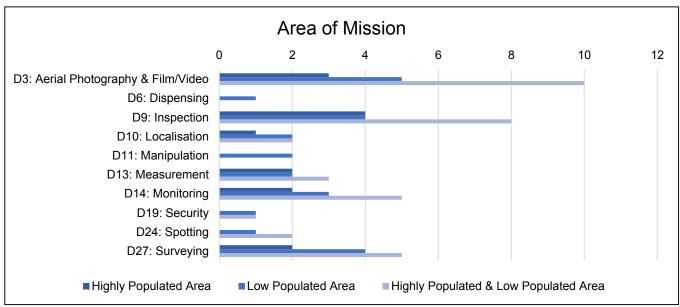


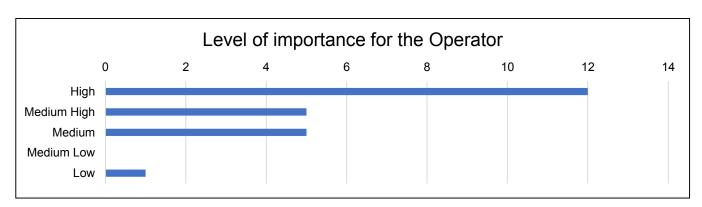


Current Operations 4/4 C5: Construction & Real Estate







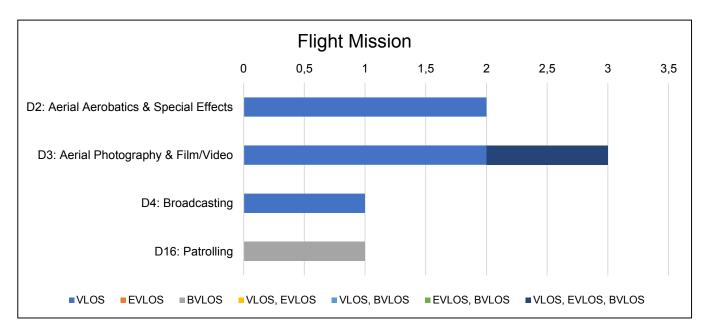


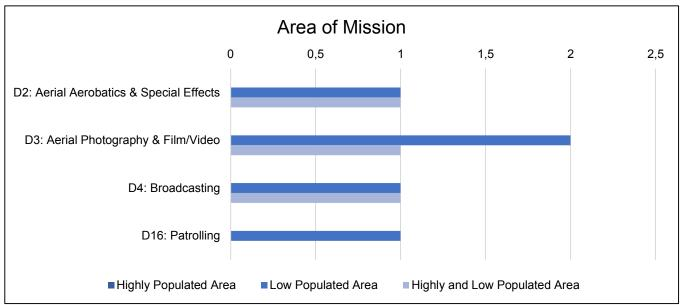


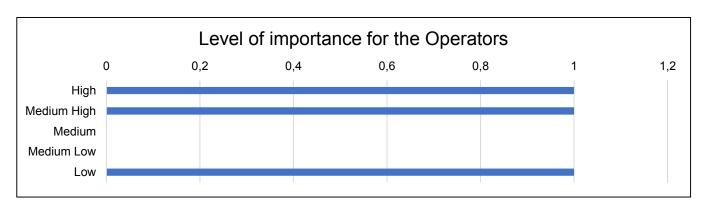


Current Operations 1/4 C6: Entertainment / Artistic Expression / Sport









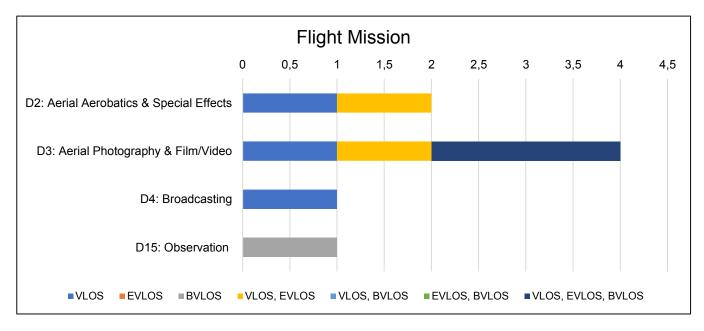


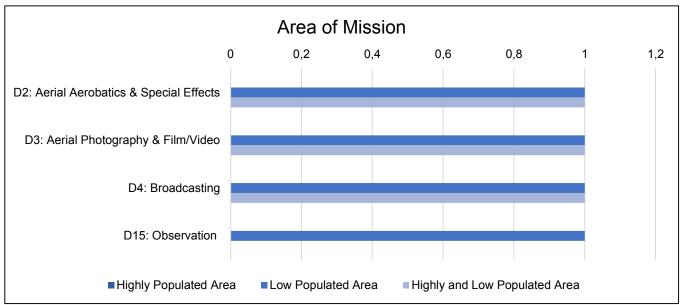


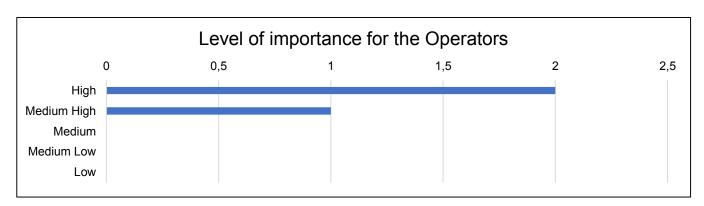
Current Operations 2/4

C6: Entertainment / Artistic Expression / Sport







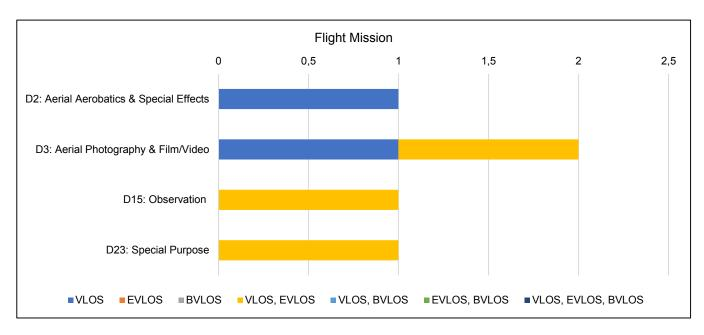


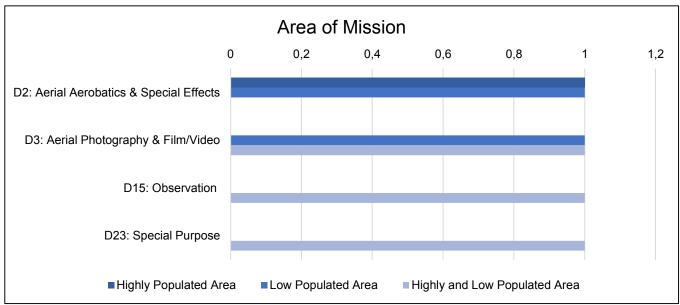


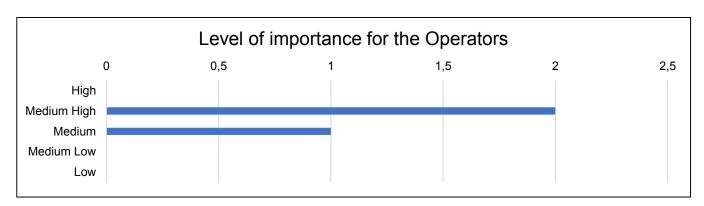


Current Operations 3/4 C6: Entertainment / Artistic Expression / Sport







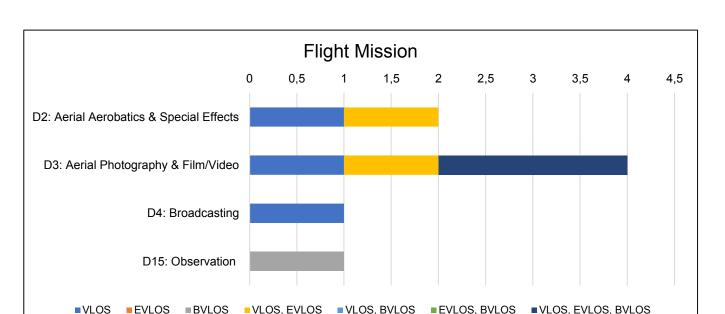


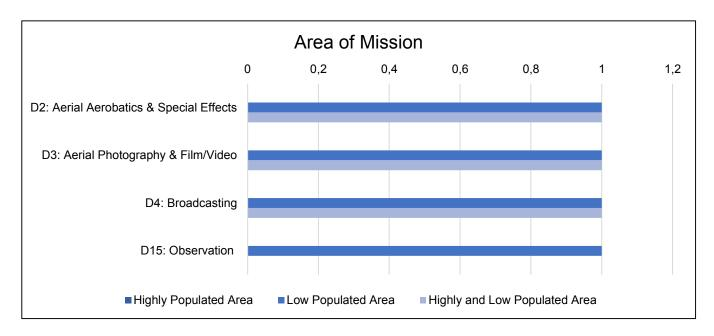


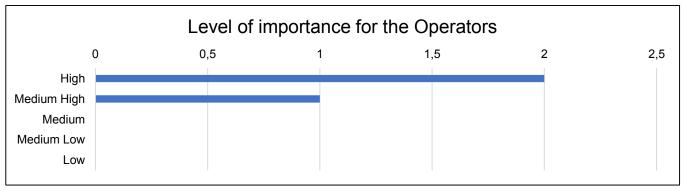


Current Operations 4/4 C6: Entertainment / Artistic Expression / Sport







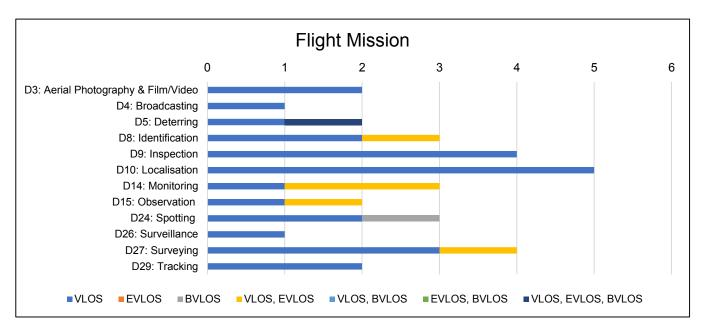


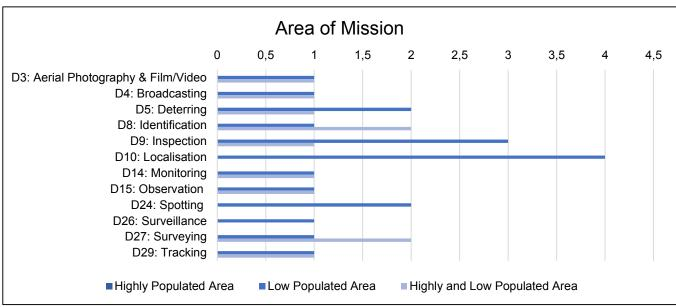


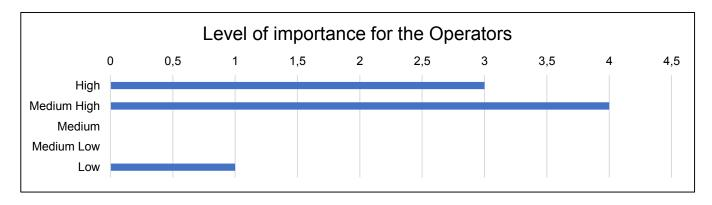


Current Operations 1/4 C7: Environmental Protection & Conservation







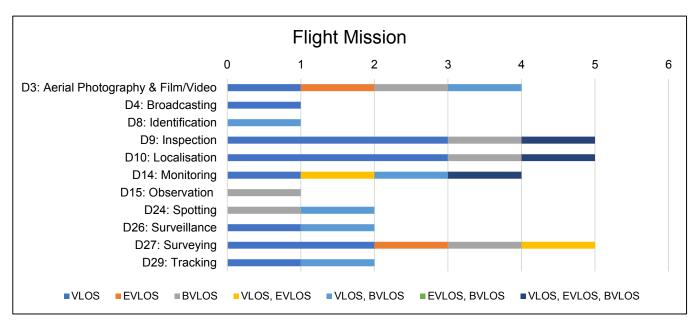


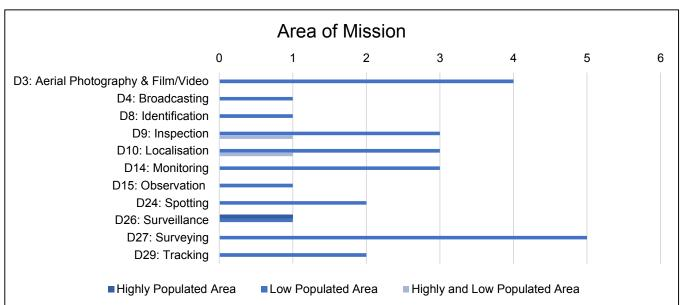


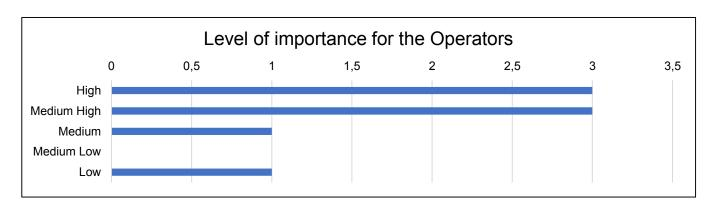


Current Operations 2/4 C7: Environmental Protection & Conservation







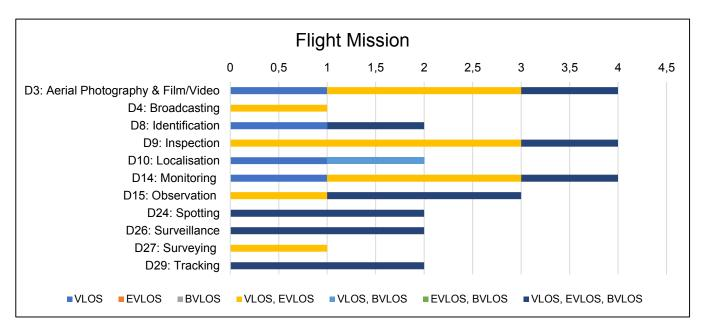


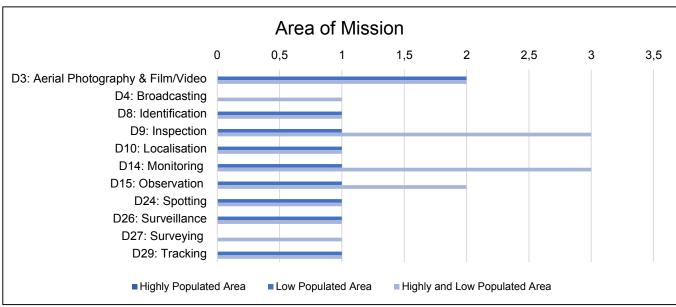


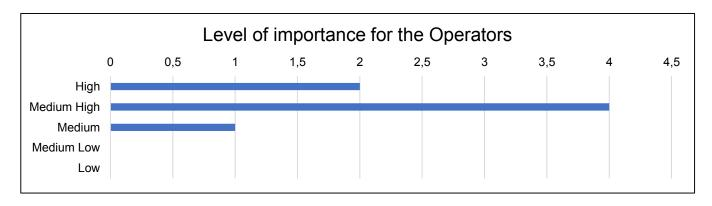


Current Operations 3/4 C7: Environmental Protection & Conservation







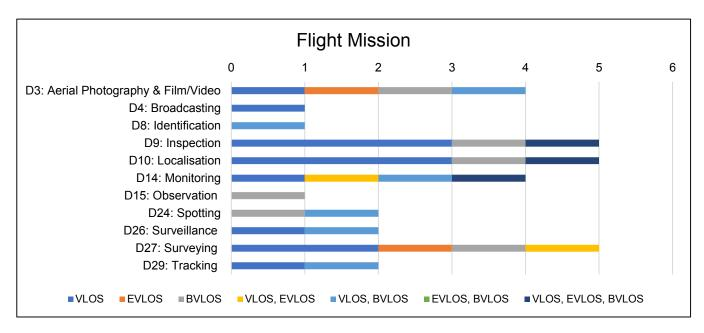


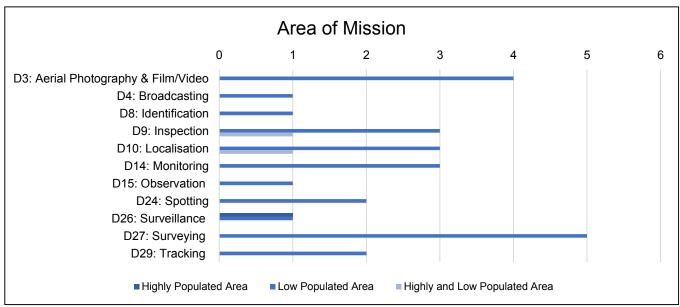


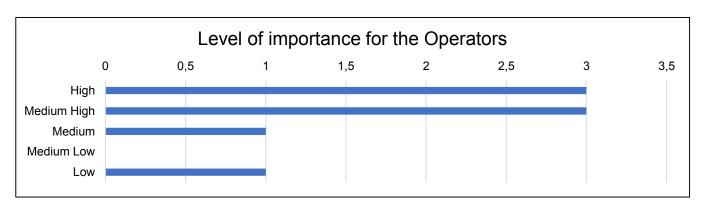


Current Operations 4/4 C7: Environmental Protection & Conservation







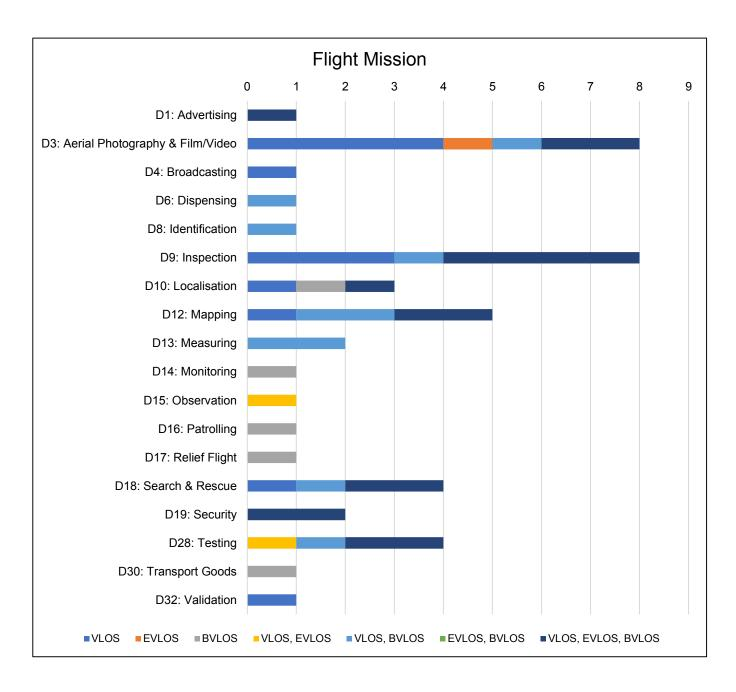






Current Operations 1/4 (1) C8: Flight Training / Instruction



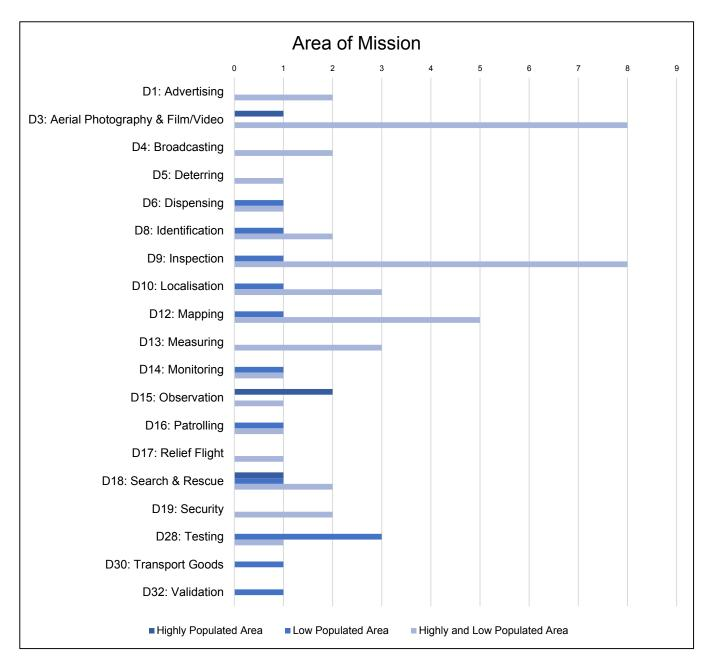


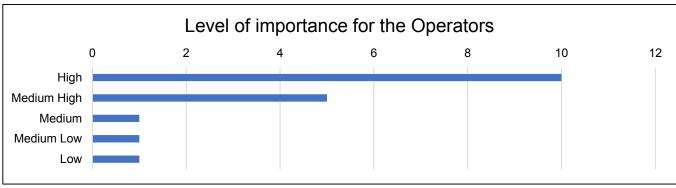




Current Operations 1/4 (2) C8: Flight Training / Instruction





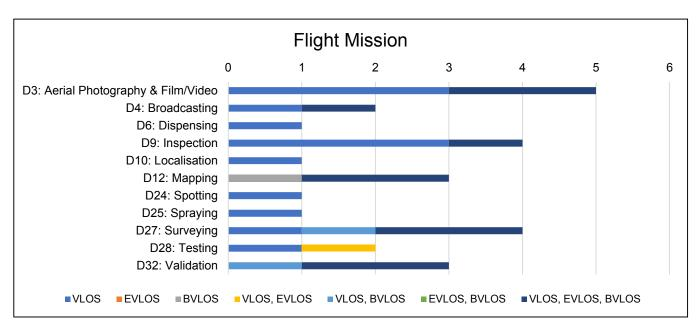


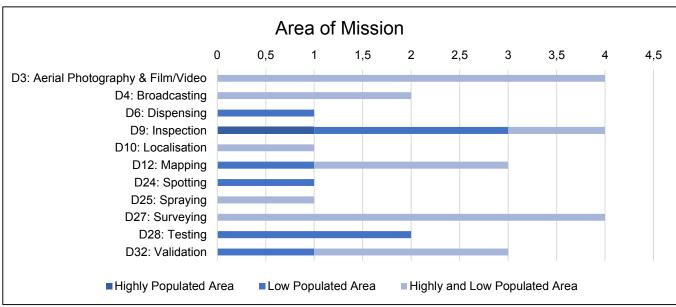


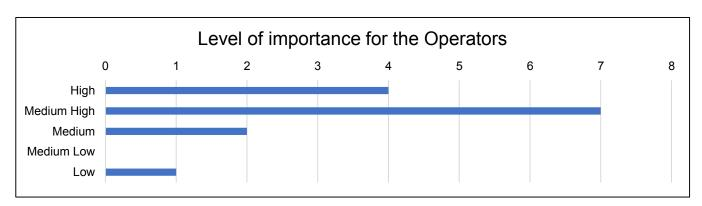


Current Operations 2/4 C8: Flight Training / Instruction







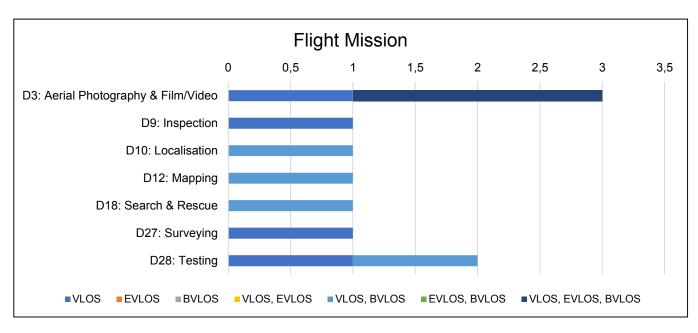


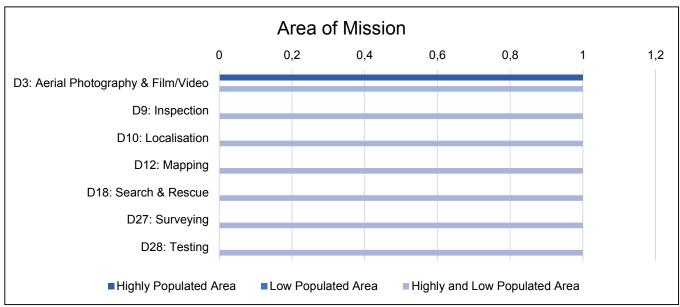


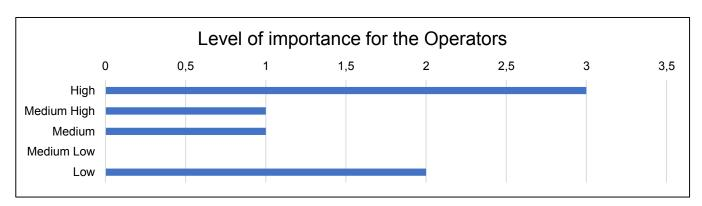


Current Operations 3/4 C8: Flight Training / Instruction







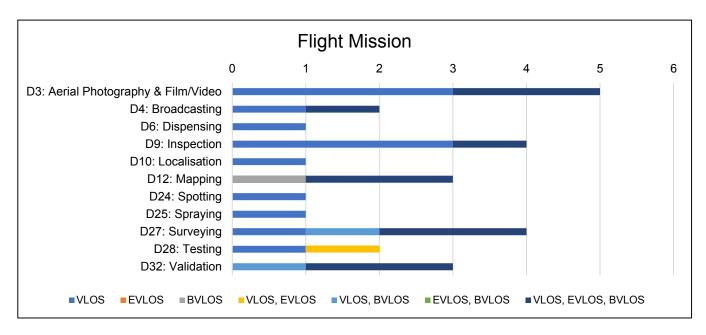


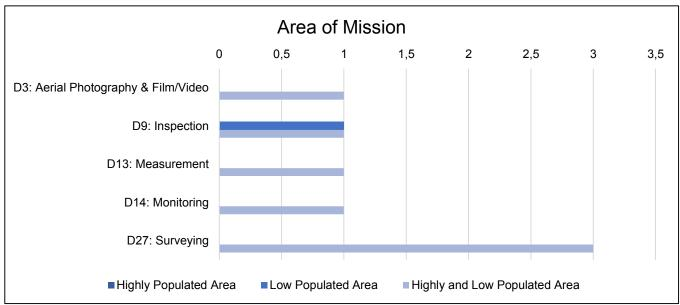


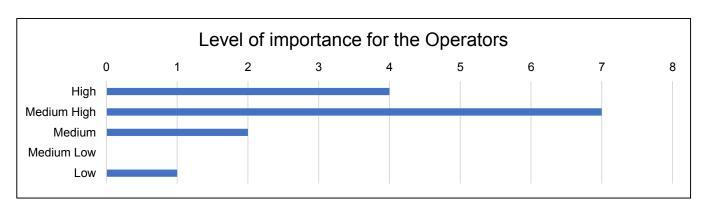


Current Operations 4/4 C8: Flight Training / Instruction







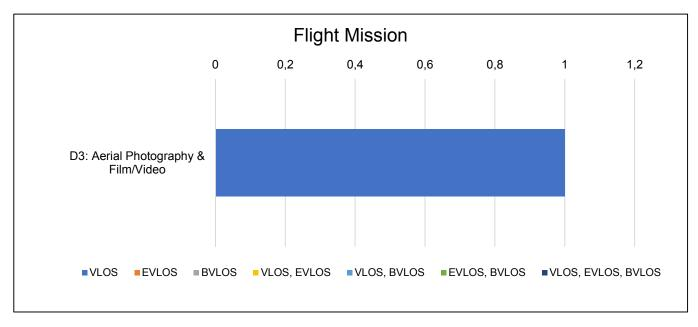


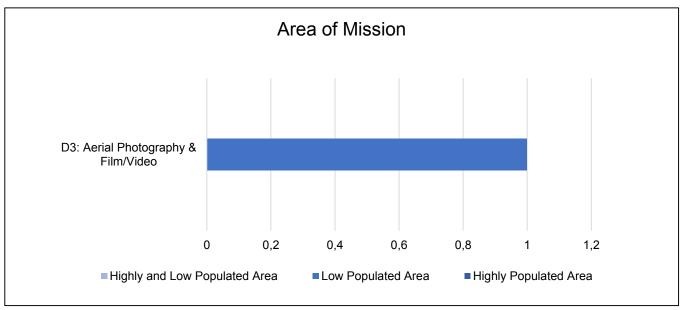


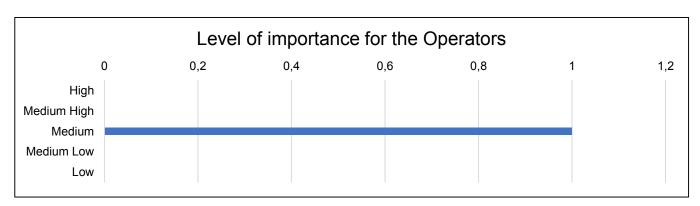


Current Operations 1/4 C9: Heritage Site & Historical Monument Management









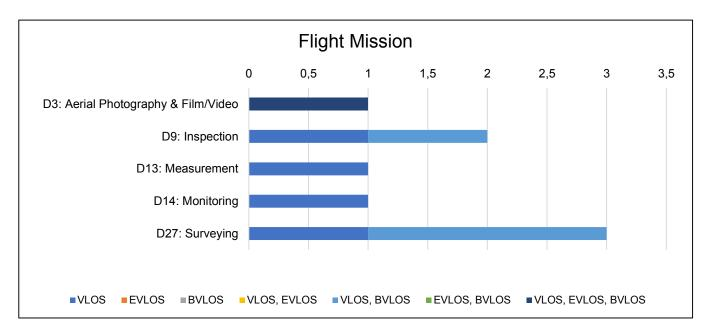





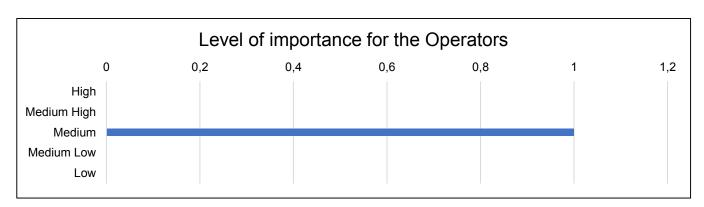
Current Operations 2/4

C9: Heritage Site & Historical Monument Management









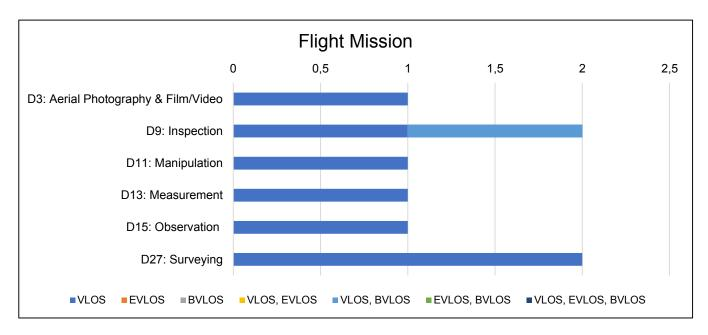


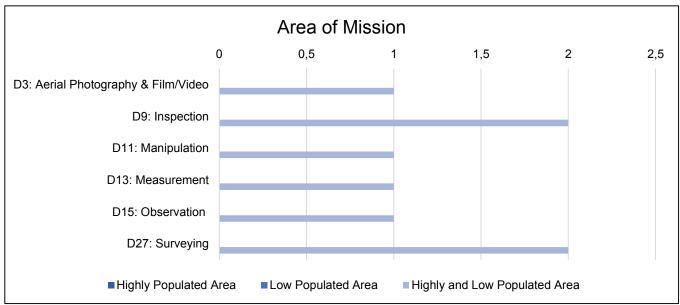


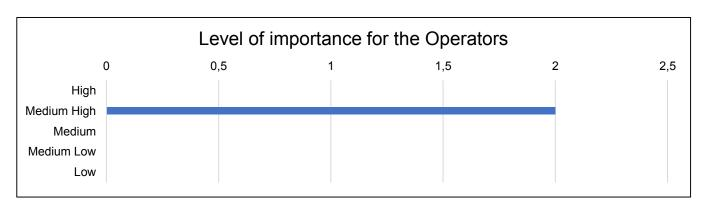
Current Operations 3/4

C9: Heritage Site & Historical Monument Management









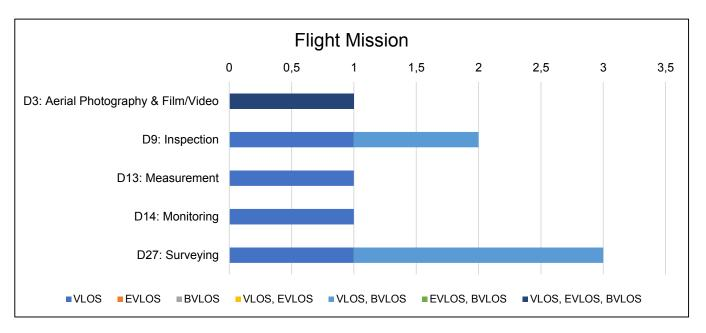


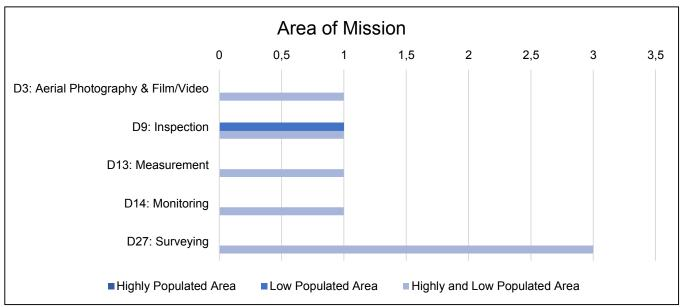


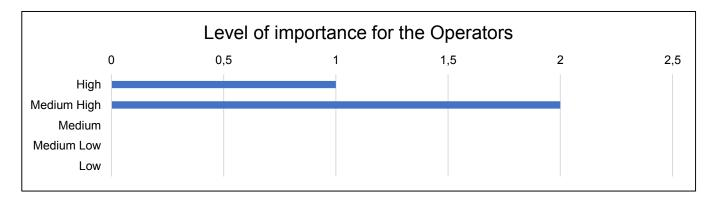
Current Operations 4/4

C9: Heritage Site & Historical Monument Management







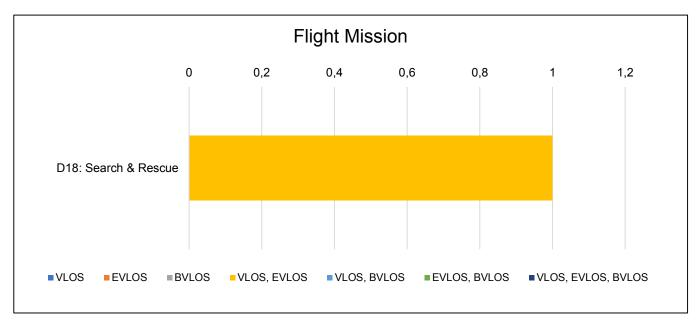


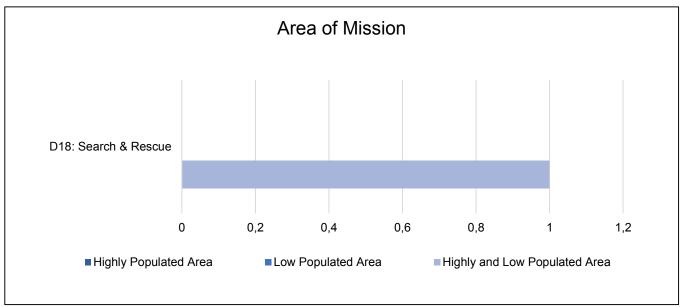


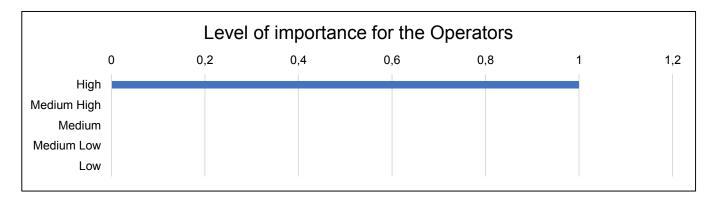


Current Operations 1/4 C10: Humanitarian Aid







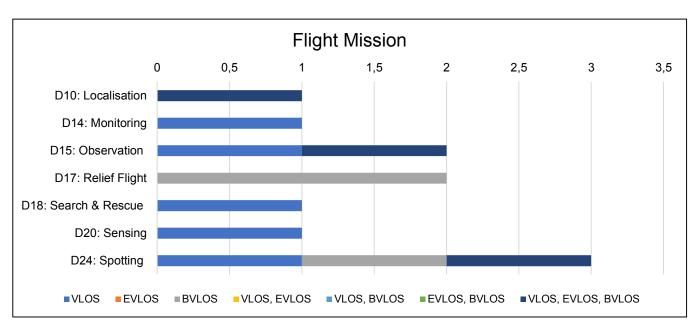


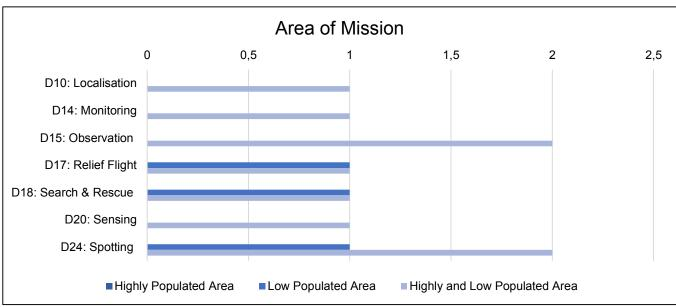


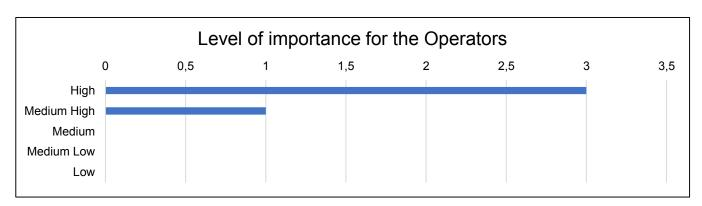


Current Operations 2/4 C10: Humanitarian Aid







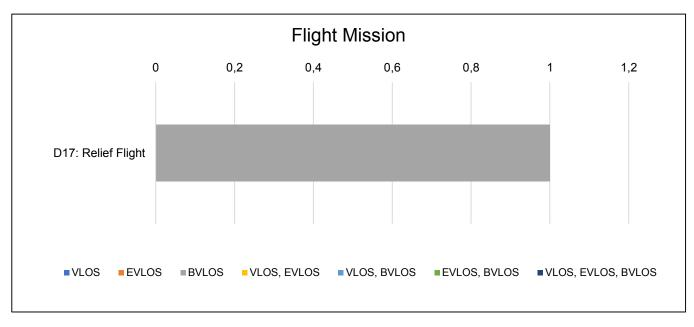


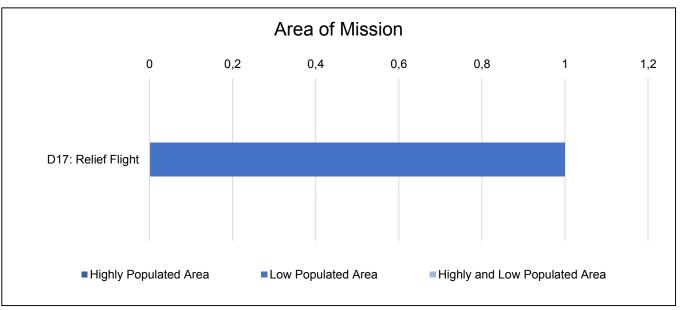


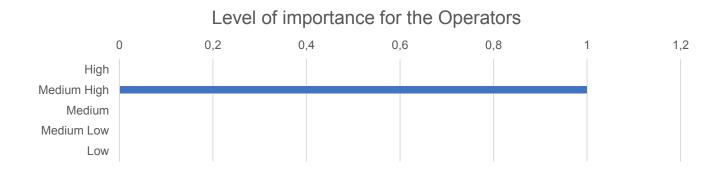


Current Operations 3/4 C10: Humanitarian Aid







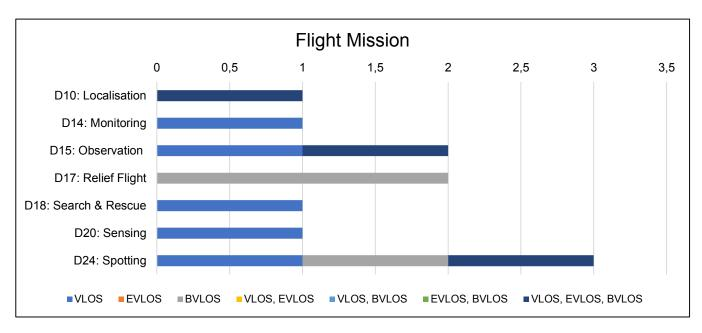


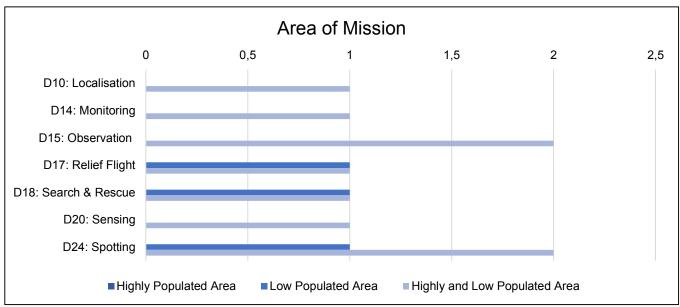


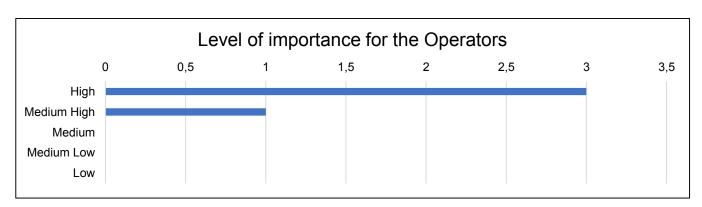


Current Operations 4/4 C10: Humanitarian Aid







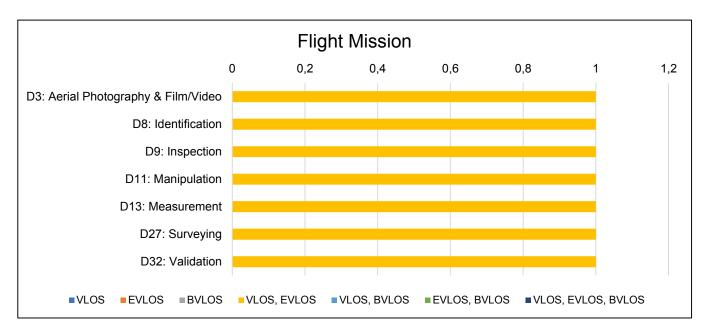


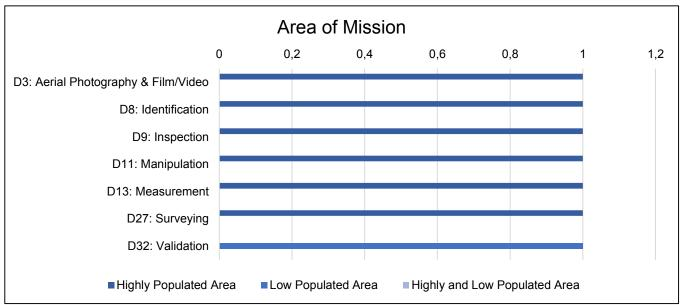


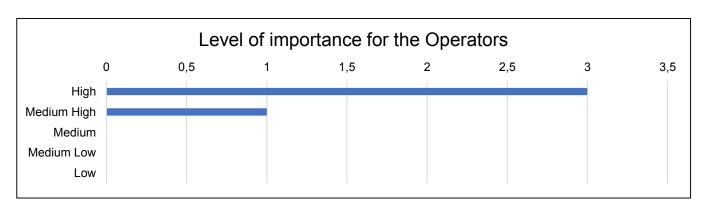


Current Operations 1/4 C11: Insurance (Accident & Claim Investigation)







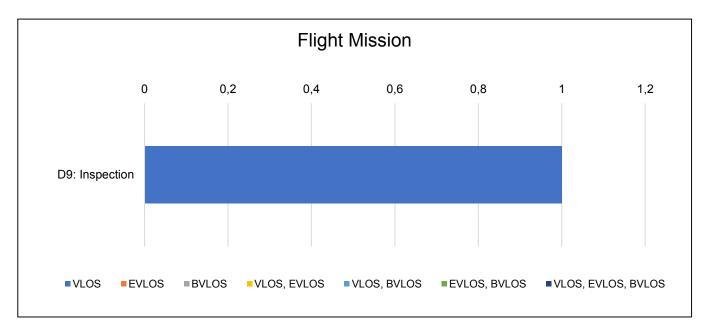


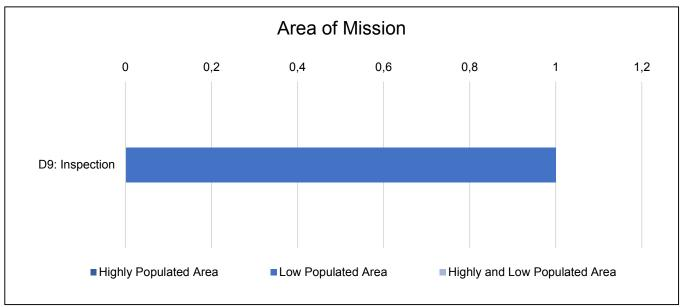


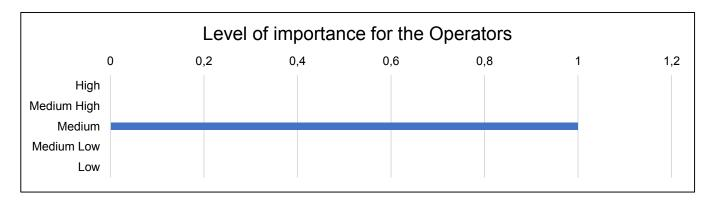


Current Operations 2/4 C11: Insurance (Accident & Claim Investigation)







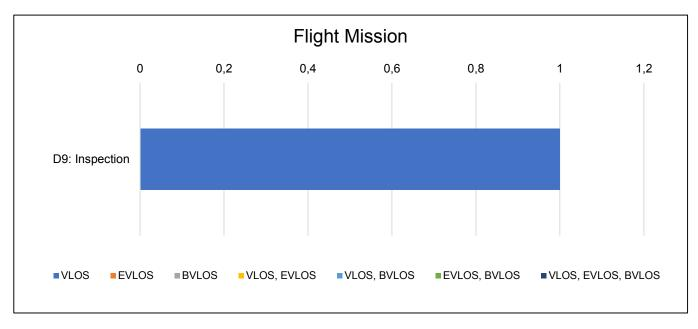


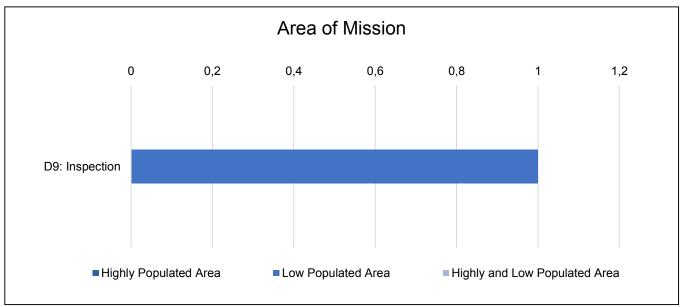


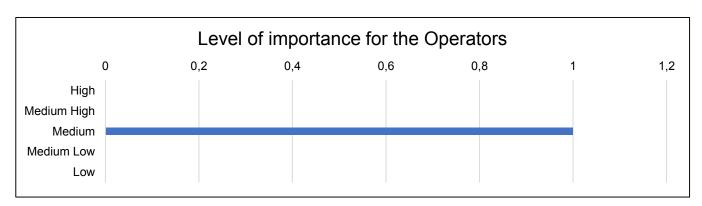


Current Operations 4/4 C11: Insurance (Accident & Claim Investigation)









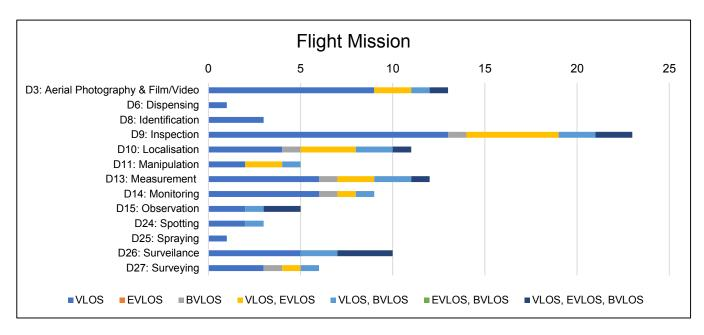


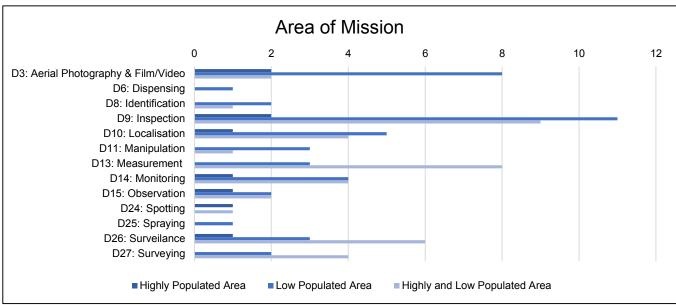


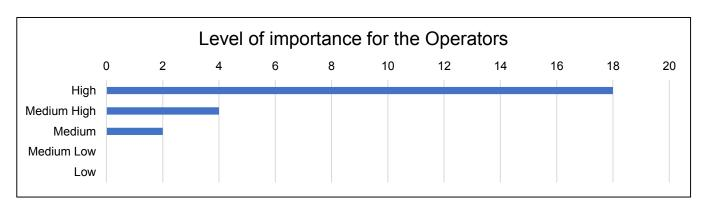
Current Operations 1/4

C12: Maintenance









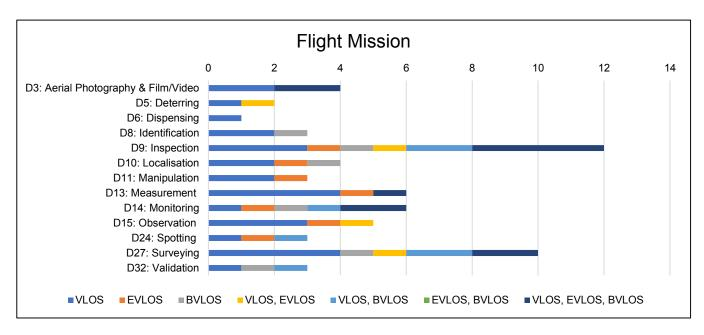




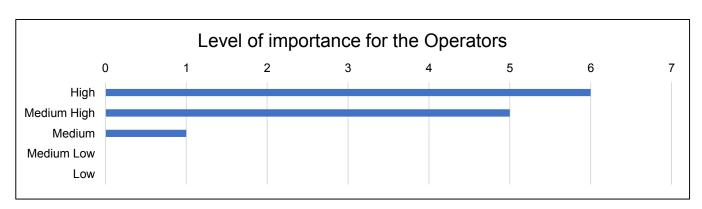
Current Operations 2/4

C12: Maintenance









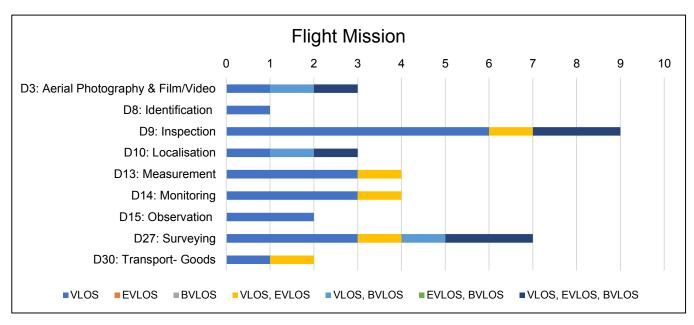


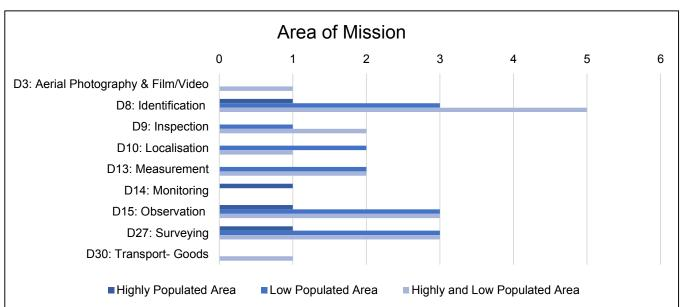


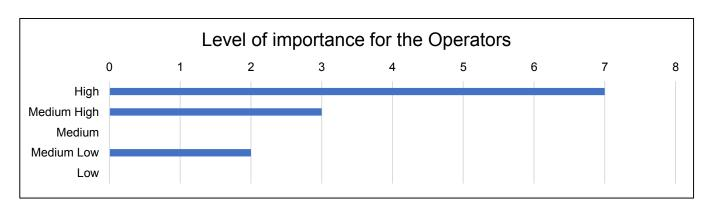
Current Operations 3/4

C12: Maintenance









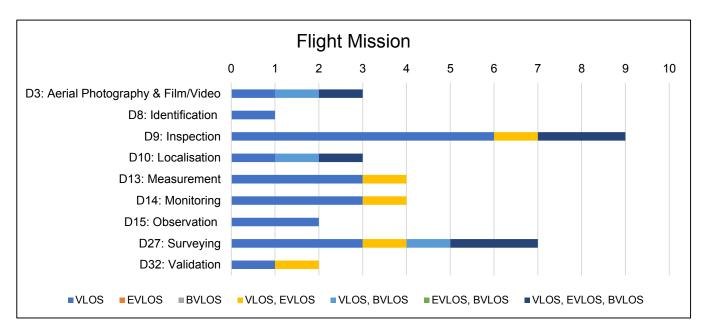


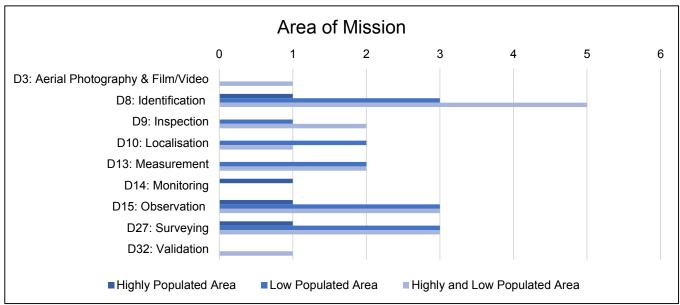



Current Operations 4/4

C12: Maintenance







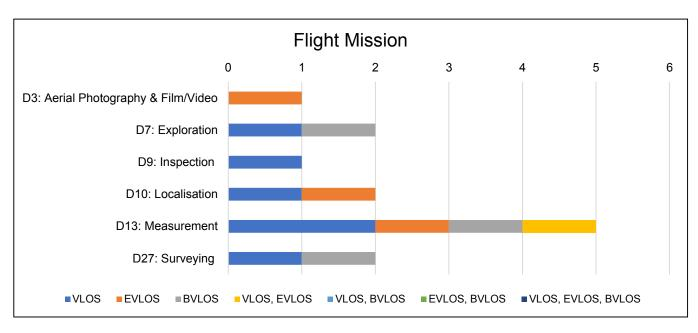


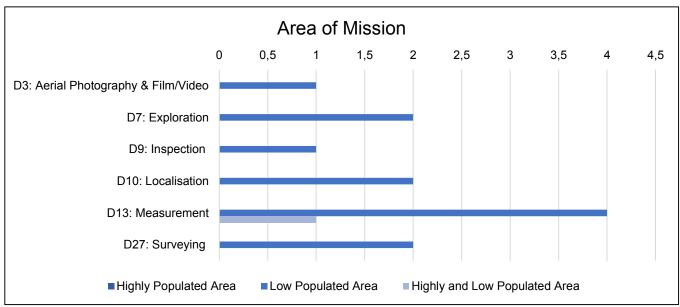


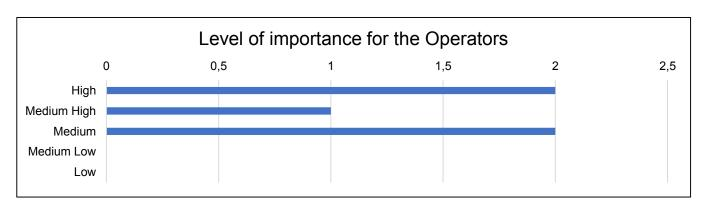


Current Operations 1/4 C13: Mining & Exploration







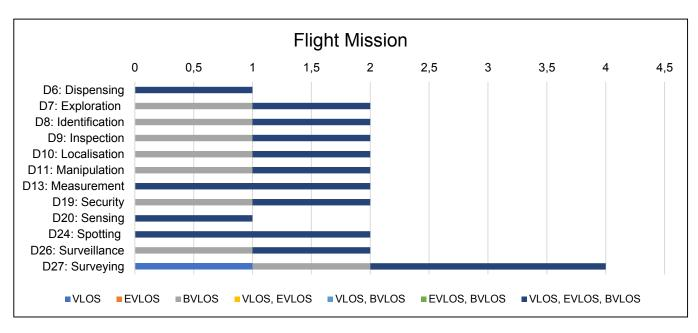


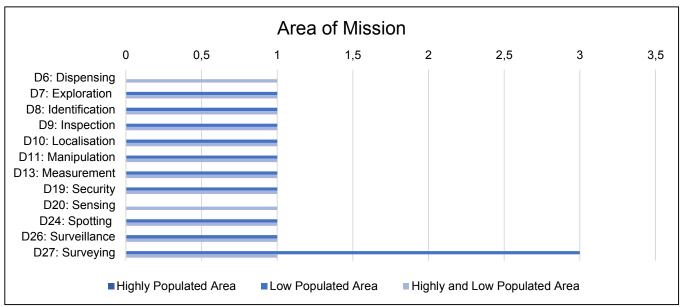


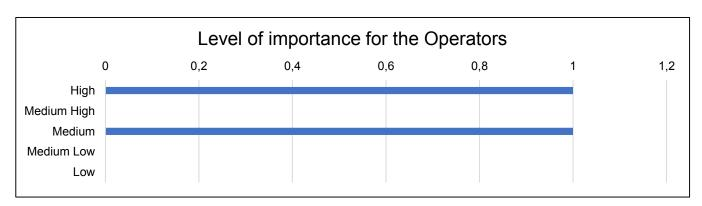


Current Operations 2/4 C13: Mining & Exploration







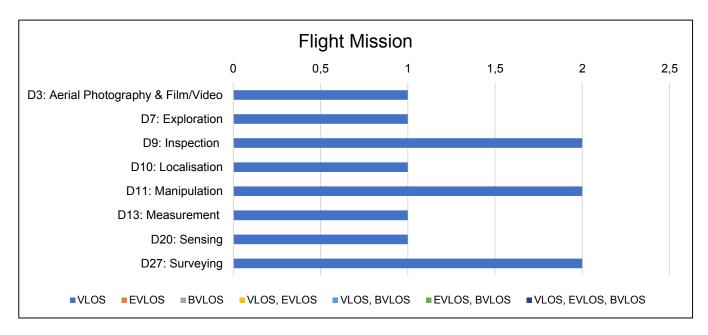


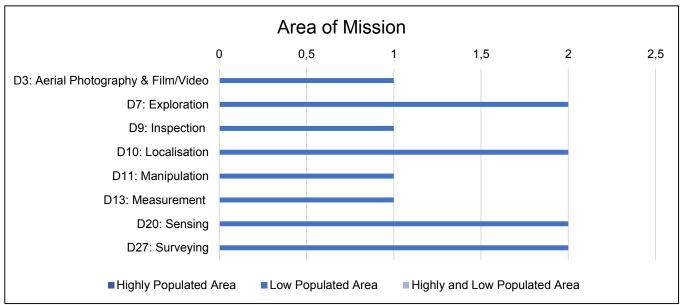





Current Operations 3/4 C13: Mining & Exploration







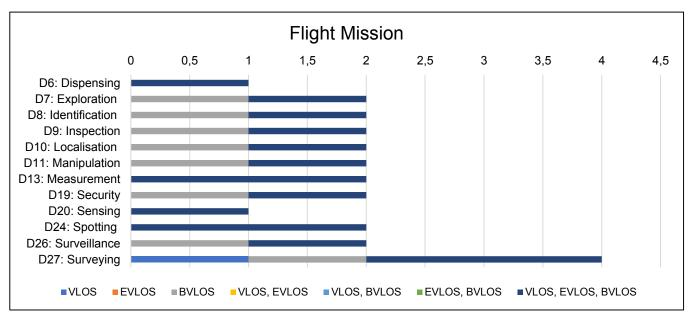


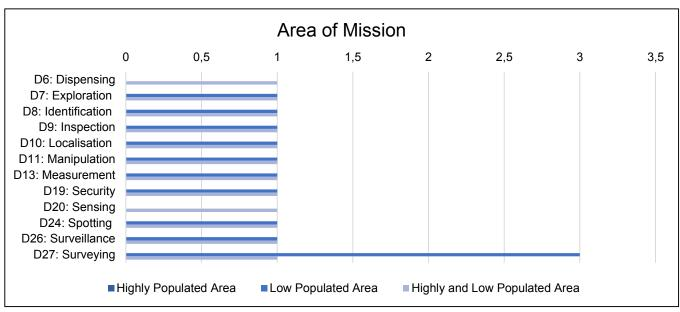


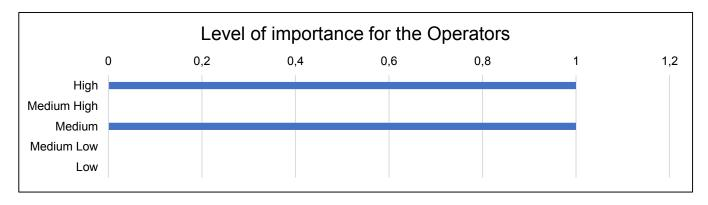


Current Operations 4/4 C13: Mining & Exploration







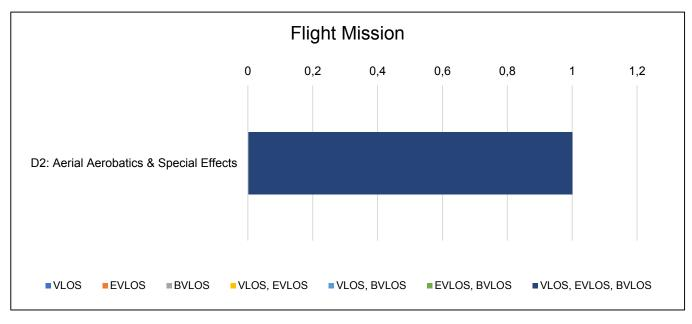


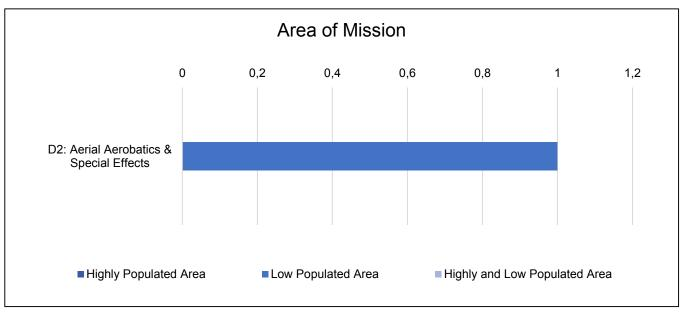


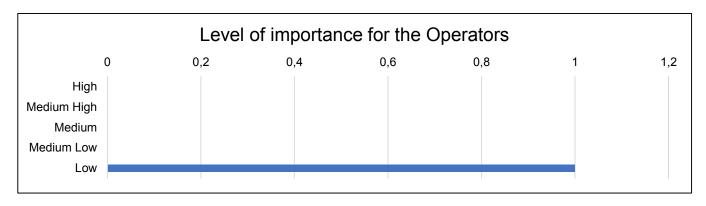


Current Operations 1/4 C14: Miscellaneous - Air Show / Racing







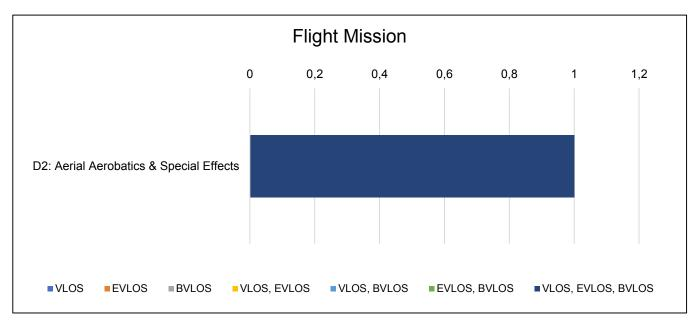


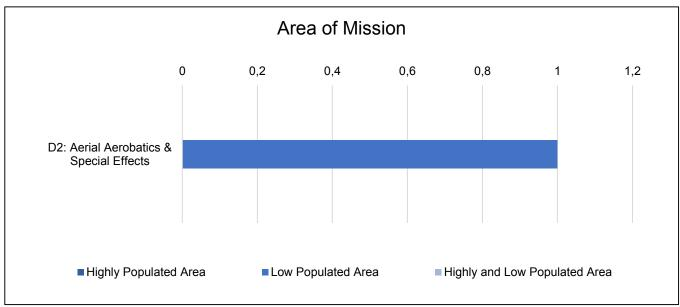


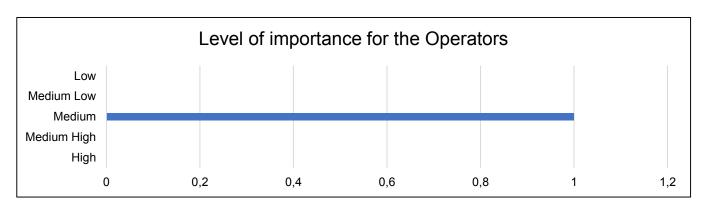


Current Operations 3/4 C14: Miscellaneous - Air Show / Racing







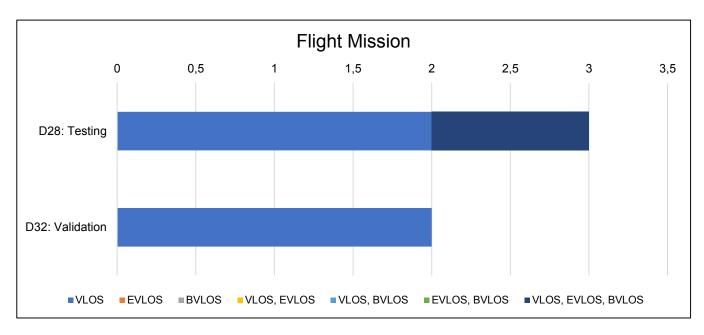


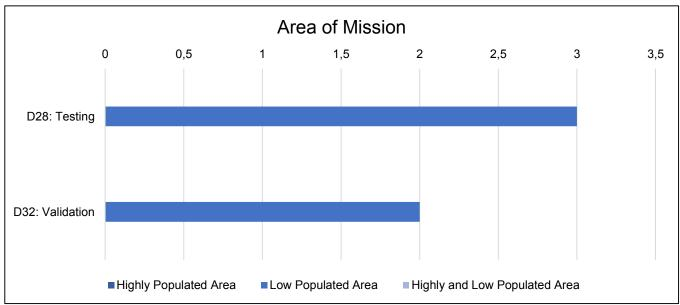


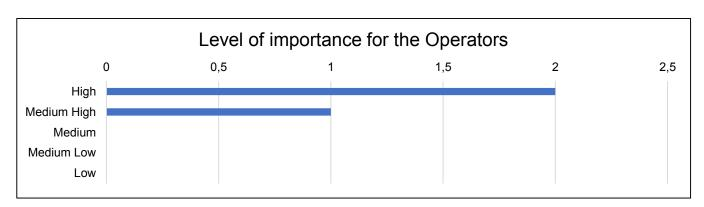


Current Operations 1/4 C15: Demonstration







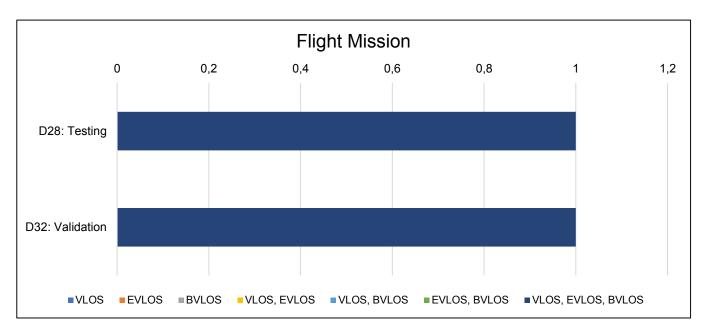


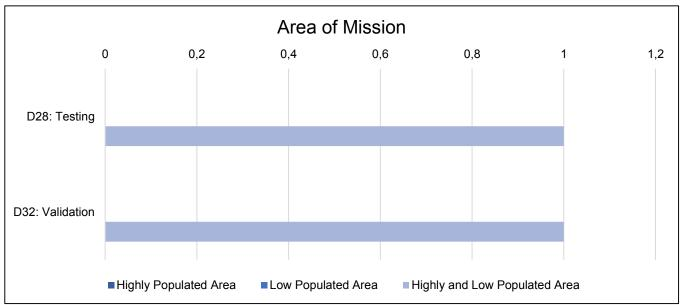


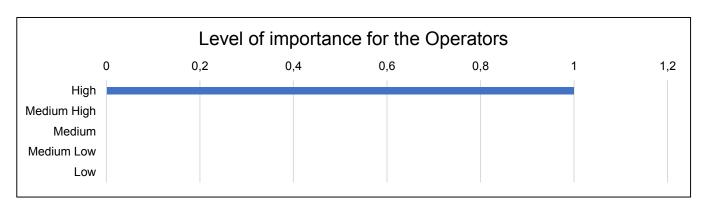


Current Operations 2/4 C15: Demonstration







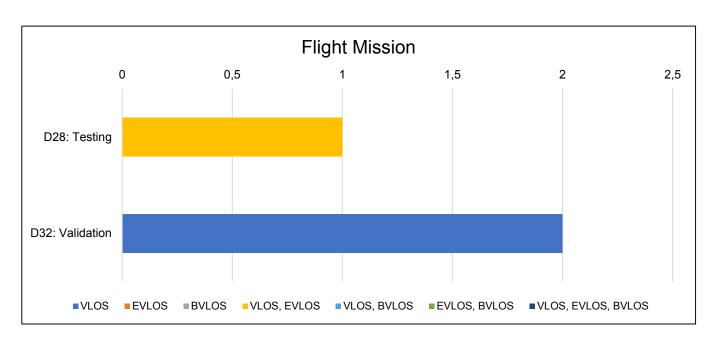


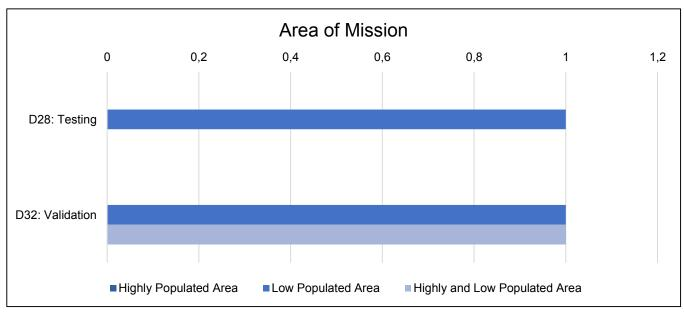


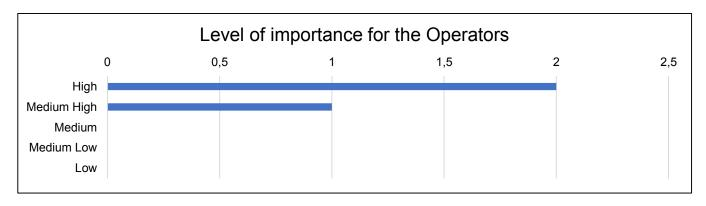


Current Operations 3/4 C15: Demonstration

OPS RISK





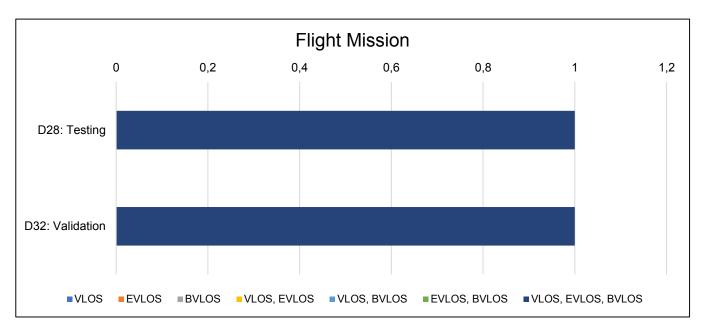


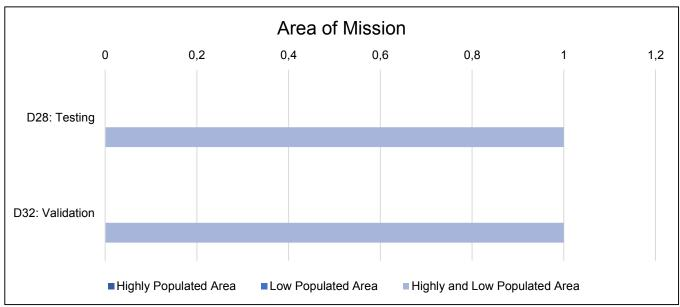


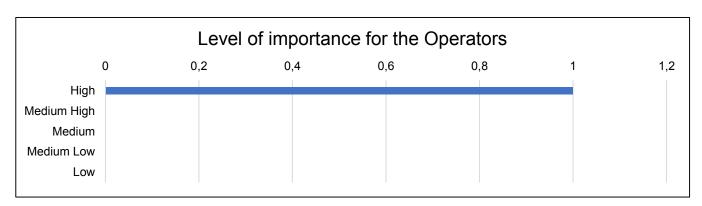


Current Operations 4/4 C15: Demonstration







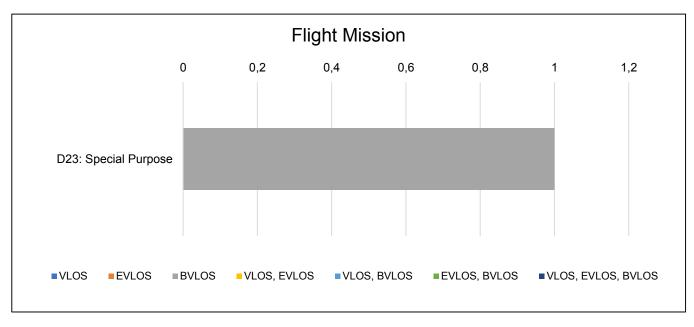


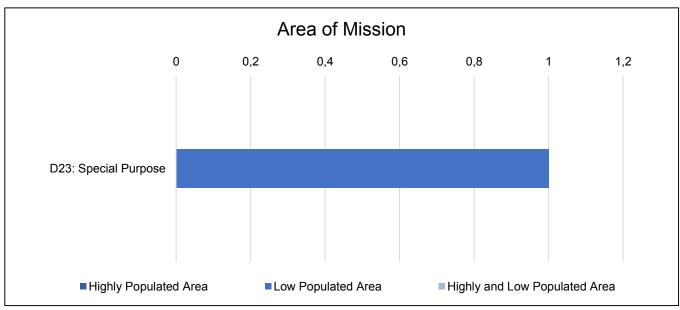


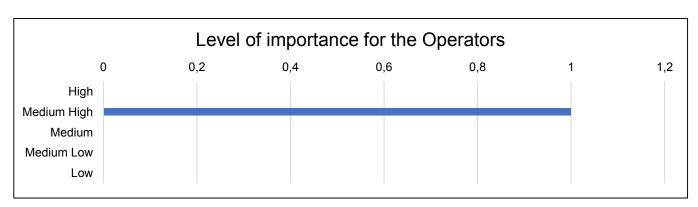


Current Operations 3/4 C16: Miscellaneous - Ferry / Positioning







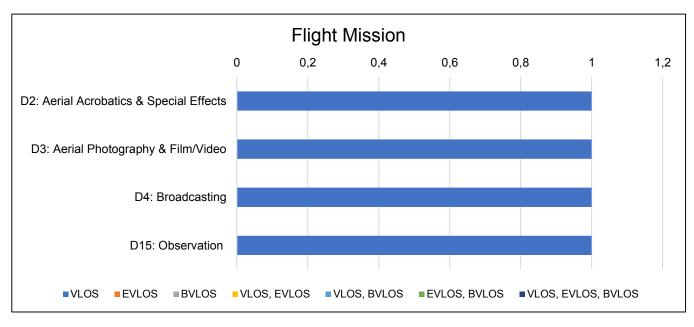


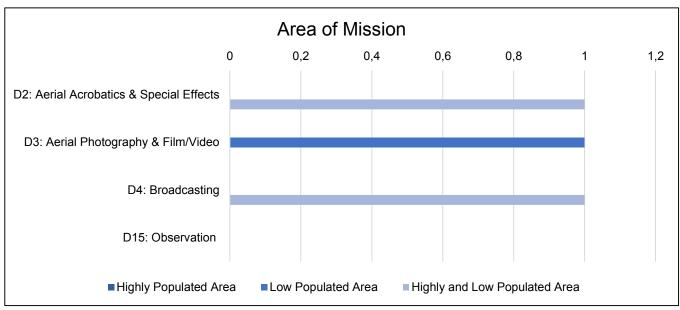


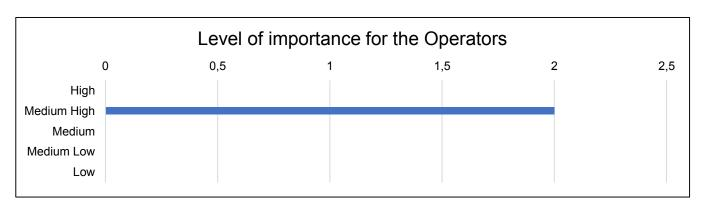


Current Operations 2/4 C17: News Gathering & Broadcasting










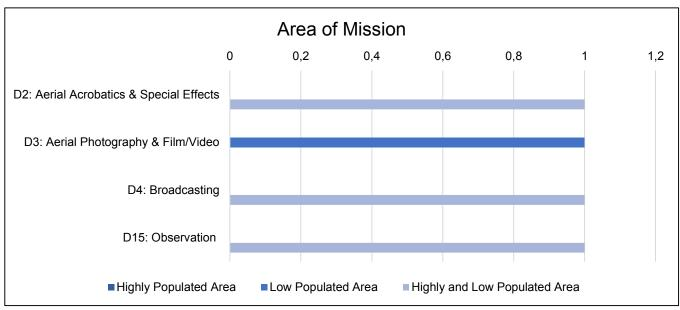


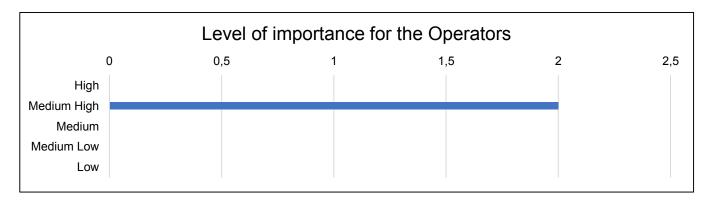


Current Operations 4/4 C17: News Gathering & Broadcasting







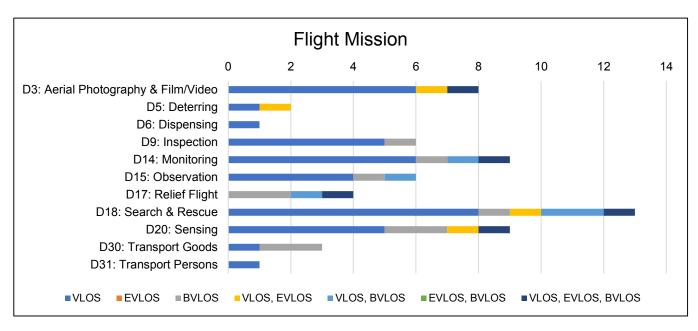


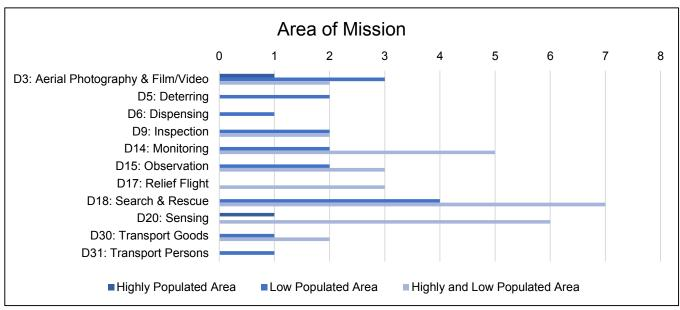


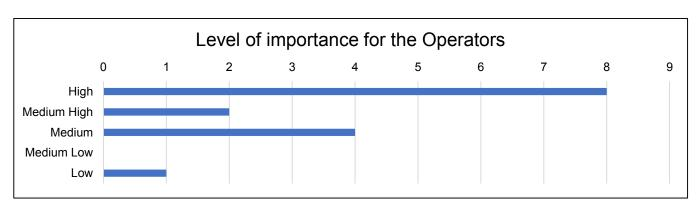


Current Operations 1/4 C19: Public Services & Safety







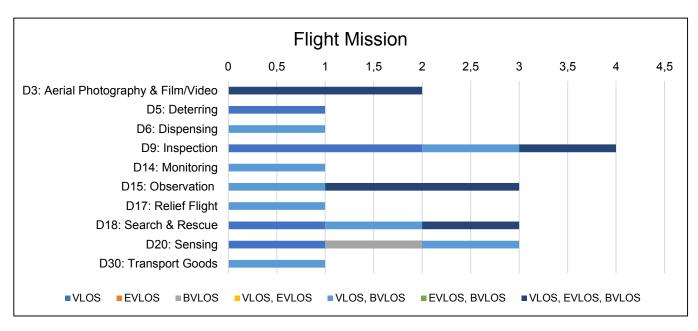


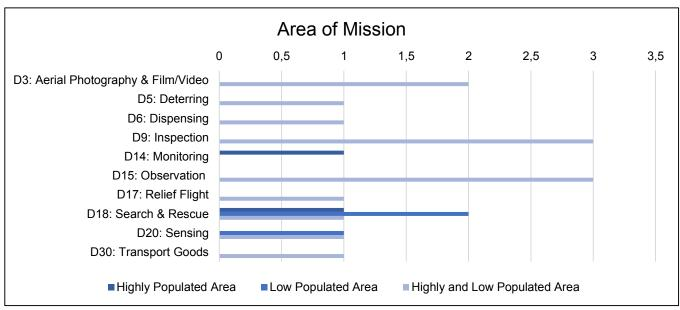


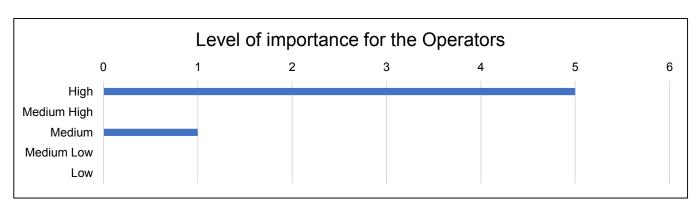


Current Operations 2/4 C19: Public Services & Safety







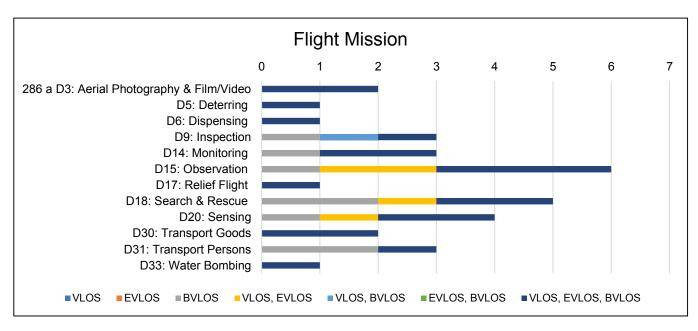


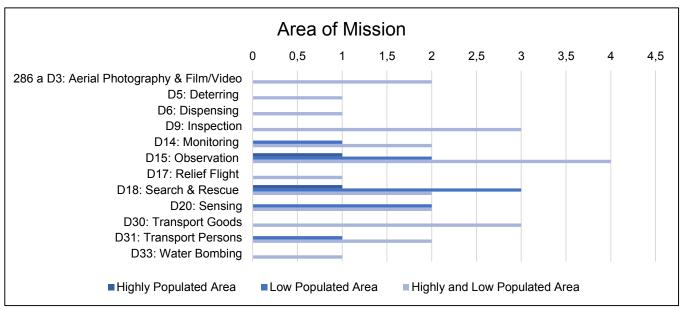


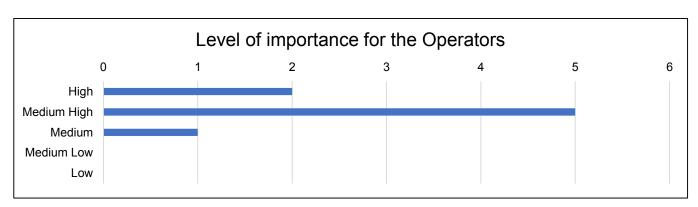


Current Operations 3/4 C19: Public Services & Safety







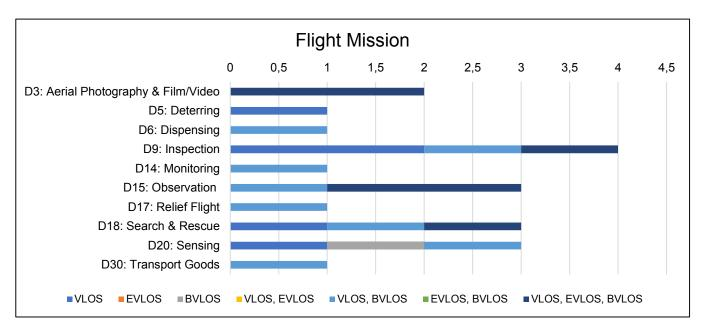


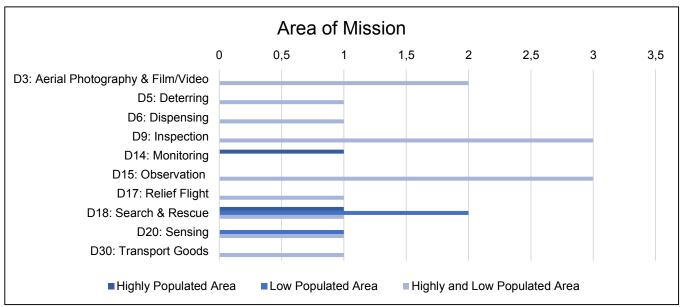


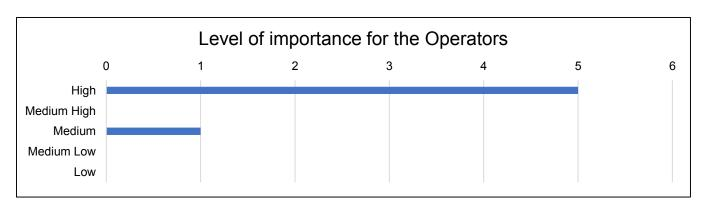


Current Operations 4/4 C19: Public Services & Safety







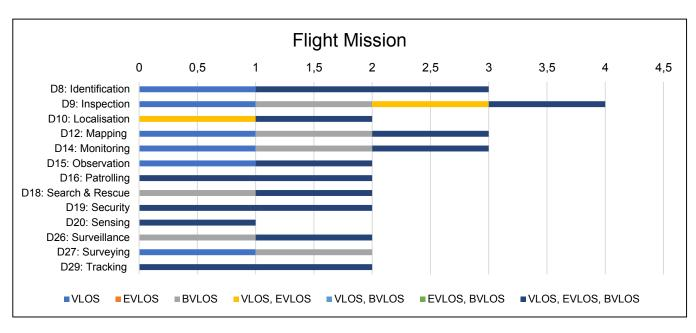




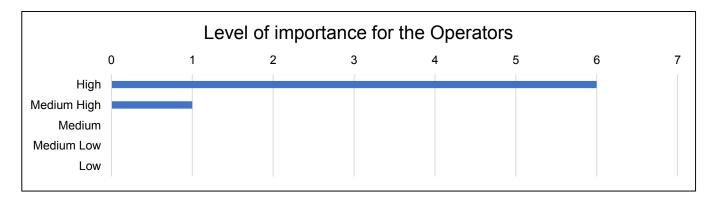


Current Operations 1/4 C20: Security &Law Enforcement







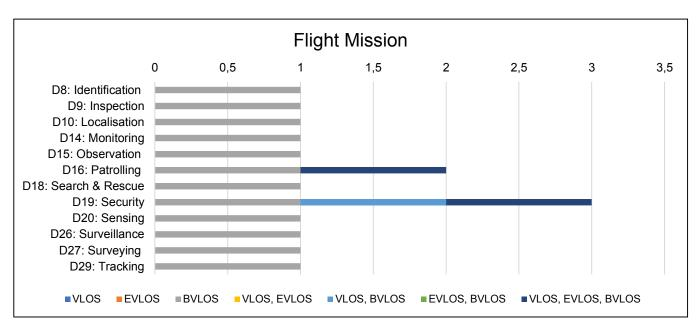


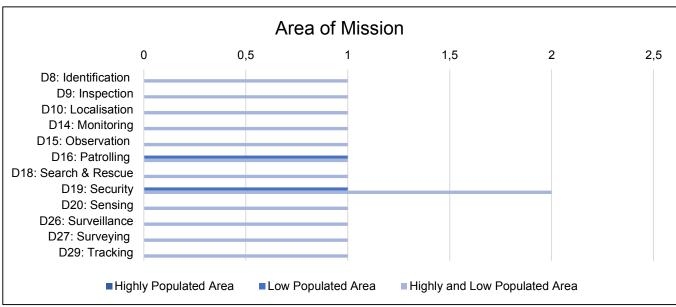


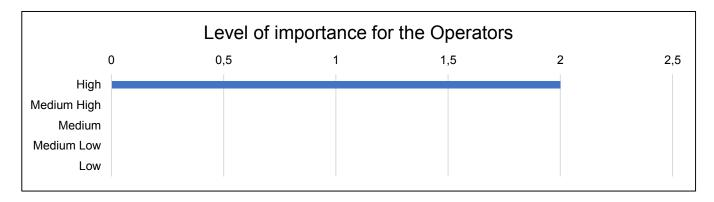


Current Operations 2/4 C20: Security &Law Enforcement







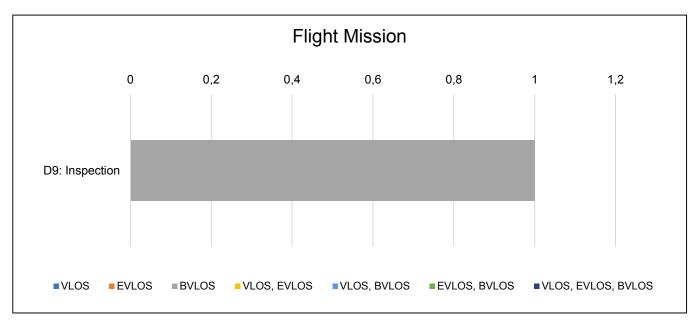


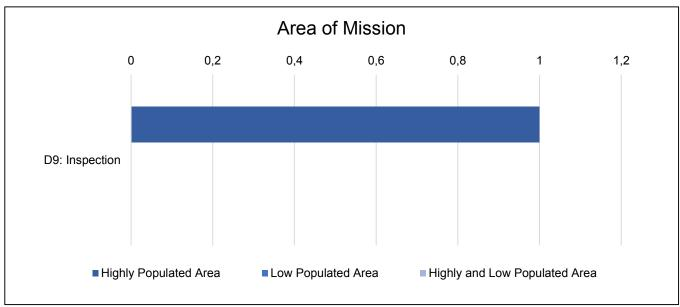





Current Operations 3/4 C20: Security &Law Enforcement







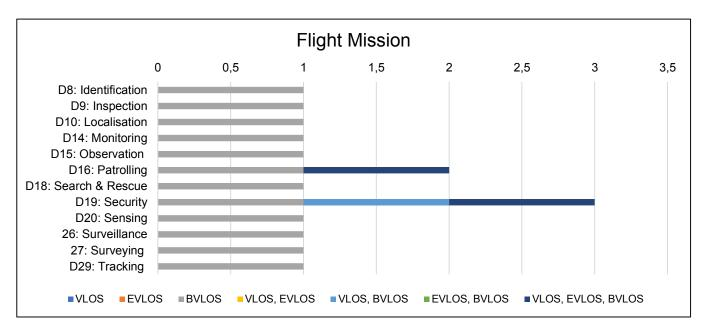


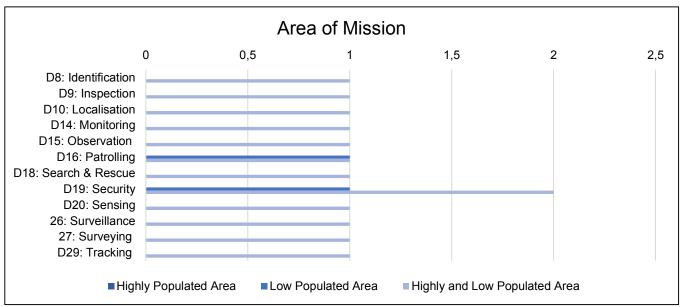


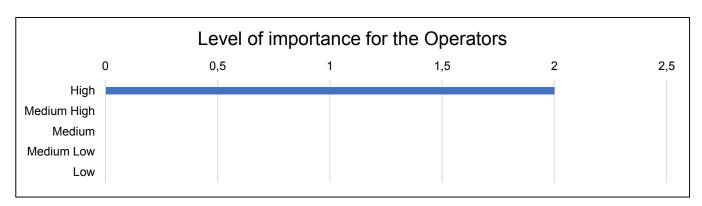


Current Operations 4/4 C20: Security &Law Enforcement







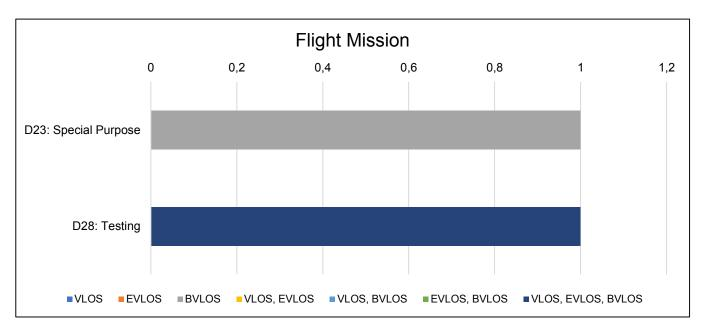


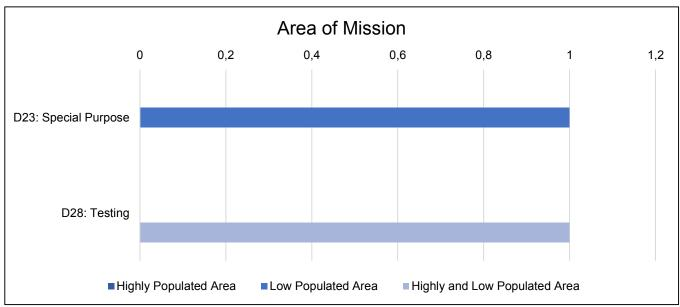


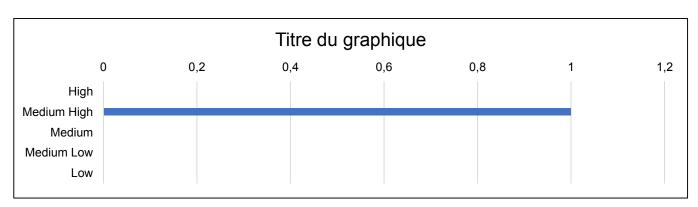


Current Operations 2/4 C21: Remote Operations - Non-Sensing













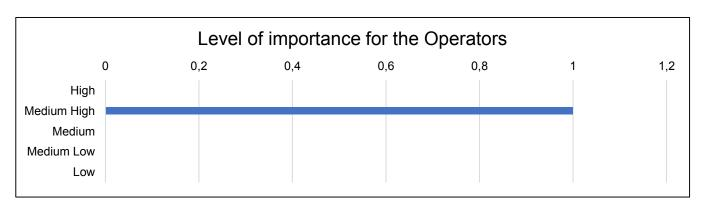


Current Operations 4/4 C21: Remote Operations - Non-Sensing







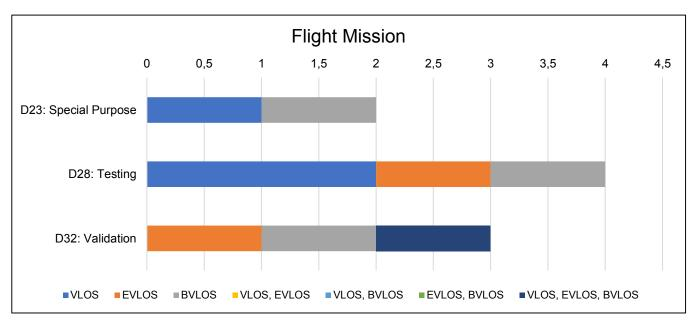


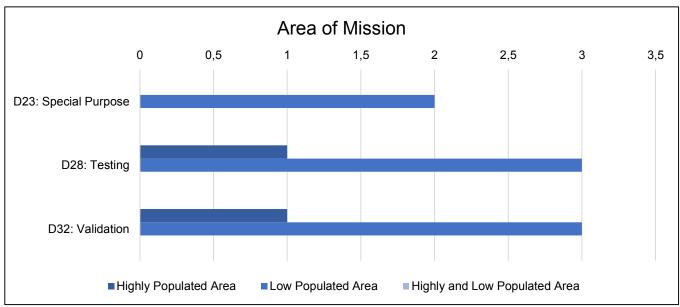


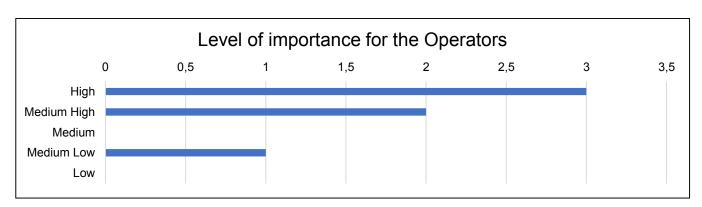


Current Operations 1/4 C22: Remote Operations - Sensing







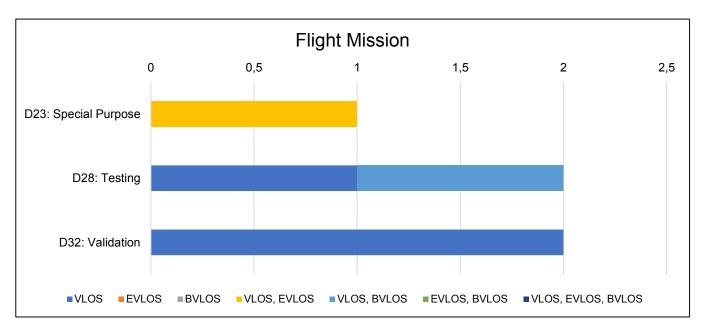


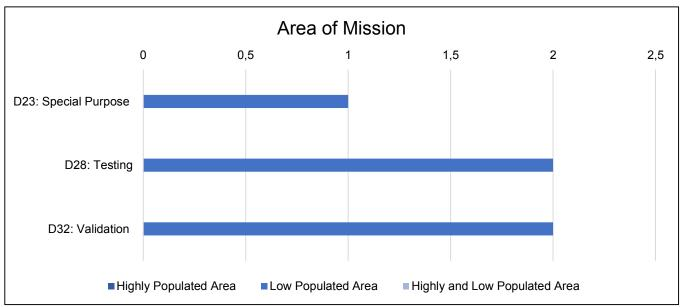


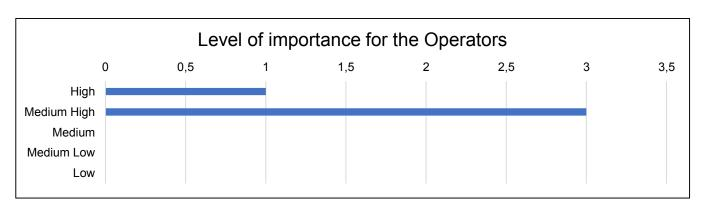


Current Operations 2/4 C22: Remote Operations - Sensing







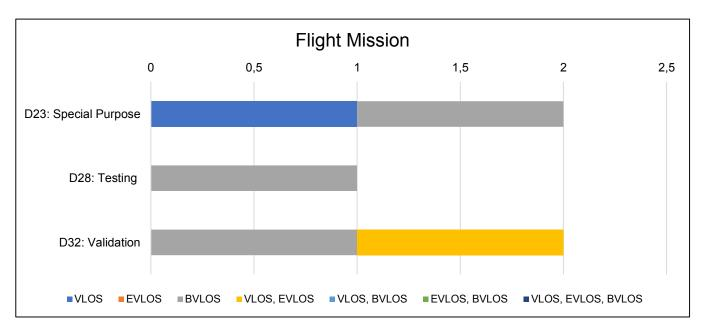


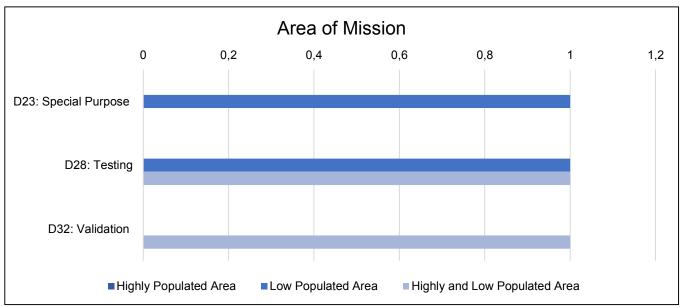


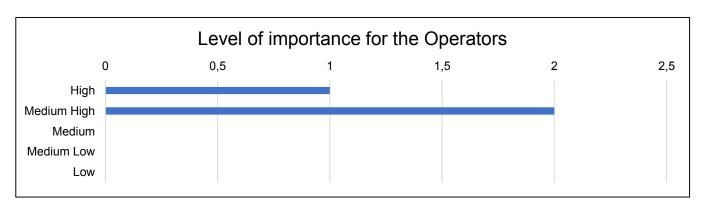


Current Operations 3/4 C22: Remote Operations - Sensing







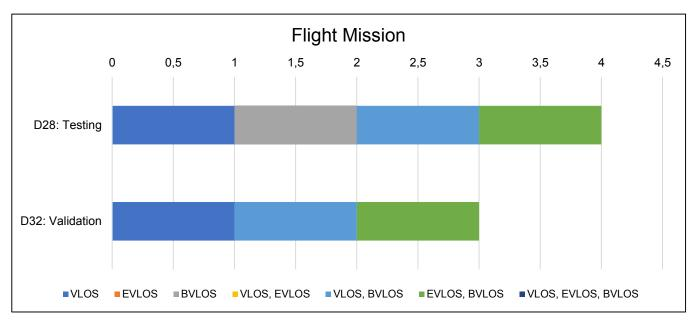


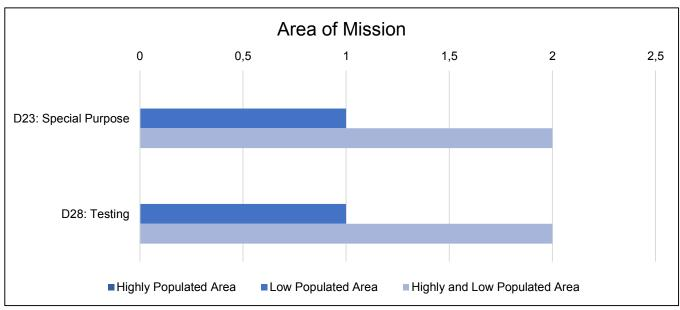


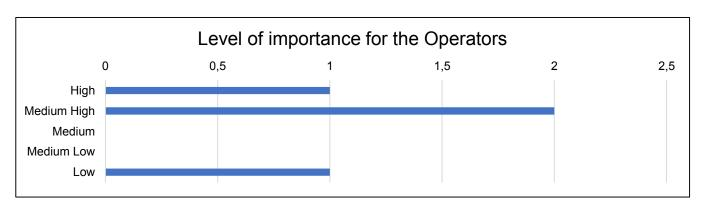


Current Operations 4/4 C22: Remote Operations - Sensing







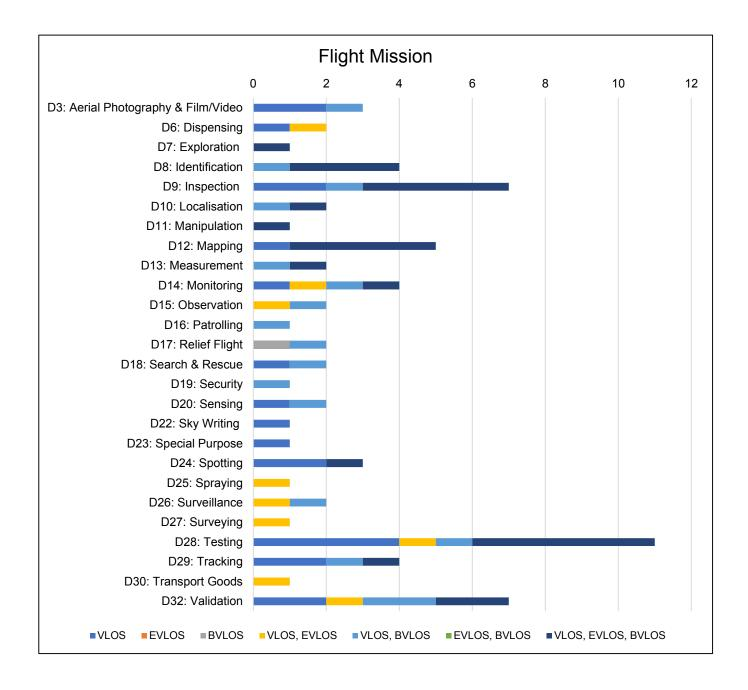






Current Operations 1/4 (1) C23: Testing / Research / Development / Science



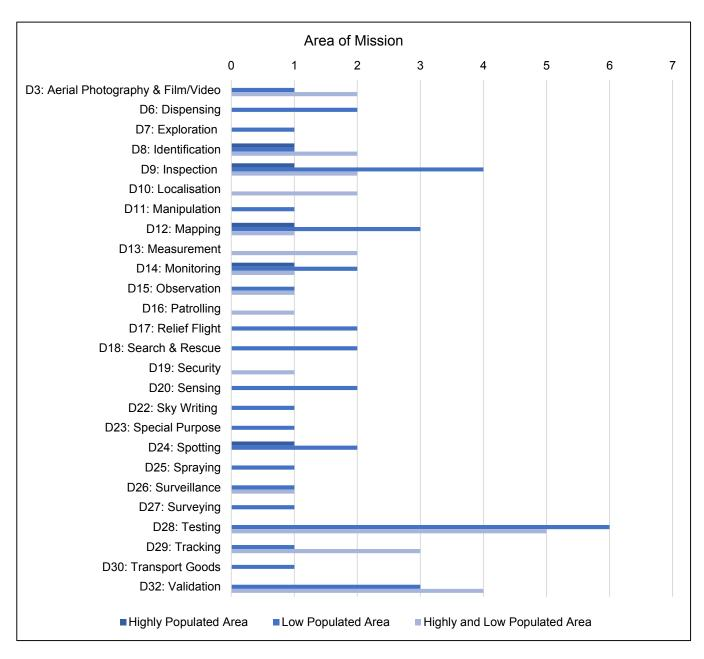


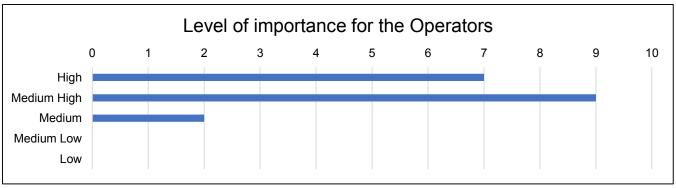




Current Operations 1/4 (2) C23: Testing / Research / Development / Science





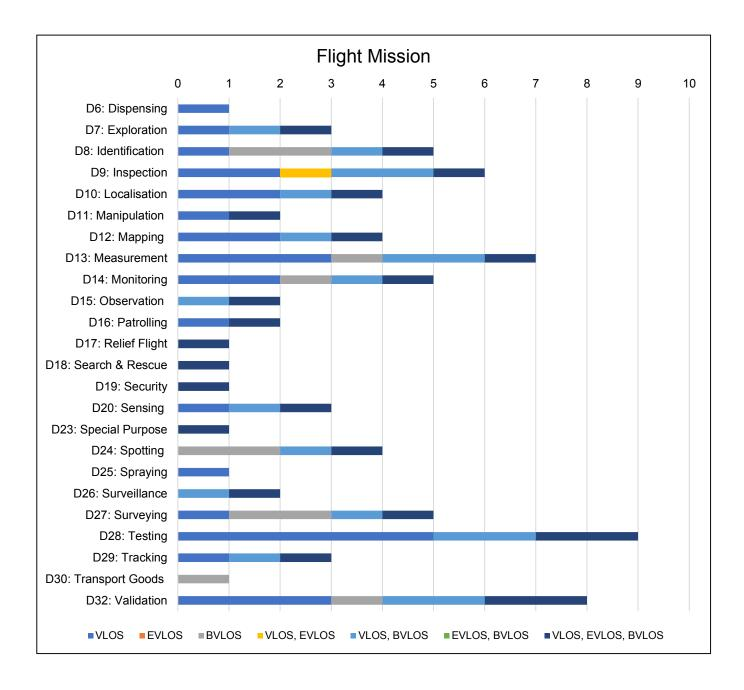






Current Operations 2/4 (1) C23: Testing / Research / Development / Science



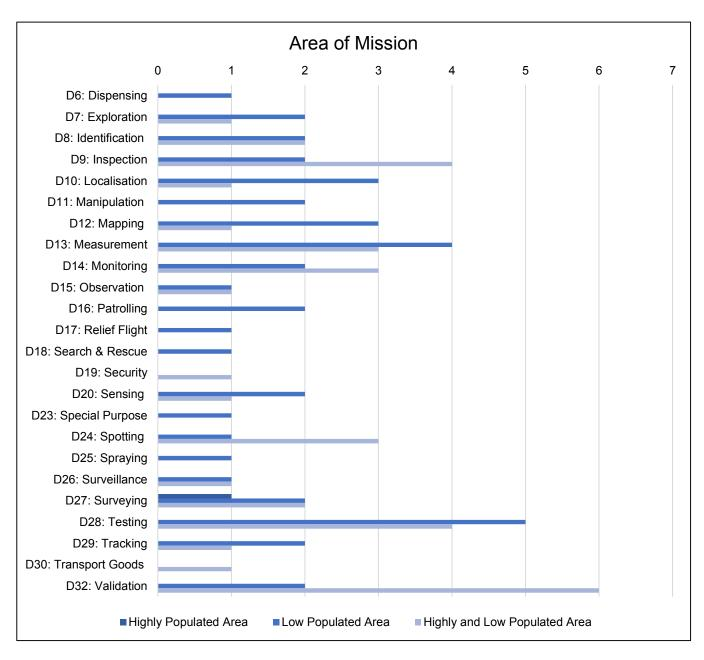


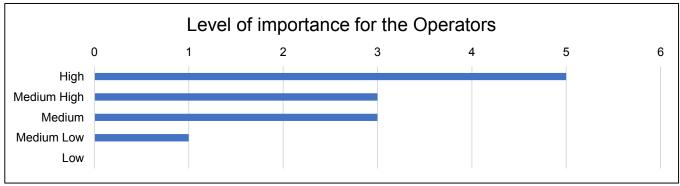




Current Operations 2/4 (2) C23: Testing / Research / Development / Science







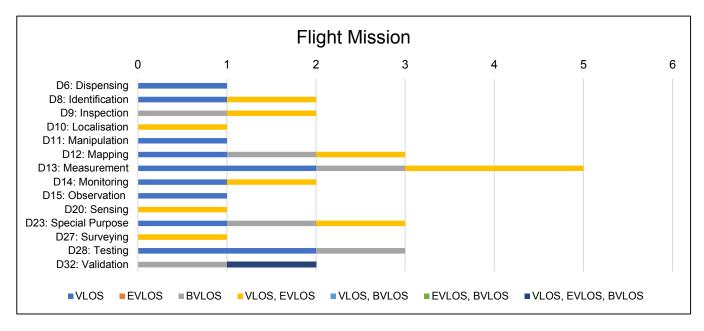


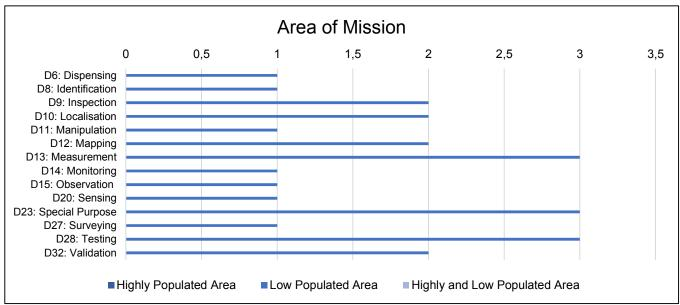


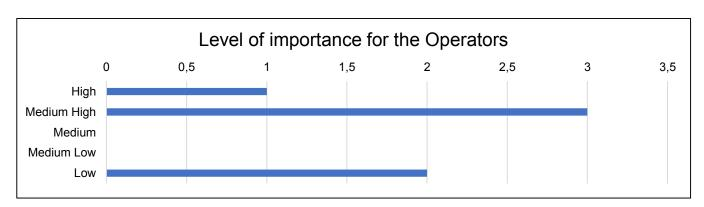
Current Operations 3/4 C23: Testing / Research / Development / Science









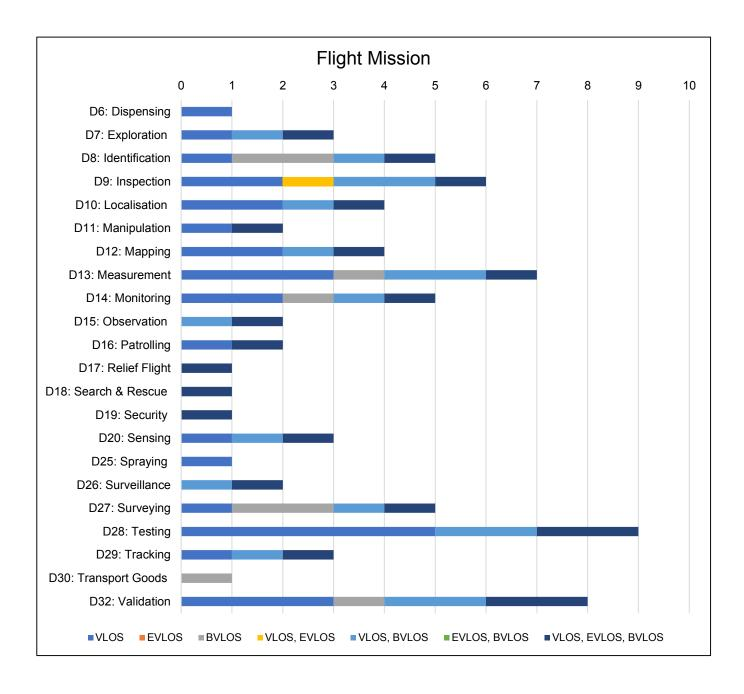






Current Operations 4/4 (1) C23: Testing / Research / Development / Science



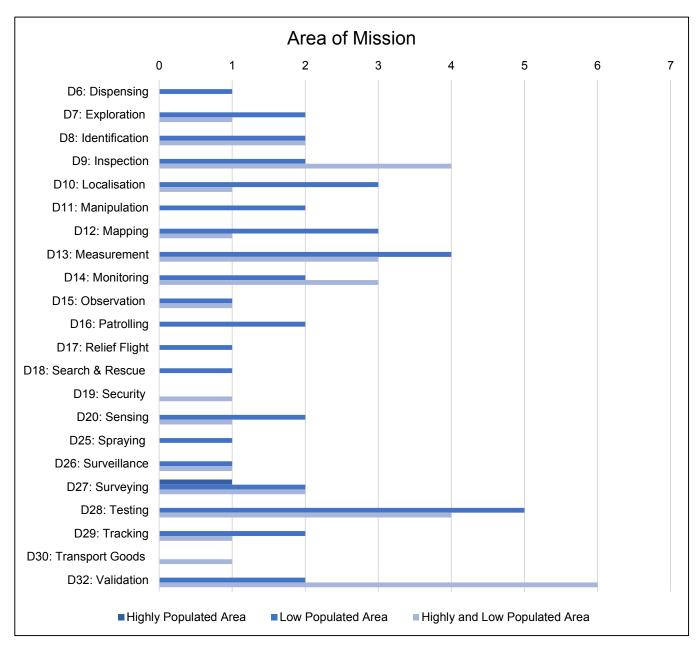


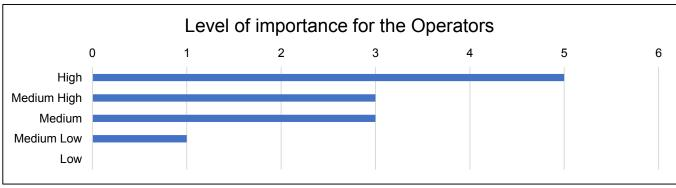




Current Operations 4/4 (2) C23: Testing / Research / Development / Science







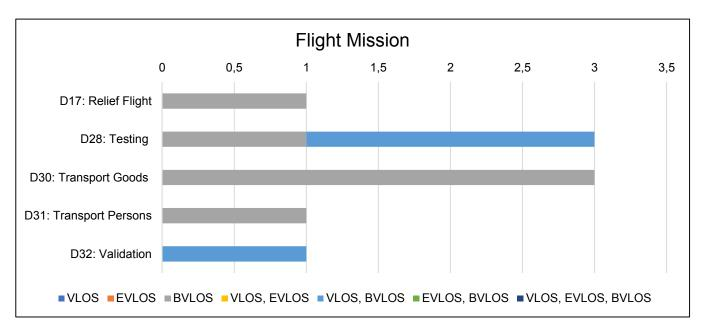


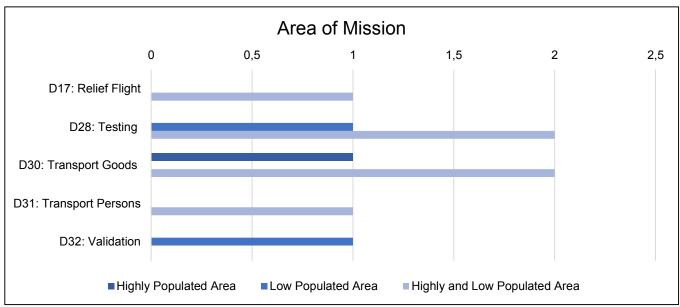


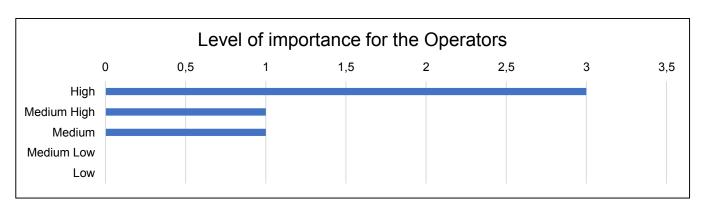
Current Operations 1/4

C24: Transport







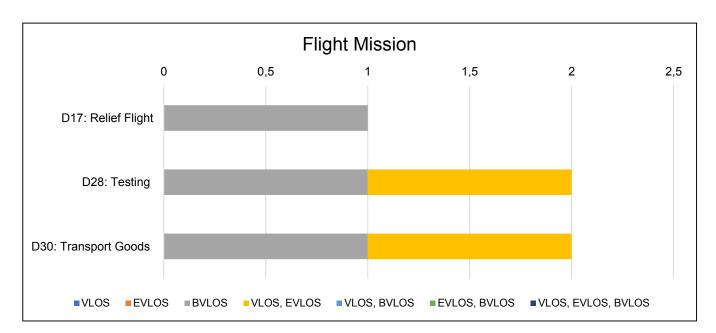


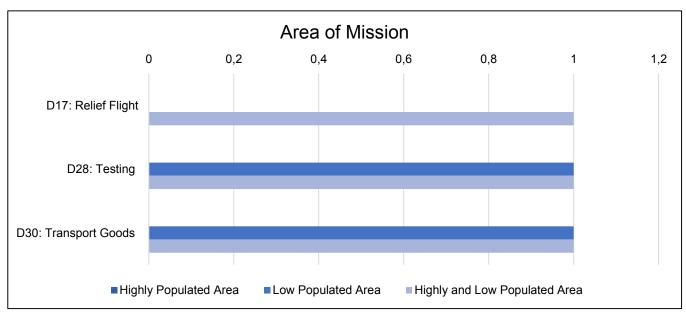


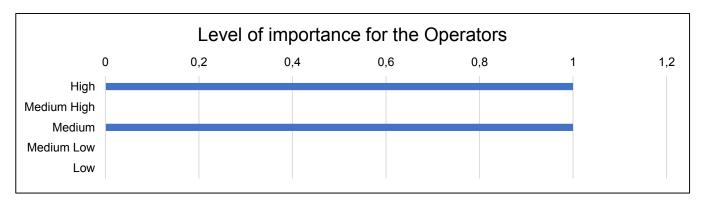


Current Operations 2/4 C24: Transport

OPS RISK







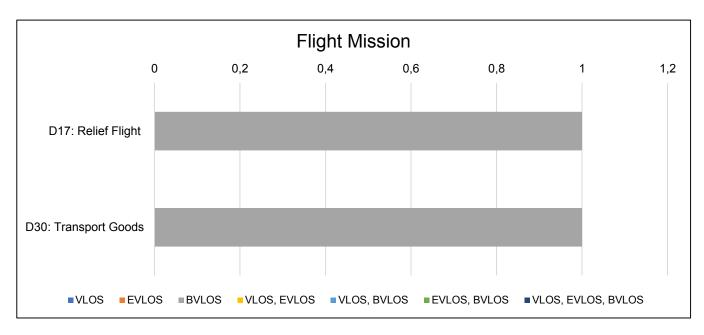


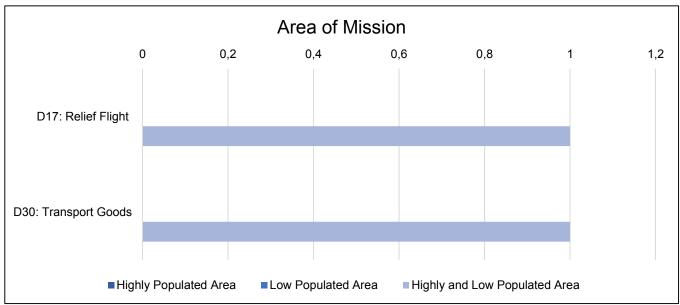


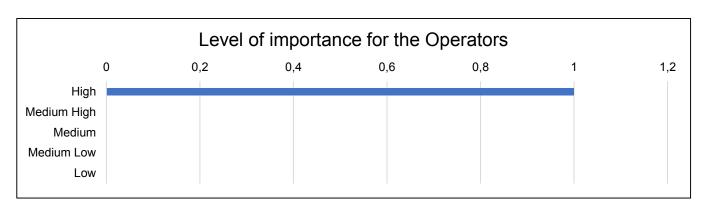
Current Operations 3/4

C24: Transport







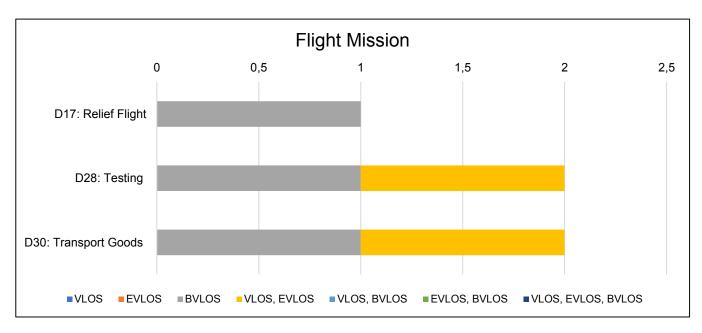


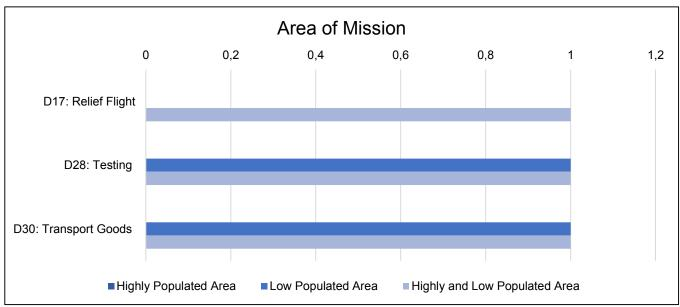





Current Operations 4/4 C24: Transport







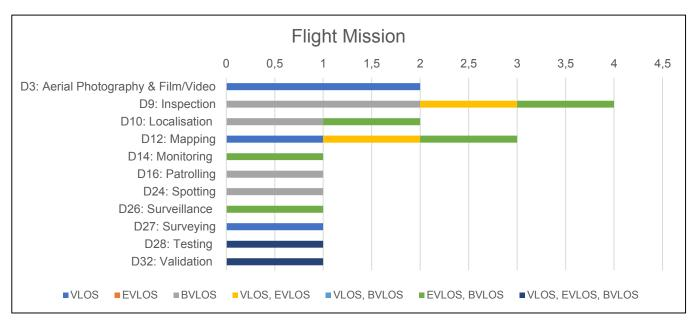


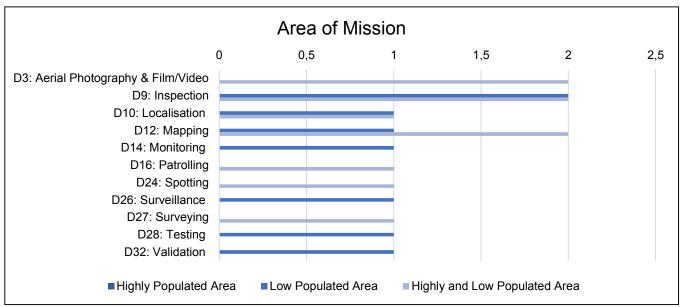


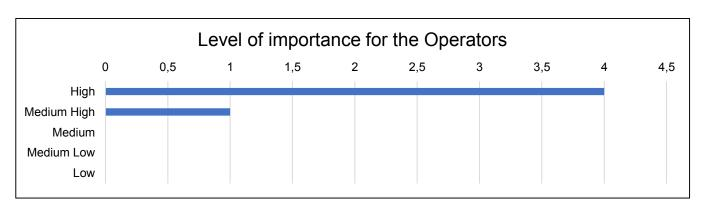


Current Operations 1/4 C25: Utility Companies (Public & Private)







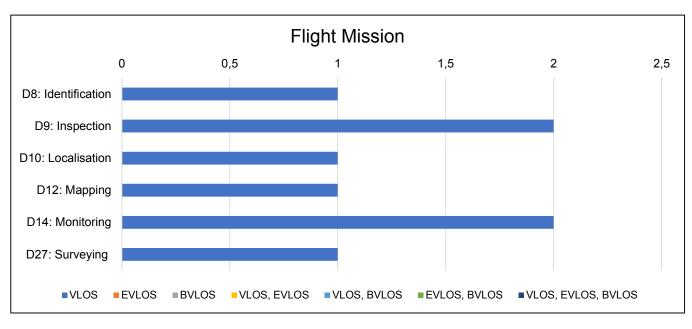


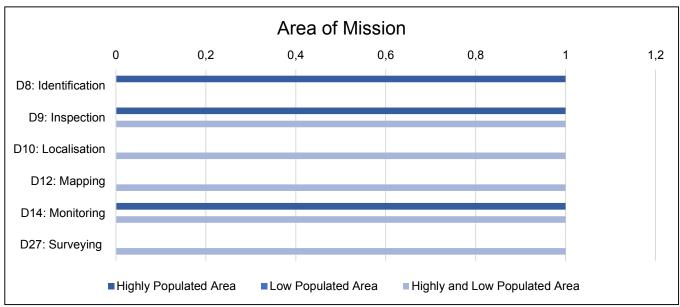


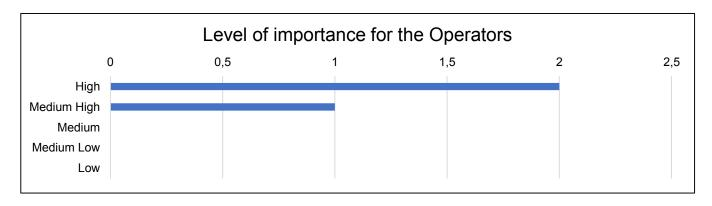


Current Operations 2/4 C25: Utility Companies (Public & Private)







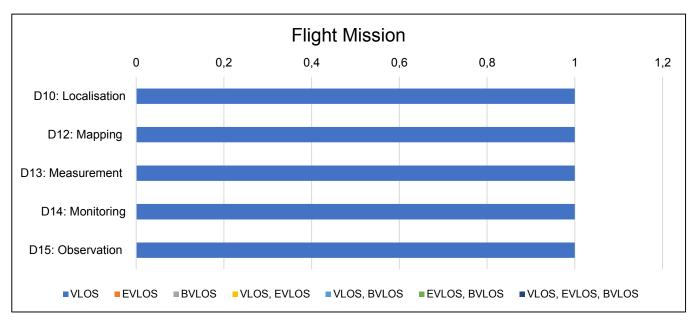


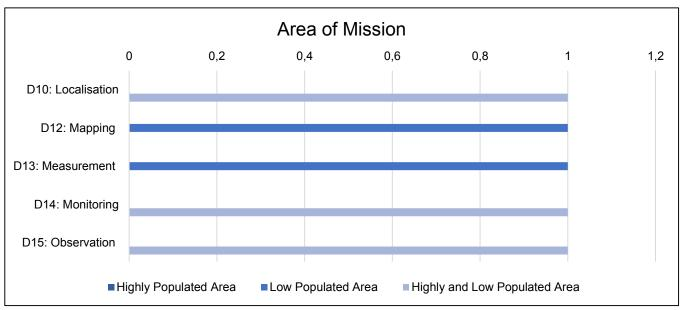


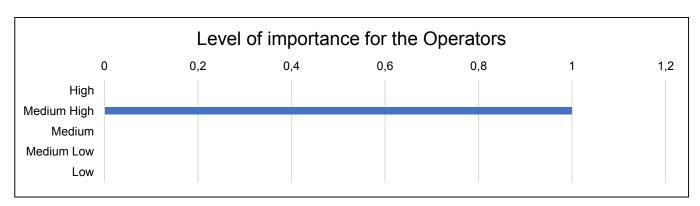


Current Operations 3/4 C25: Utility Companies (Public & Private)







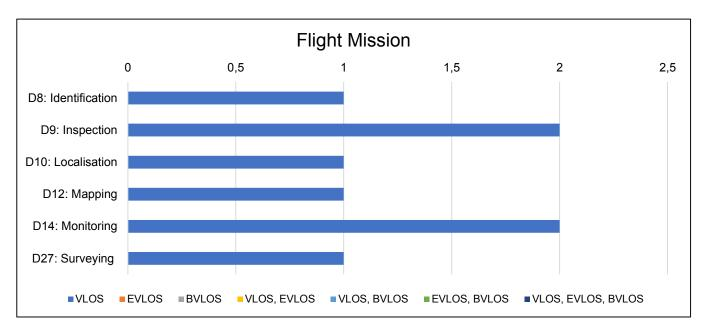


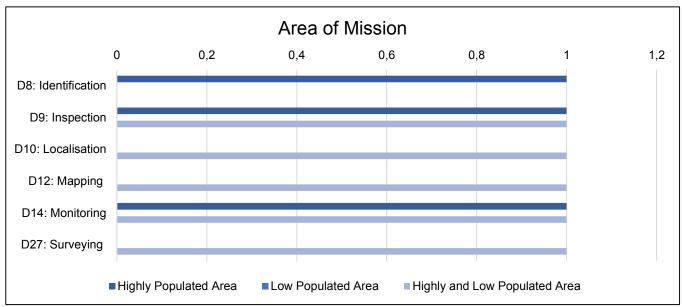


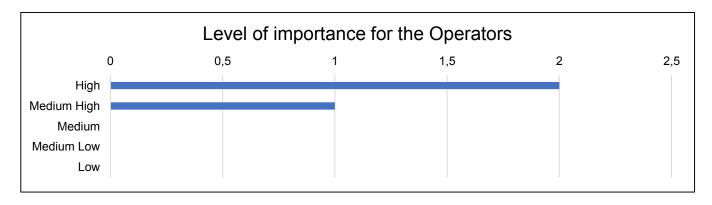


Current Operations 4/4 C25: Utility Companies (Public & Private)















ANNEX

PART 1 – UAS OPS

SECTION 2

NEAR FUTURE (1-2 YEARS)

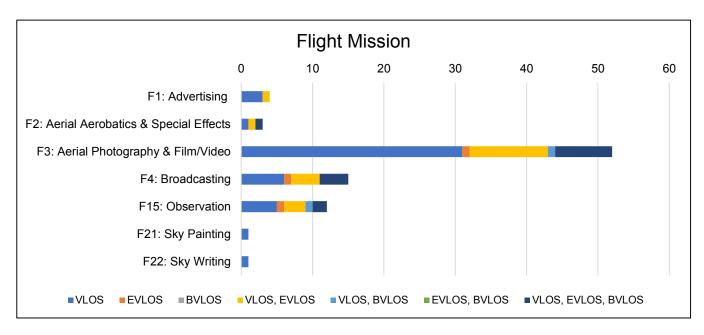
DETAILED RESULTS

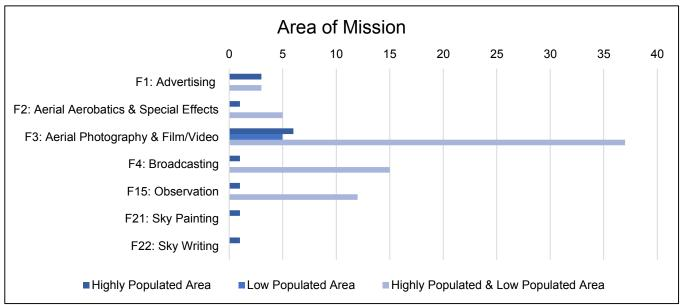


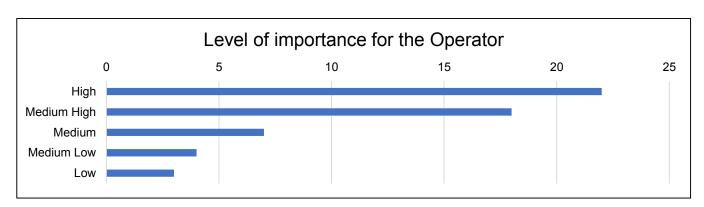
Future Operations 1/4

E1: Aerial Photography, Audio-Visual Production, Advertising









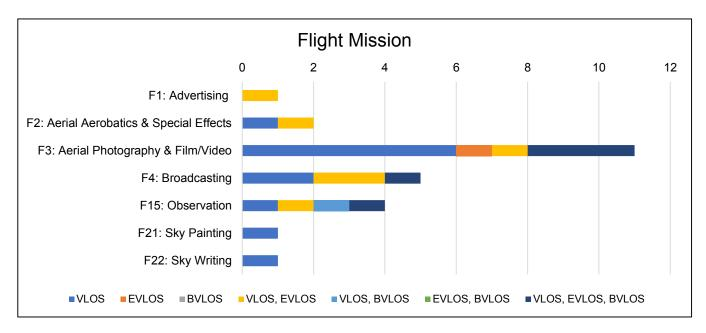


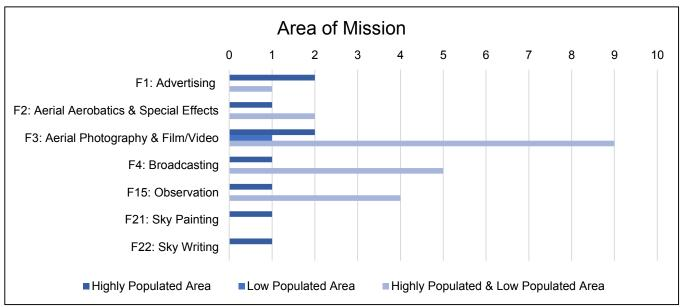


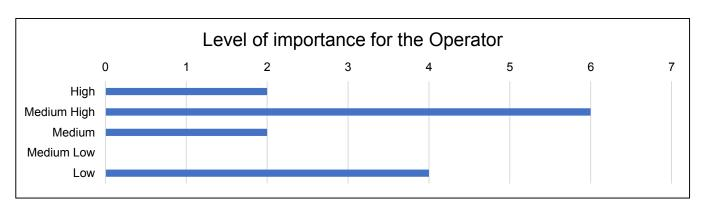
Future Operations 2/4

E1: Aerial Photography, Audio-Visual Production, Advertising









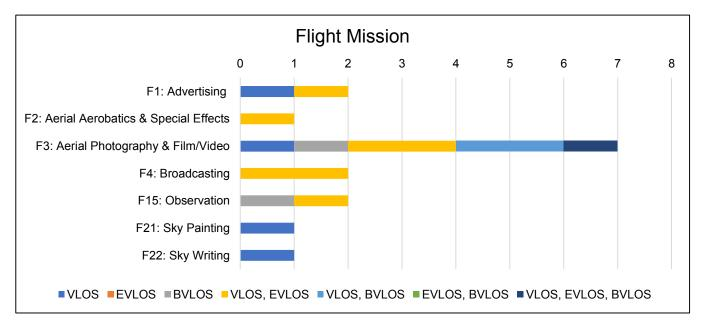


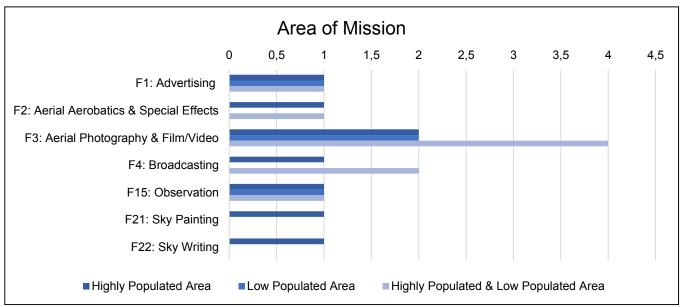


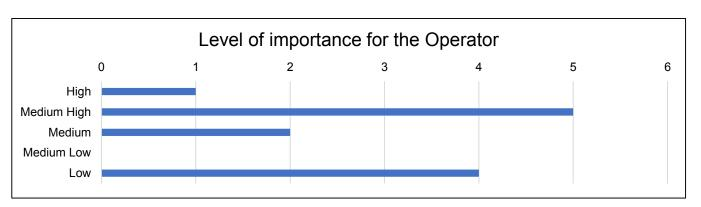
Future Operations 3/4

E1: Aerial Photography, Audio-Visual Production, Advertising









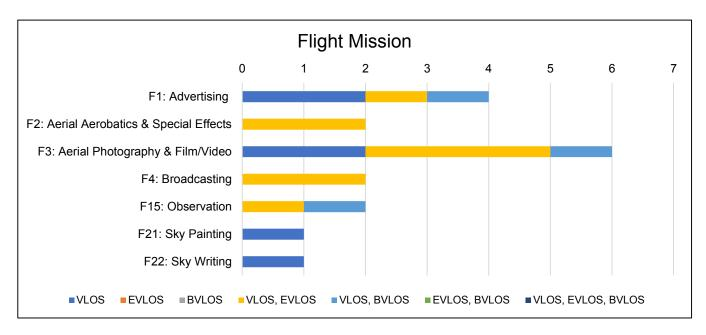


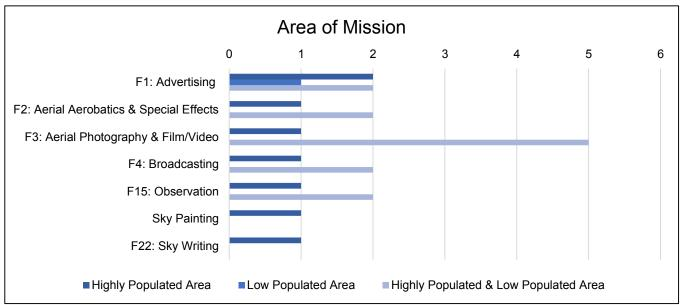


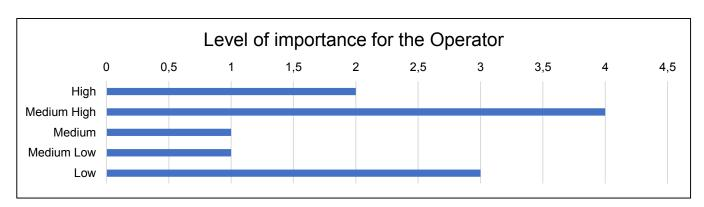
Future Operations 4/4

E1: Aerial Photography, Audio-Visual Production, Advertising







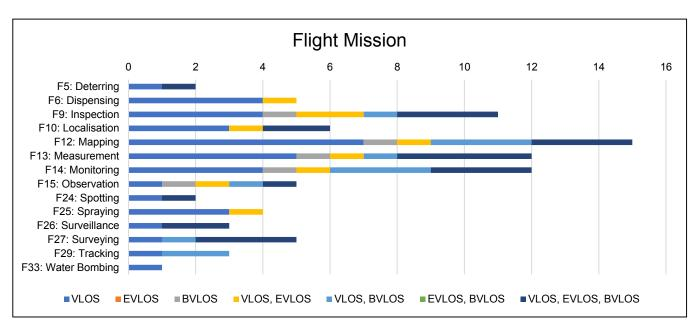


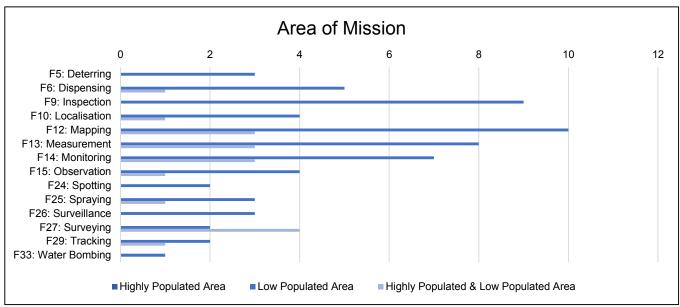


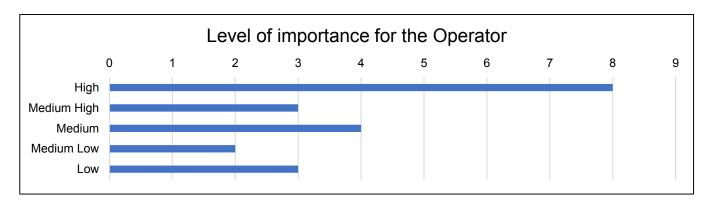


Future Operations 1/4 E2: Agriculture, Fishery/Fish Farming, Forestry







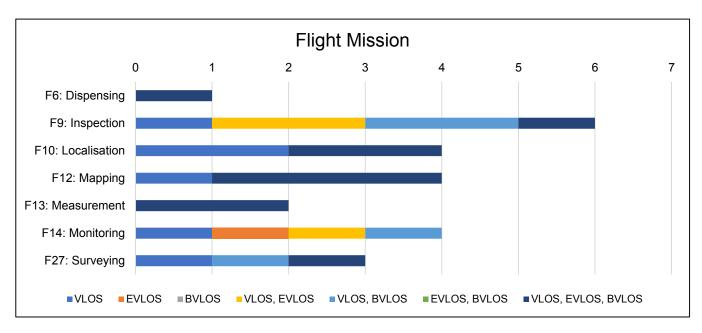


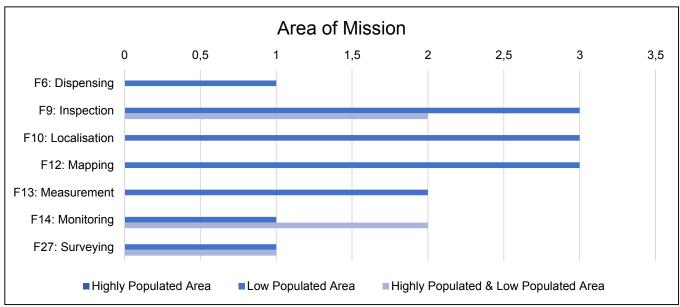


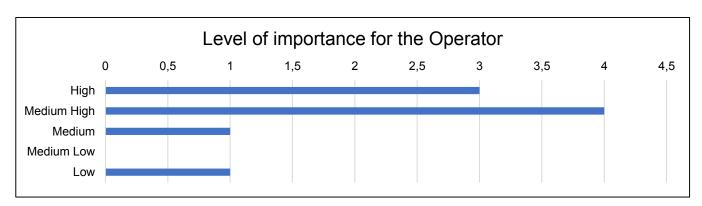


Future Operations 2/4 E2: Agriculture, Fishery/Fish Farming, Forestry







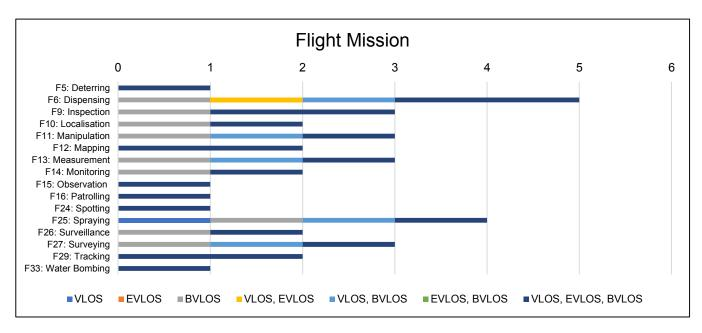


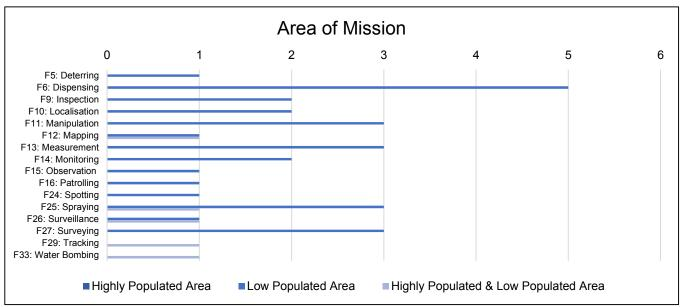


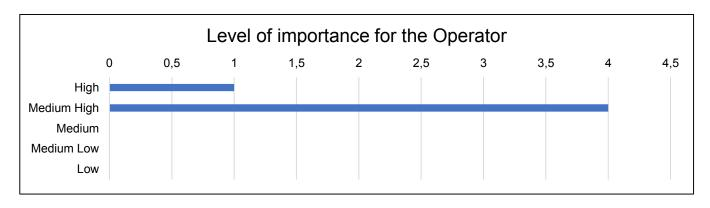


Future Operations 3/4 E2: Agriculture, Fishery/Fish Farming, Forestry







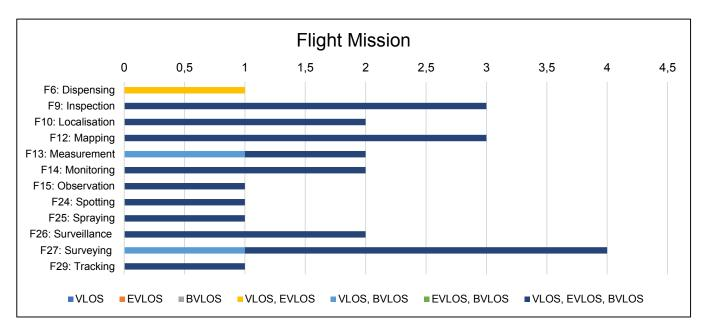


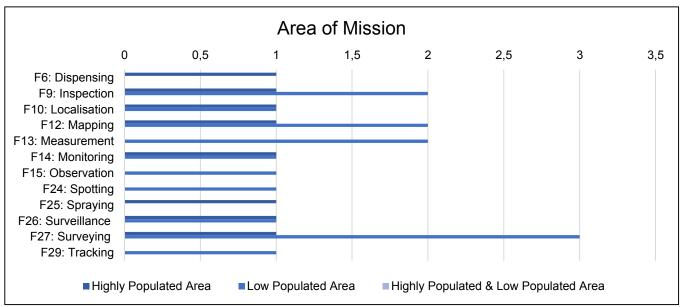


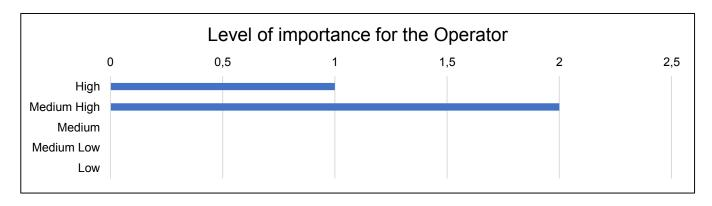


Future Operations 4/4 E2: Agriculture, Fishery/Fish Farming, Forestry







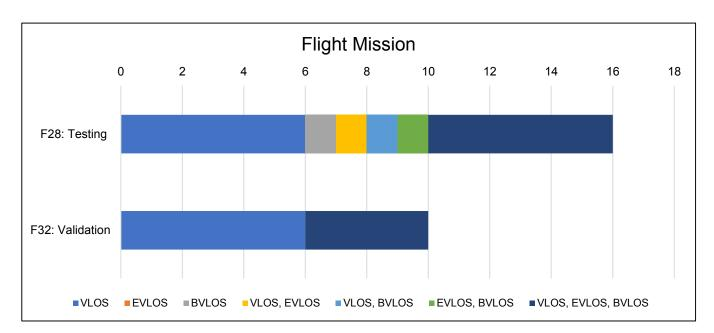


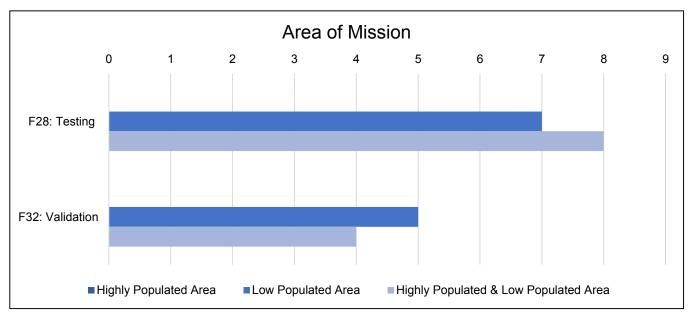


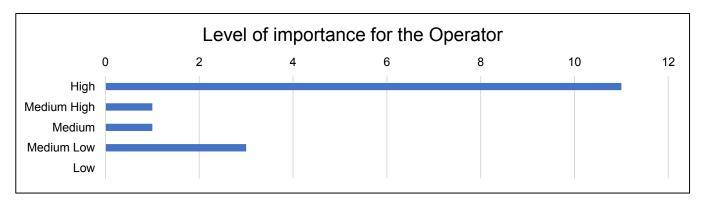


Future Operations 1/4 E3: Aircraft System or Sub-system Production







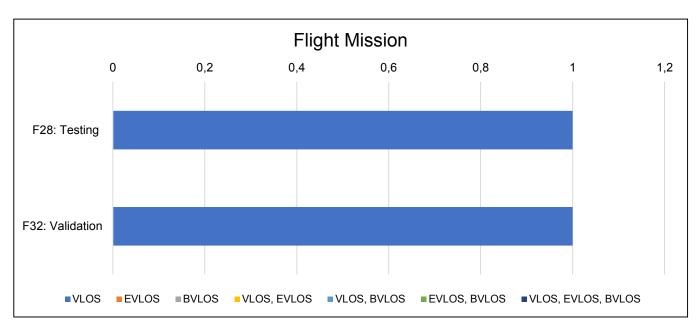


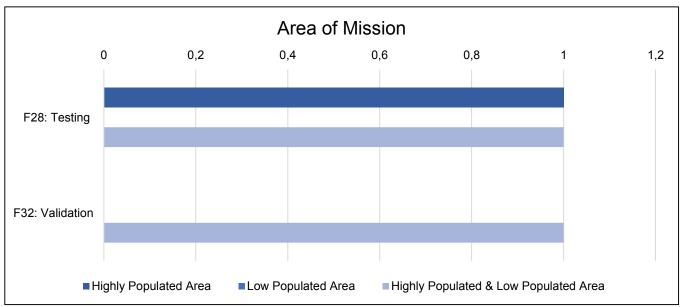


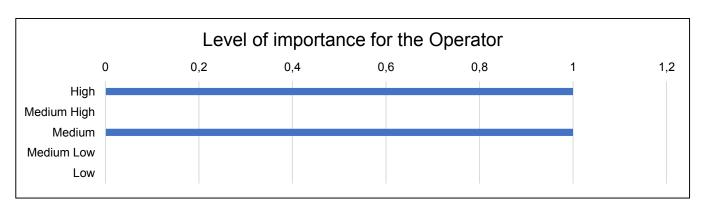


Future Operations 2/4 E3: Aircraft System or Sub-system Production







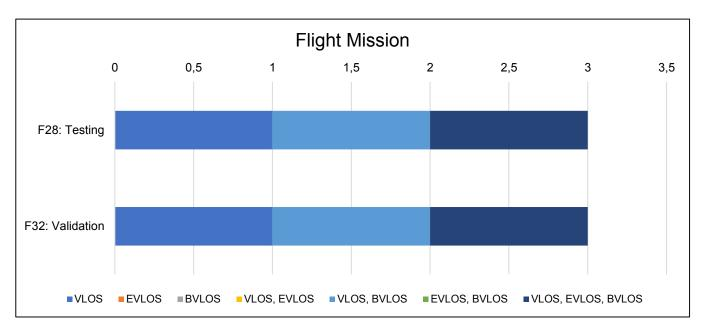


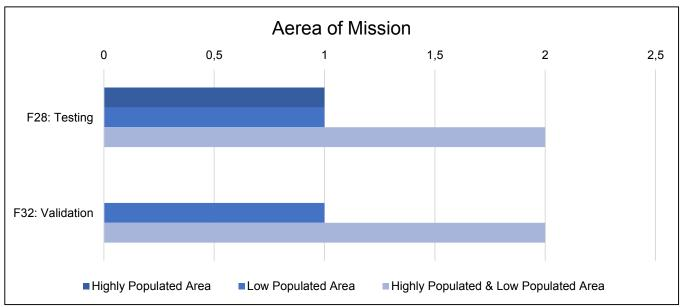


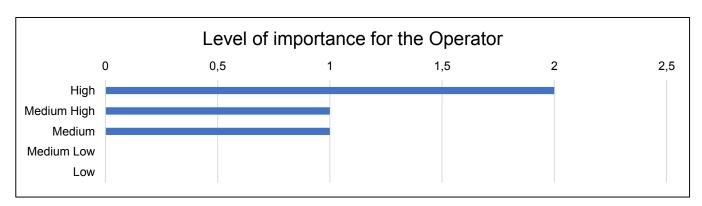


Future Operations 3/4 E3: Aircraft System or Sub-system Production







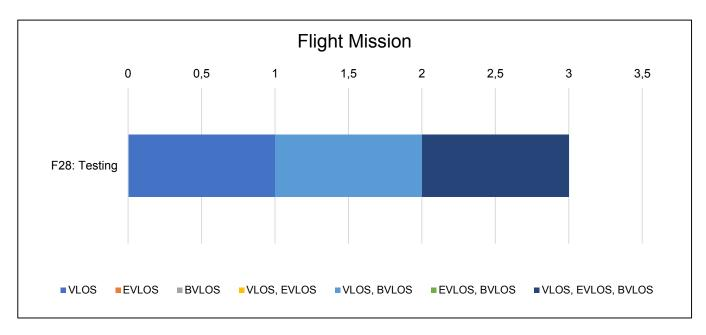


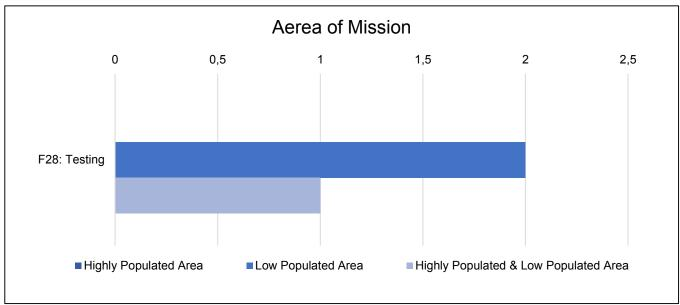


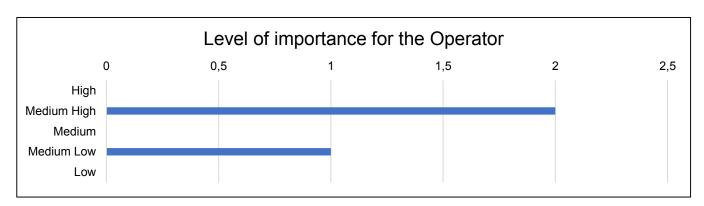


Future Operations 4/4 E3: Aircraft System or Sub-system Production







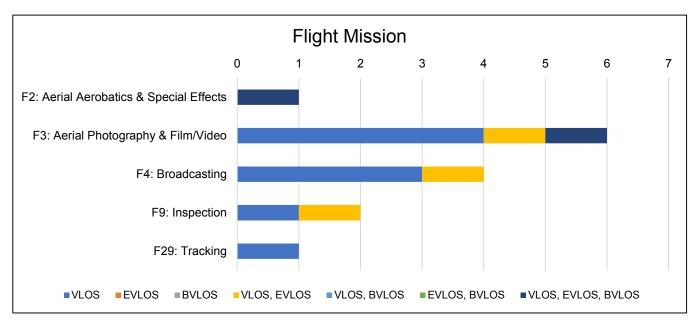


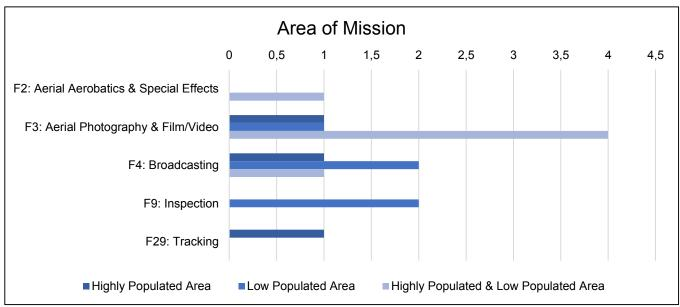


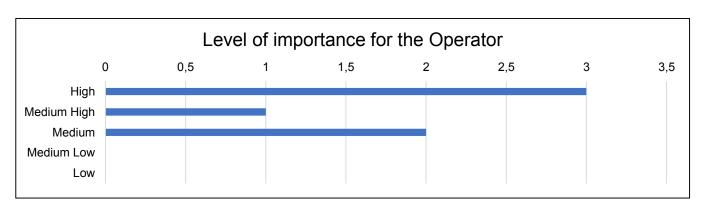


Future Operations 1/4 E4: Cinema &TV Industry







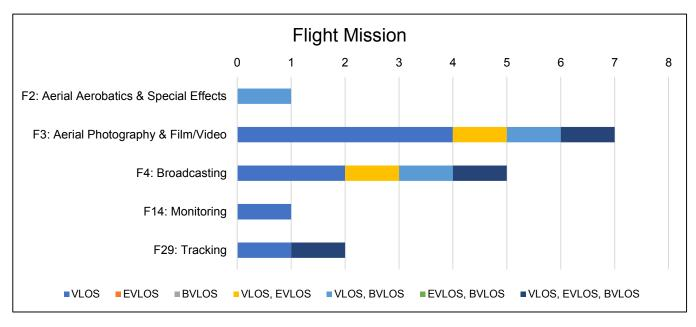


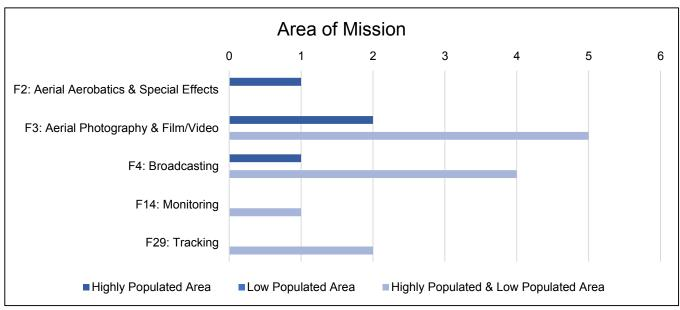


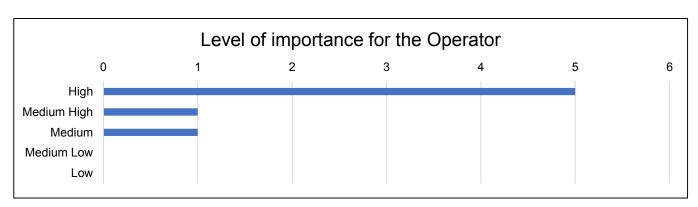


Future Operations 2/4 E4: Cinema &TV Industry







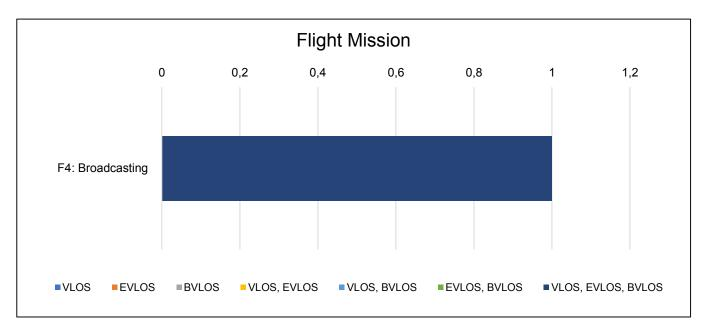


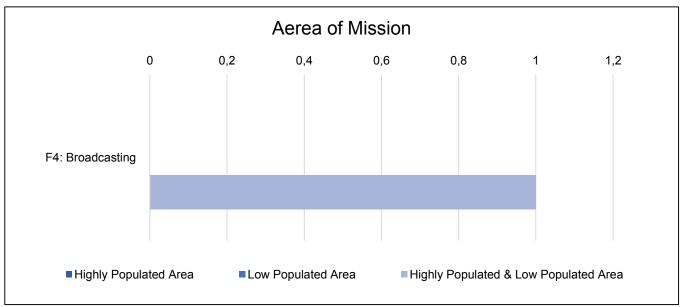


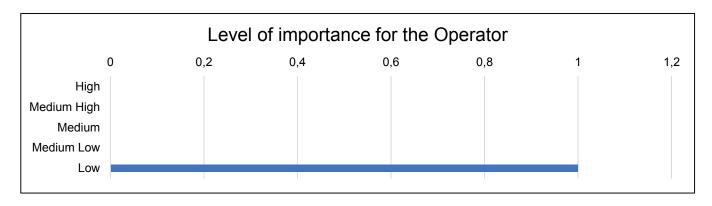


Future Operations 3/4 E4: Cinema &TV Industry







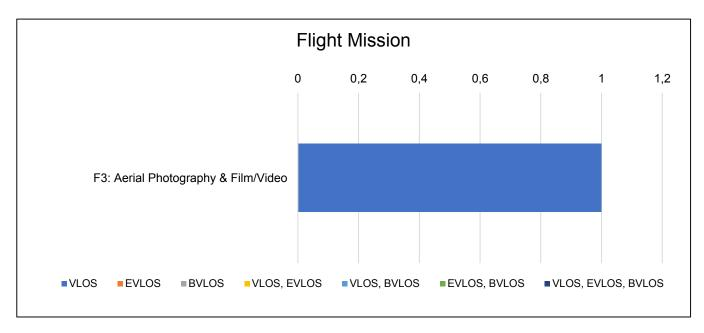


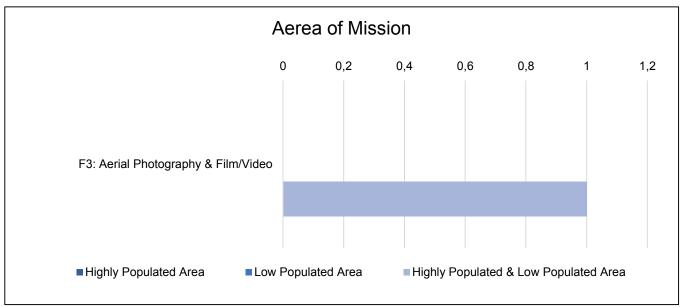


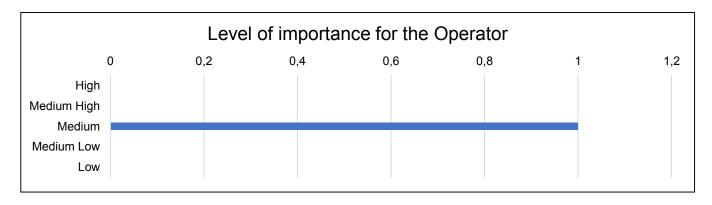


Future Operations 4/4 E4: Cinema &TV Industry







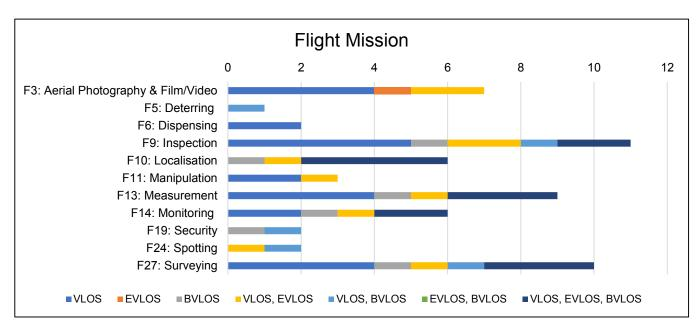


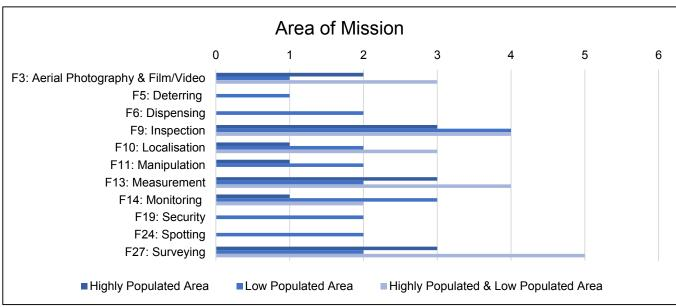


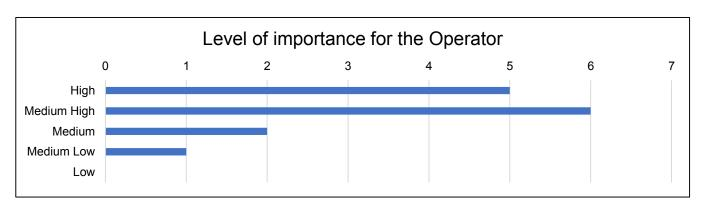


Future Operations 1/4 E5: Construction & Real Estate







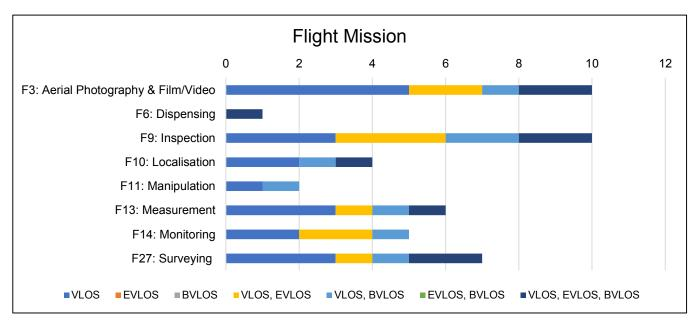


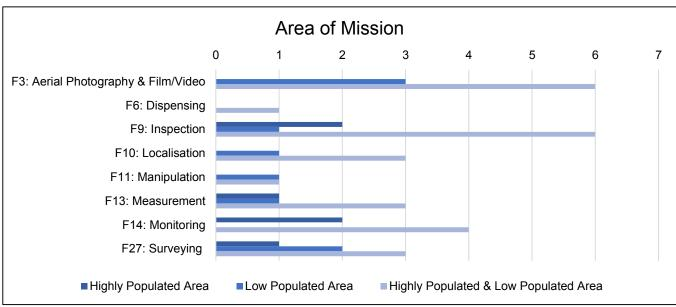


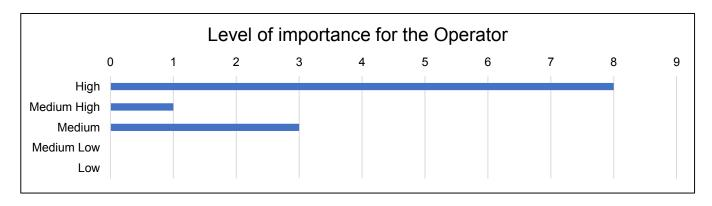


Future Operations 2/4 E5: Construction &Real Estate







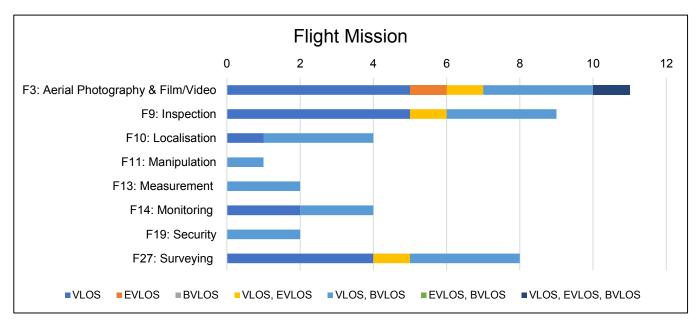


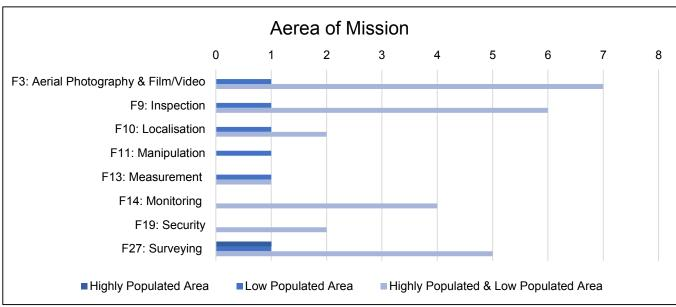


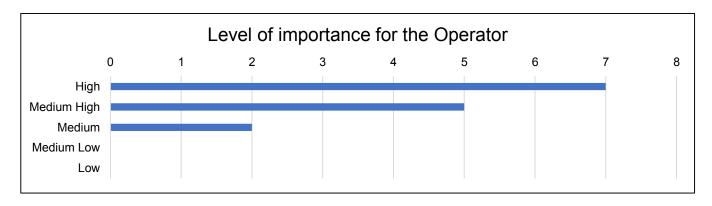


Future Operations 3/4 E5: Construction &Real Estate







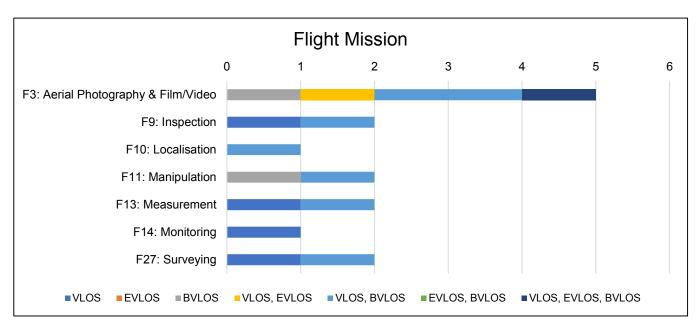


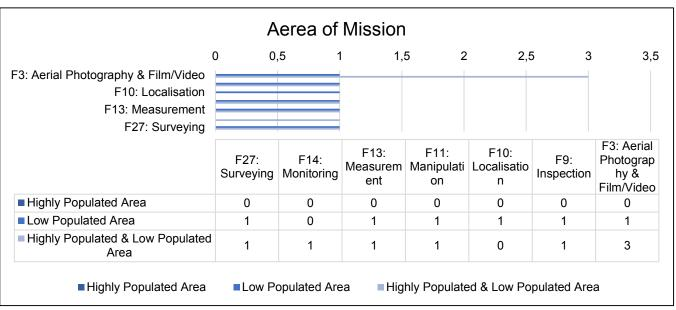


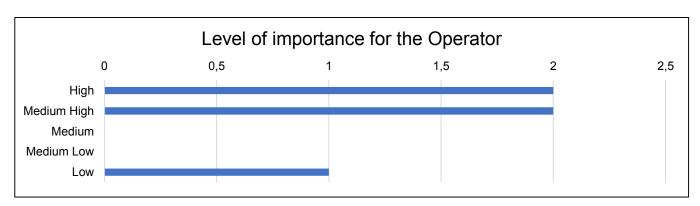


Future Operations 4/4 E5: Construction &Real Estate







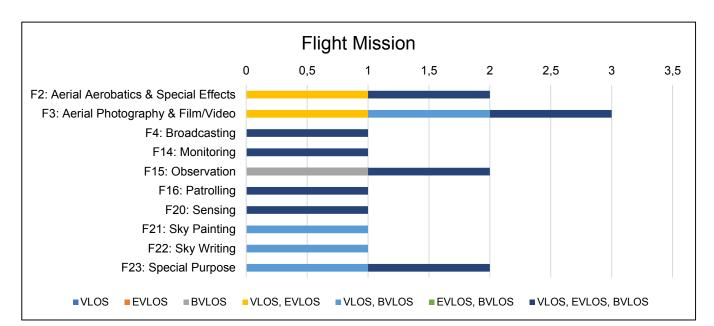


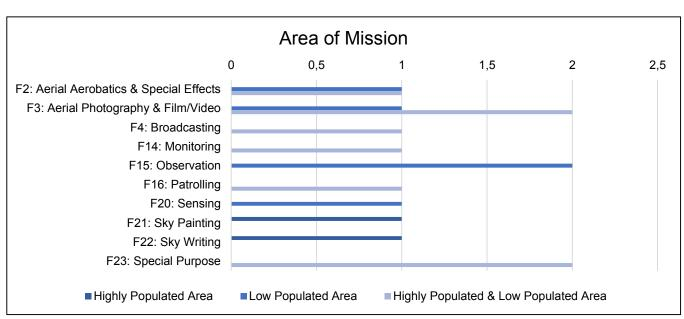


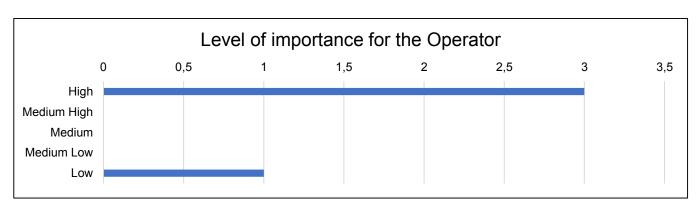


Future Operations 1/4 E6: Entertainment / Artistic Expression / Sport







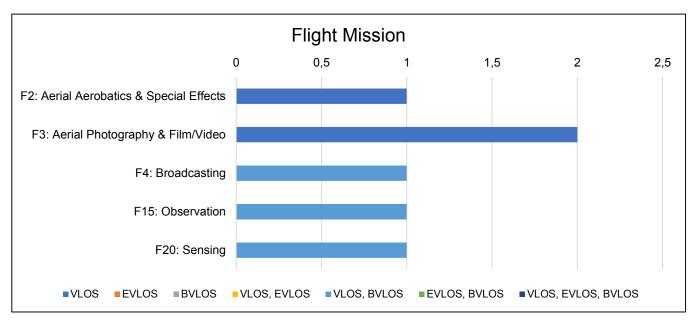


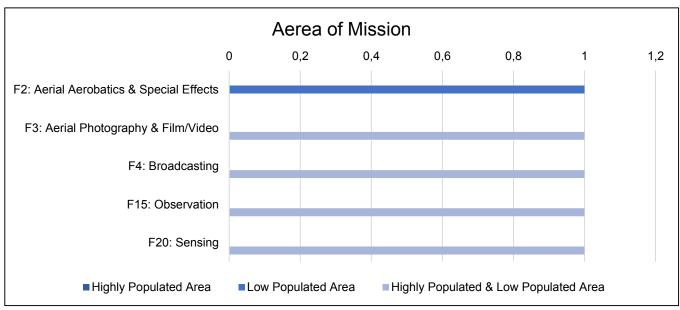


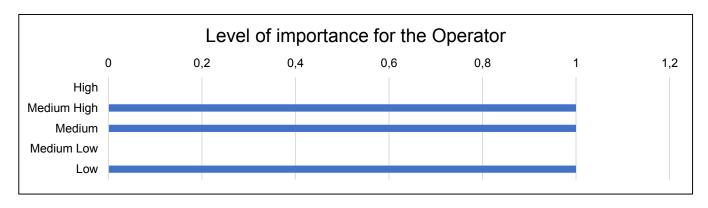


Future Operations 4/4 E6: Entertainment / Artistic Expression / Sport







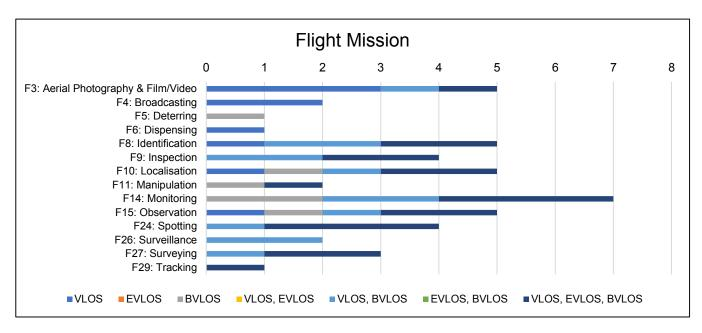


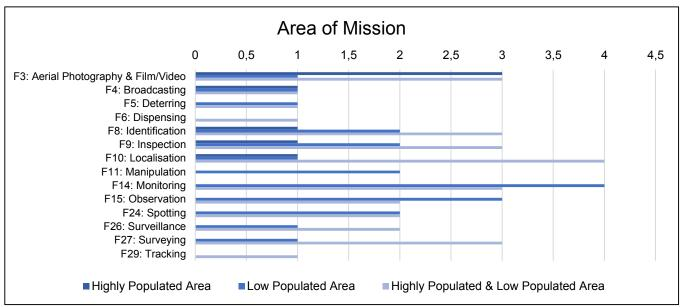


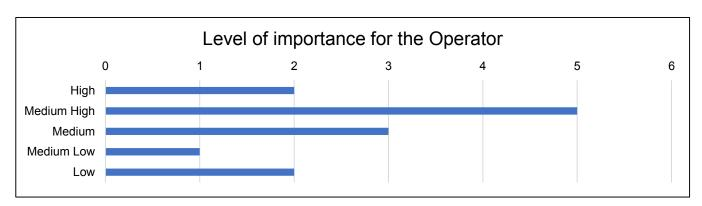


Future Operations 1/4 E7: Environmental Protection & Conservation







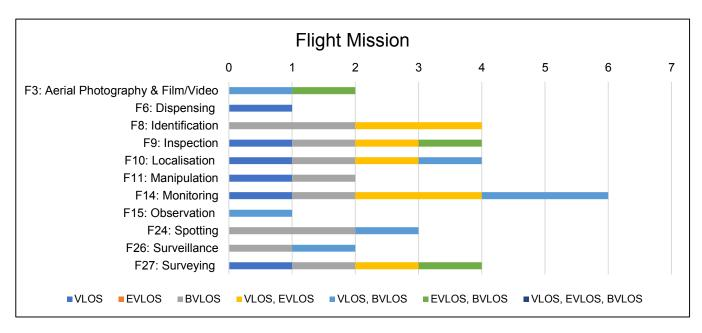


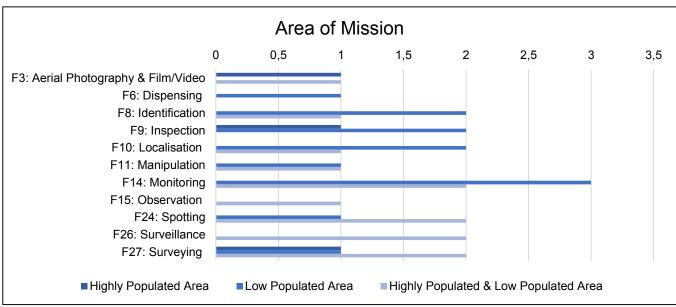


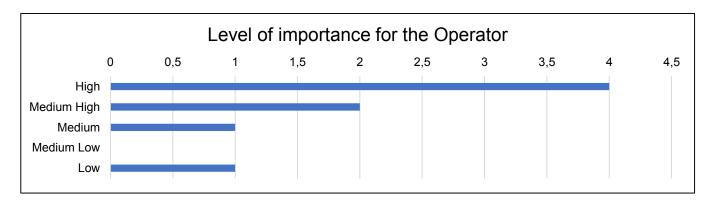


Future Operations 2/4 E7: Environmental Protection & Conservation







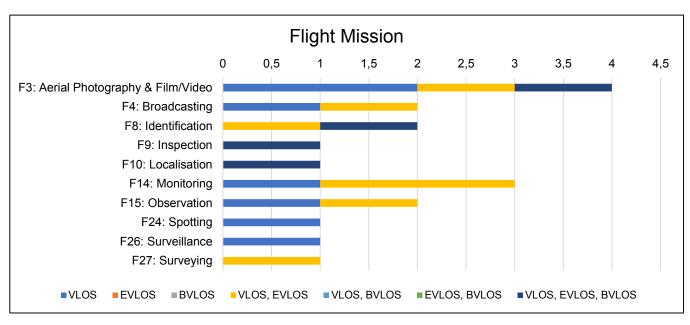


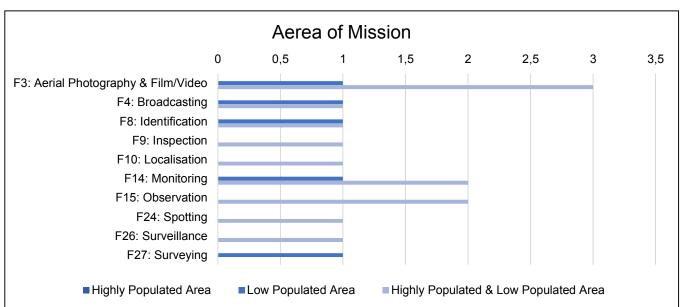


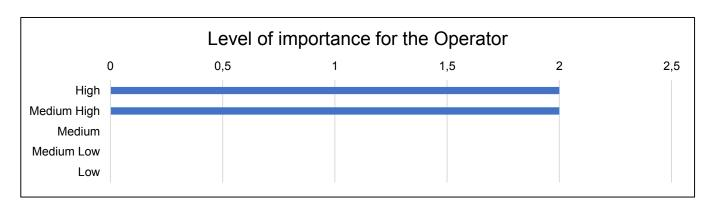


Future Operations 3/4 E7: Environmental Protection & Conservation







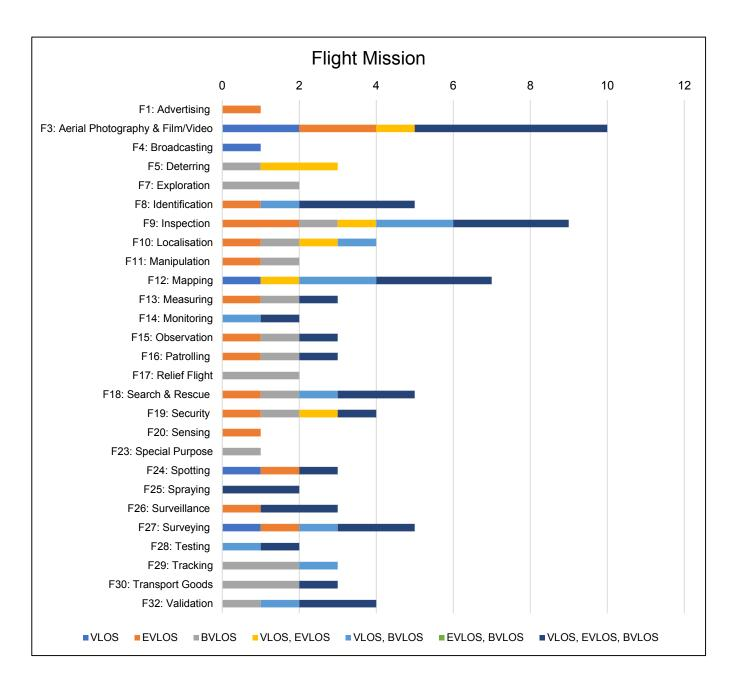






Future Operations 1/4 (1) E8: Flight Training / Instruction



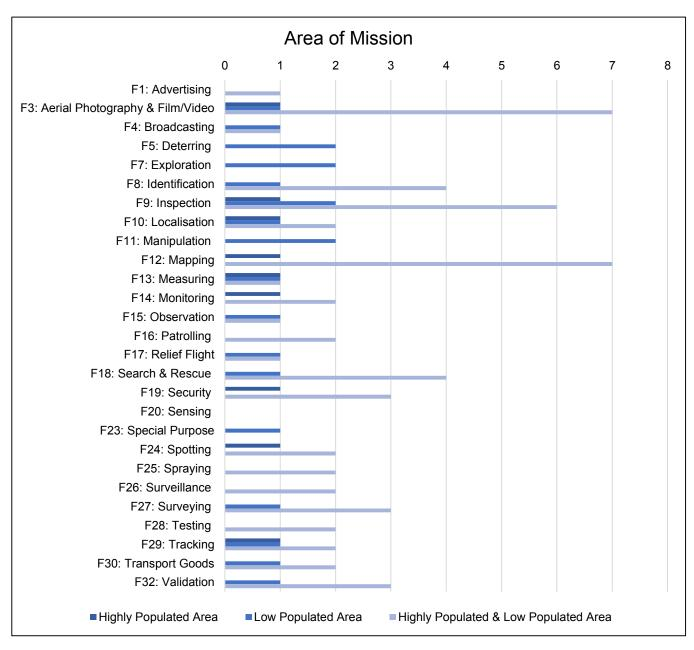


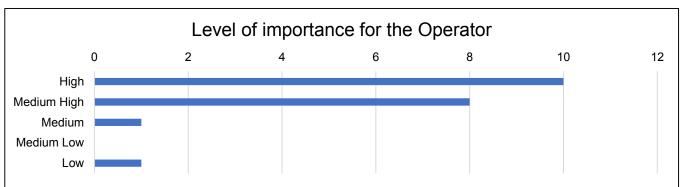




Future Operations 1/4 (2) E8: Flight Training / Instruction





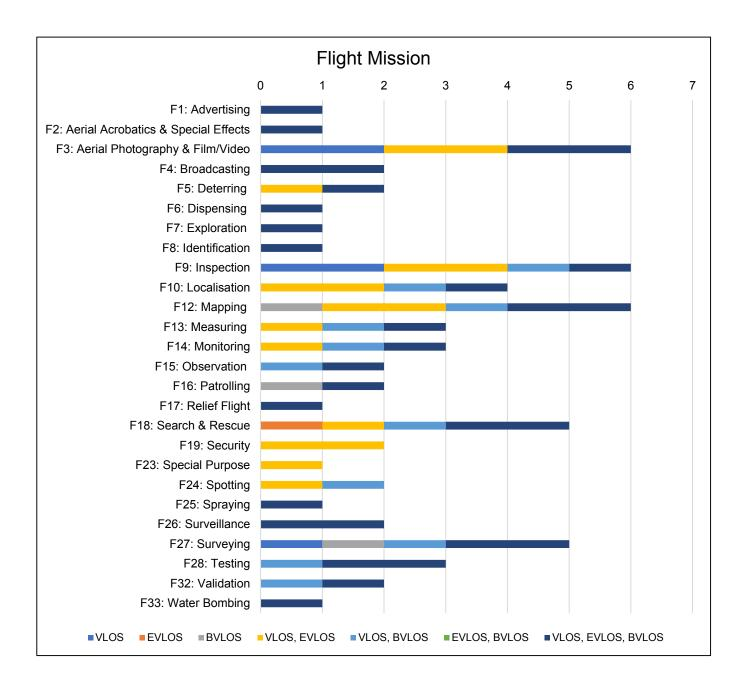






Future Operations 2/4 (1) E8: Flight Training / Instruction



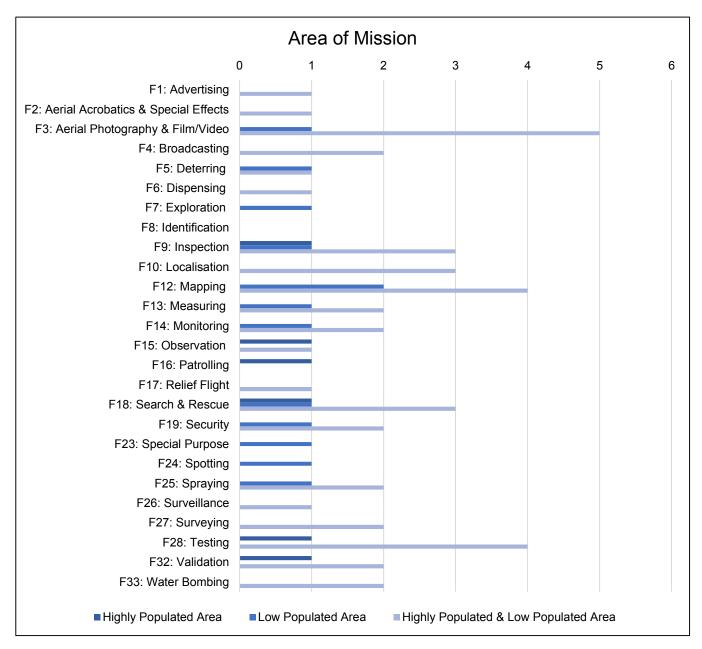


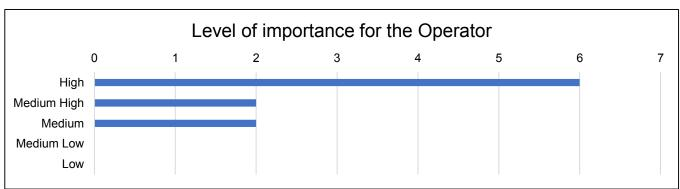




Future Operations 2/4 (2) E8: Flight Training / Instruction





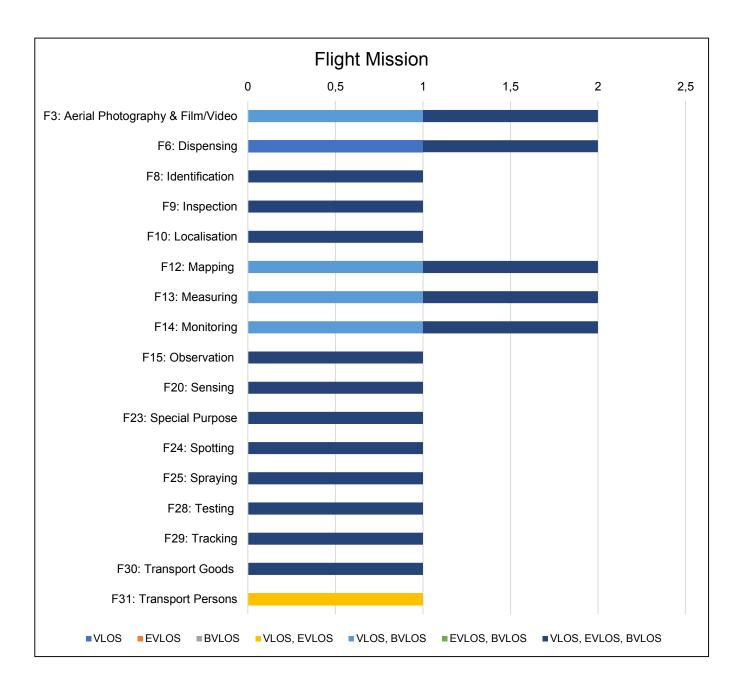






Future Operations 3/4 (1) E8: Flight Training / Instruction



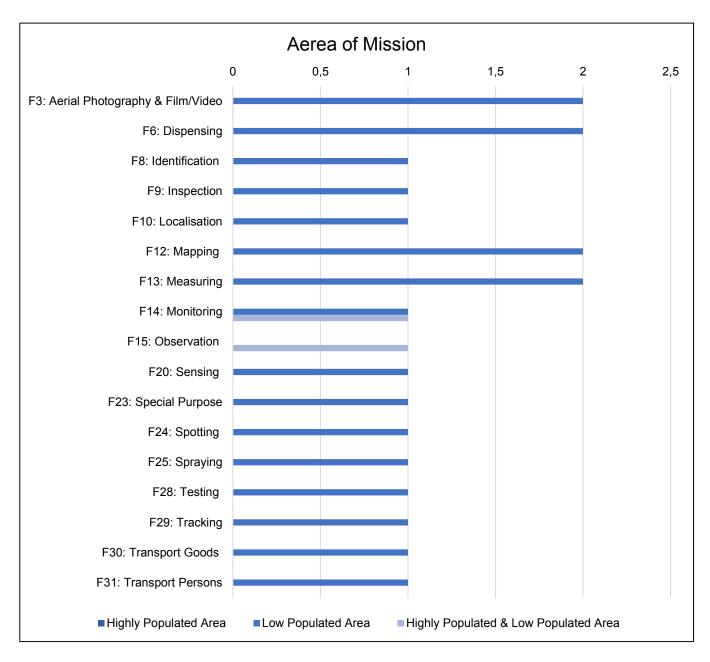


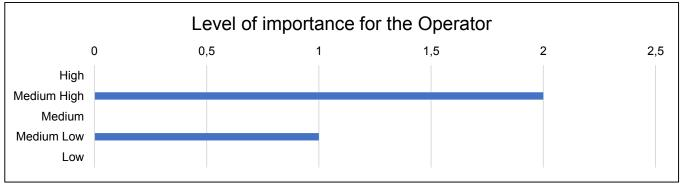




Future Operations 3/4 (2) E8: Flight Training / Instruction





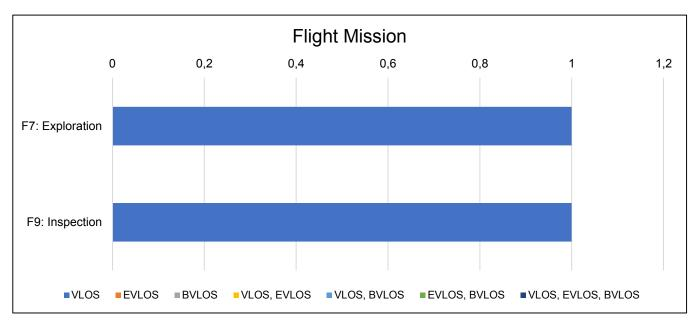


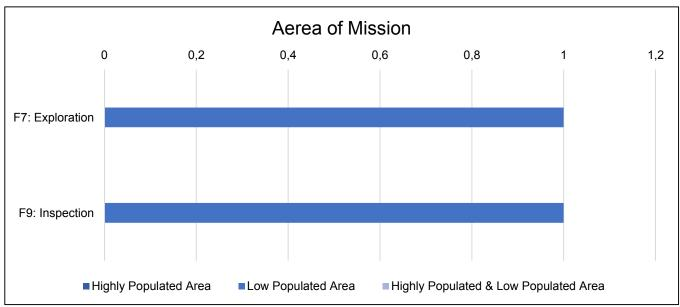


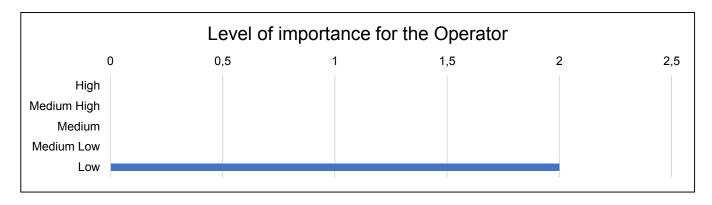


Future Operations 4/4 E8: Flight Training / Instruction







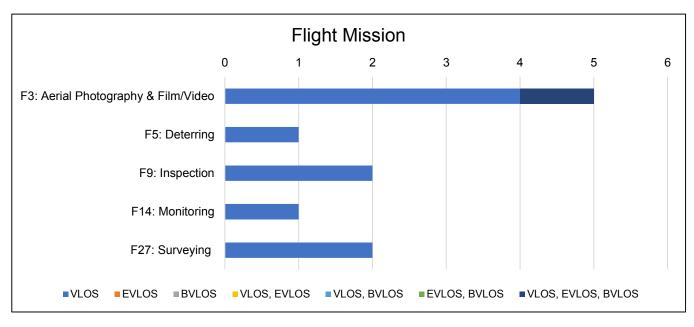


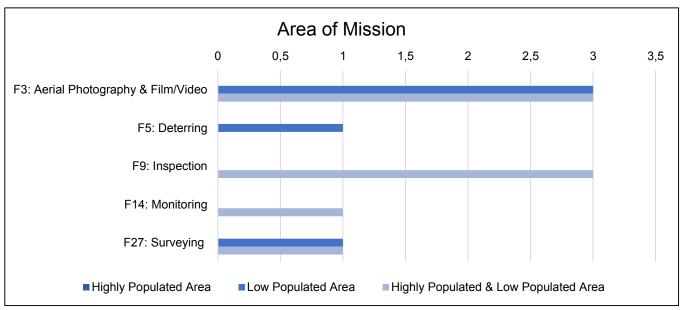


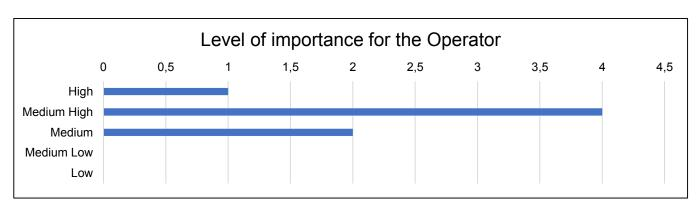


Future Operations 1/4 E9: Heritage Site & Historical Monument Management







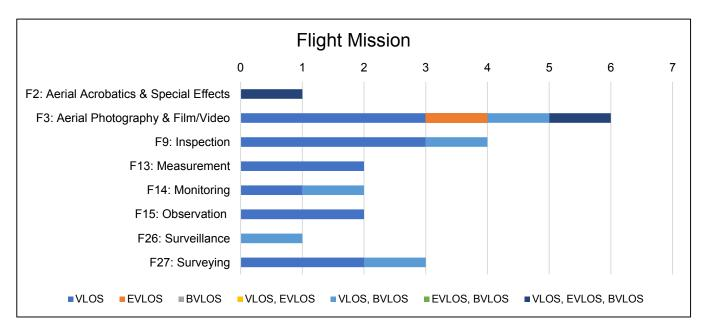


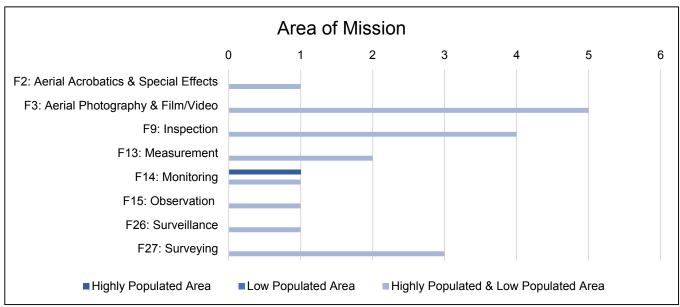


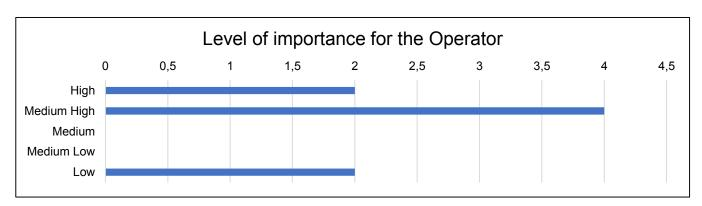


Future Operations 2/4 E9: Heritage Site & Historical Monument Management







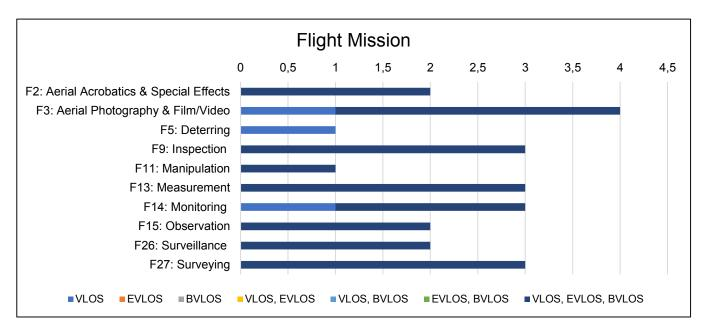


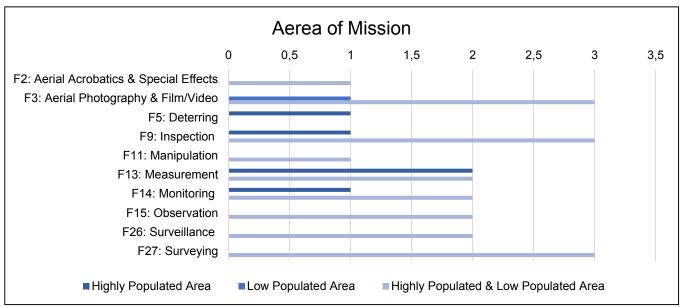


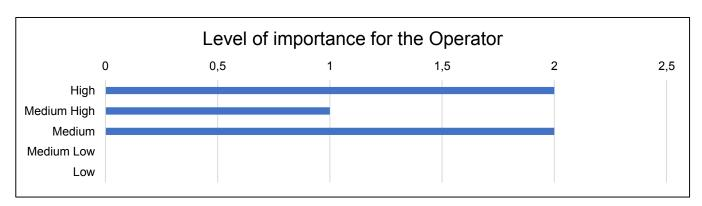


Future Operations 3/4 E9: Heritage Site & Historical Monument Management







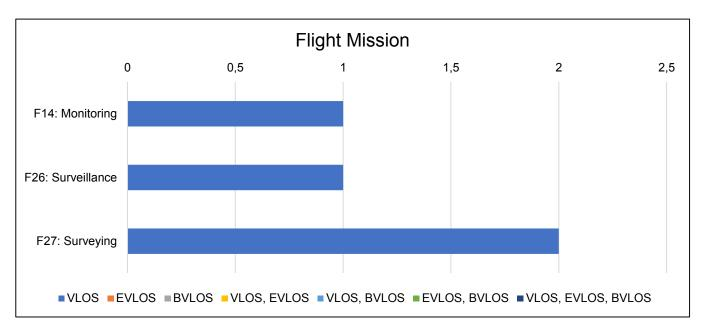


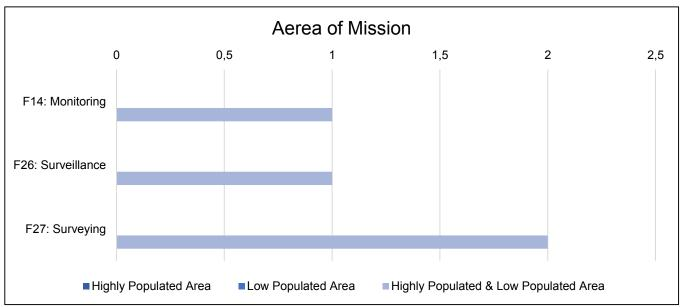


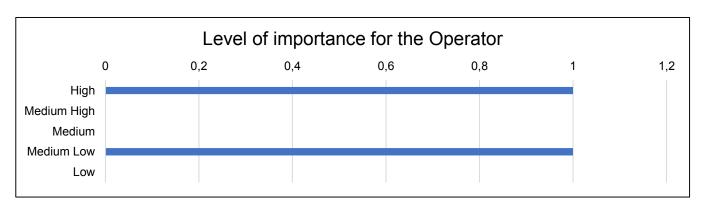


Future Operations 4/4 E9: Heritage Site & Historical Monument Management







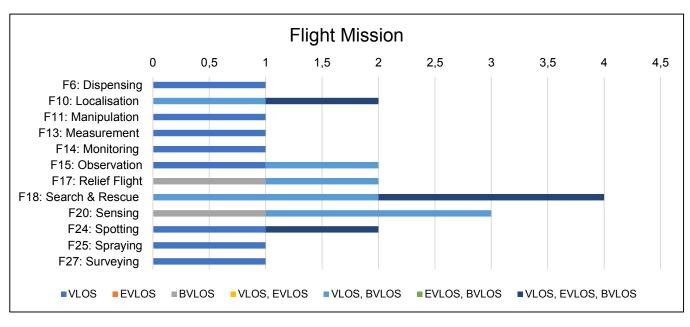


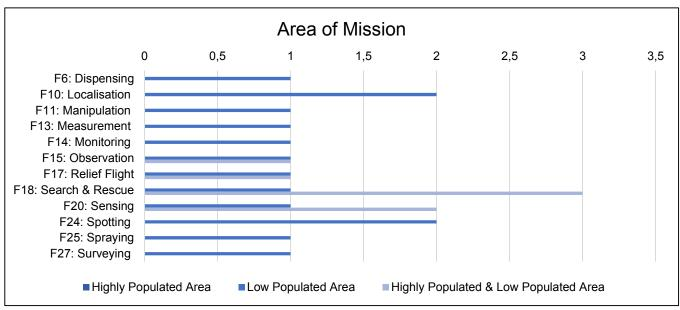


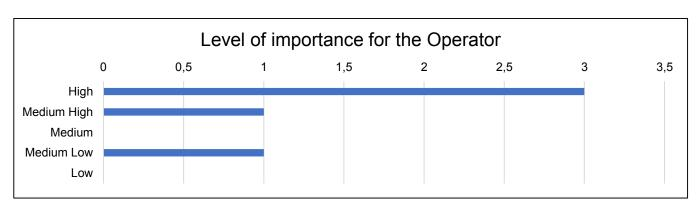


Future Operations 1/4 E10: Humanitarian Aid







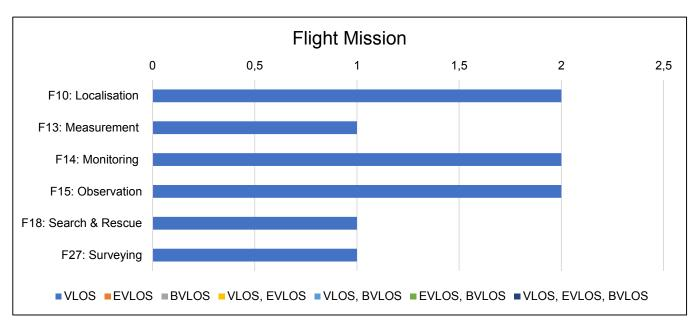


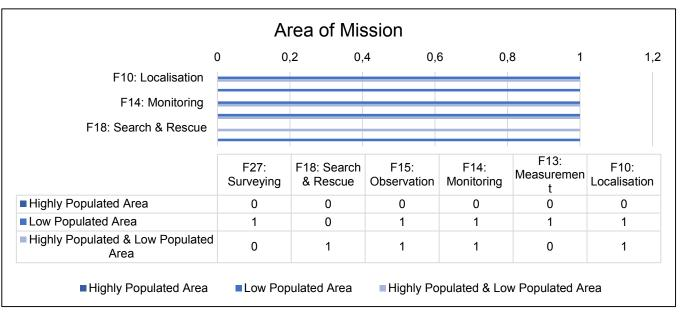


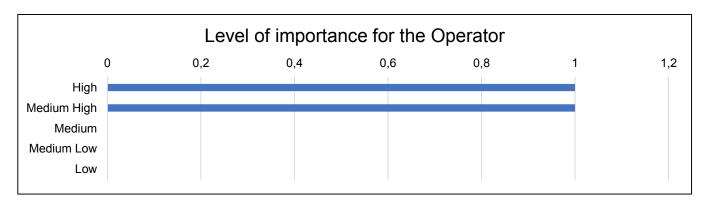


Future Operations 2/4 E10: Humanitarian Aid







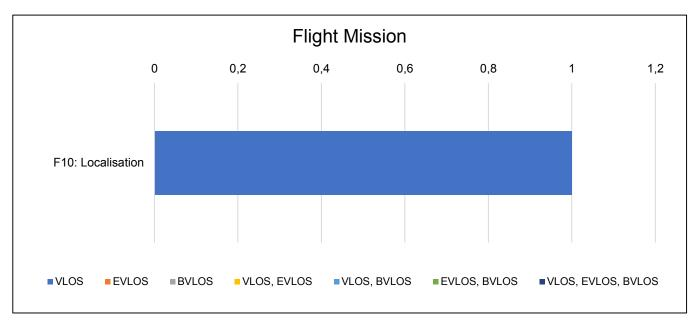


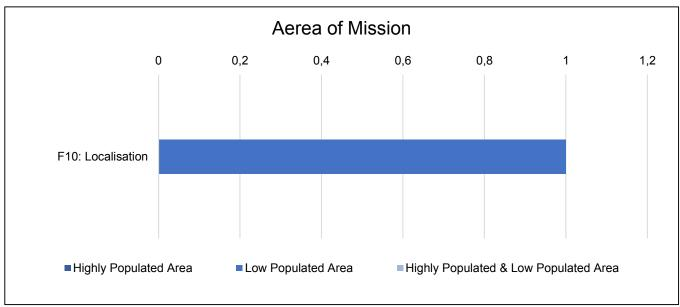


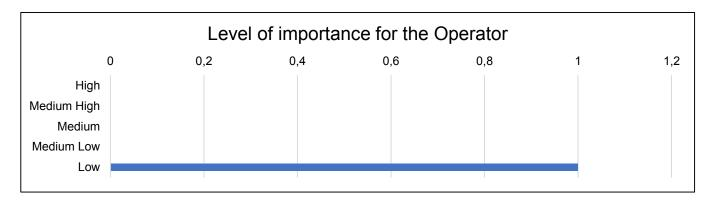


Future Operations 3/4 E10: Humanitarian Aid










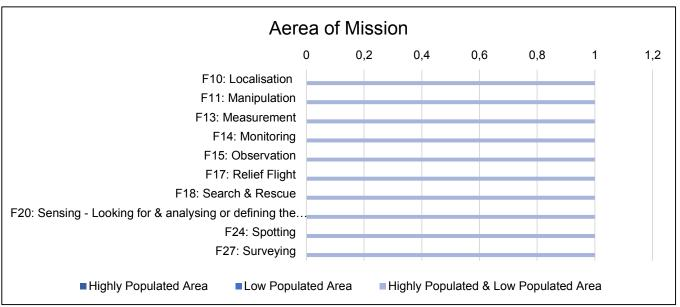


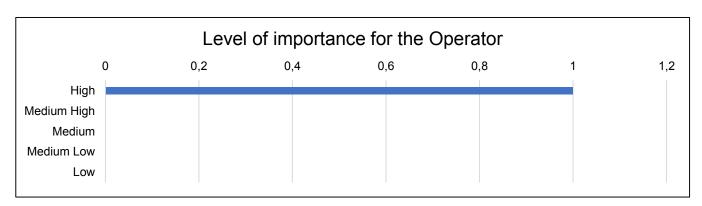


Future Operations 4/4 E10: Humanitarian Aid







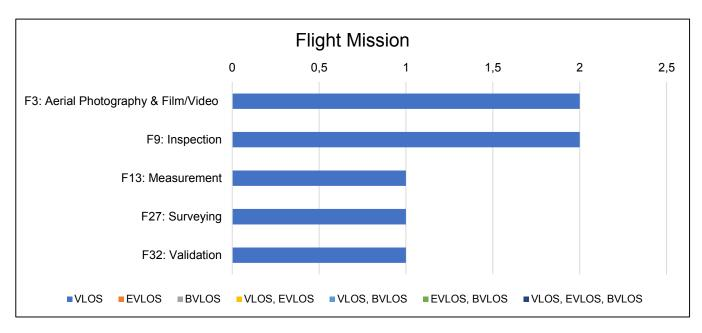


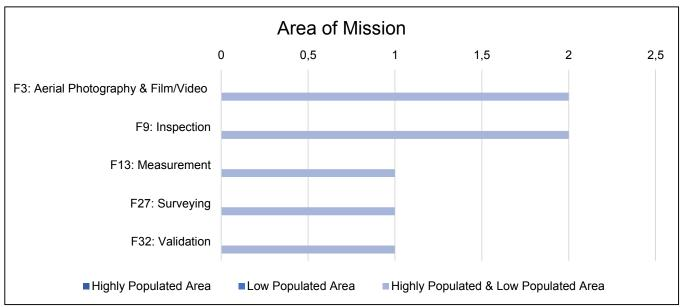


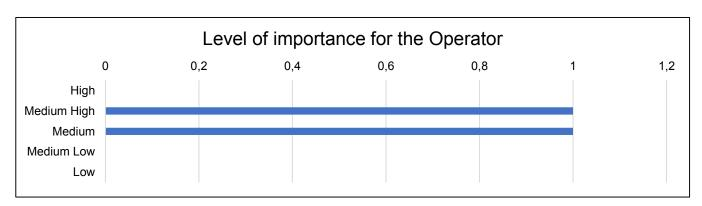


Future Operations 1/4 E11: Accident & Claim Investigation Aid







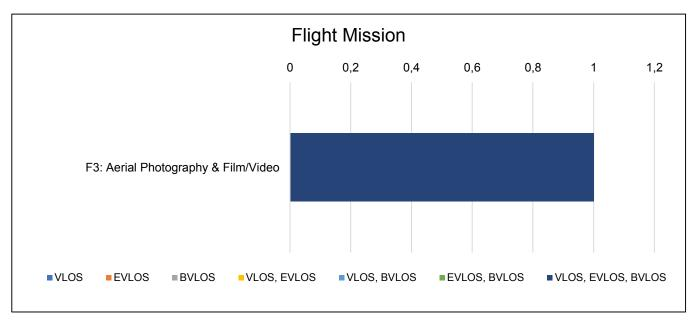


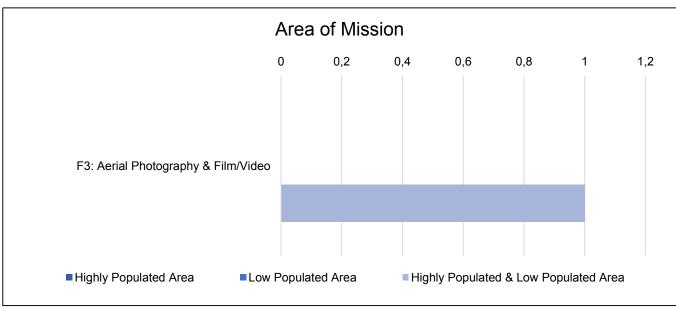


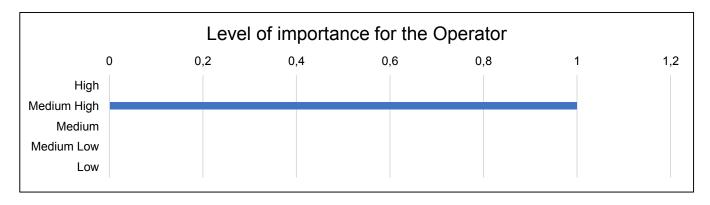


Future Operations 2/4 E11: Accident & Claim Investigation Aid







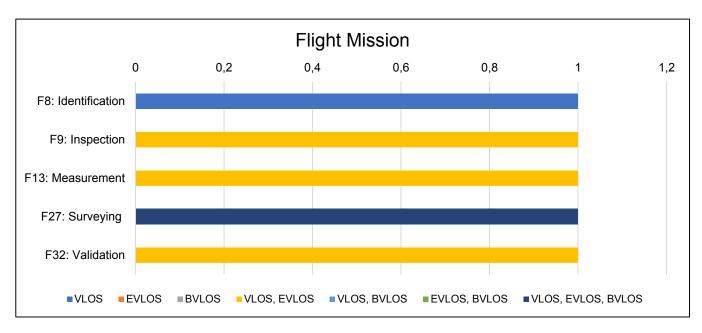


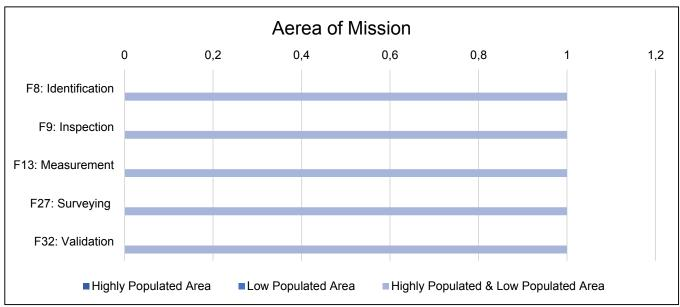


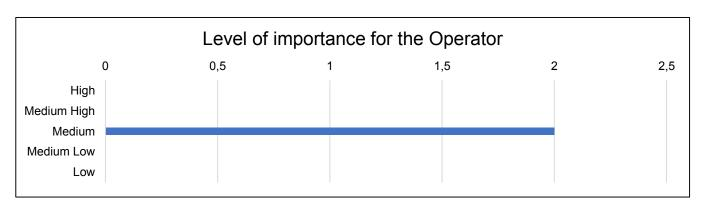


Future Operations 3/4 E11: Accident & Claim Investigation Aid







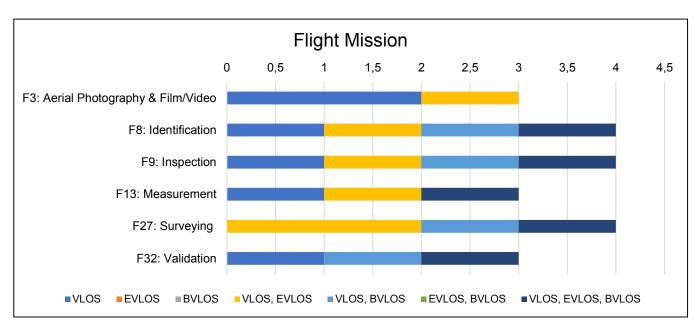


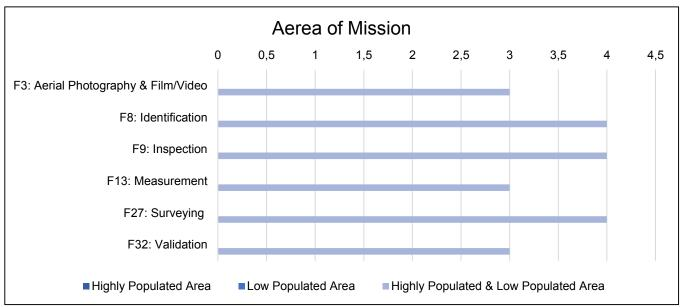


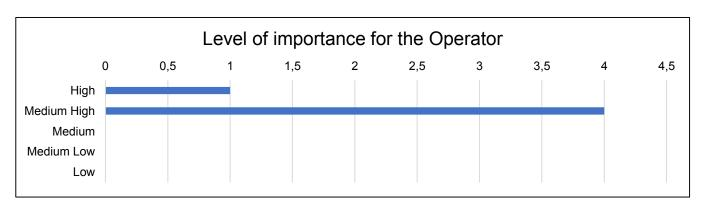


Future Operations 4/4 E11: Accident & Claim Investigation Aid









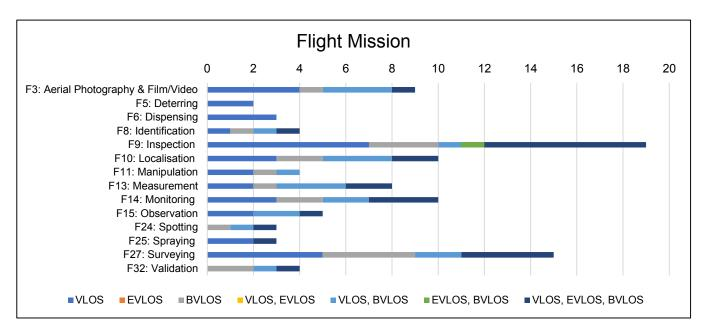


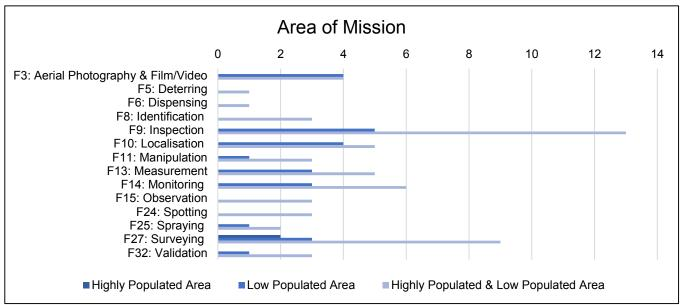


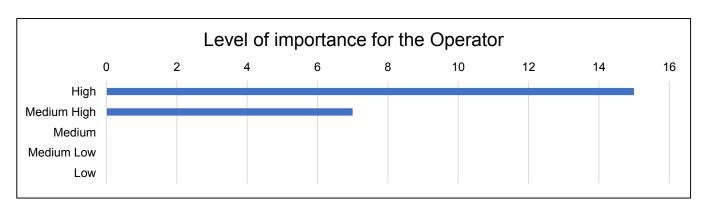
Future Operations 1/4

E12: Maintenance









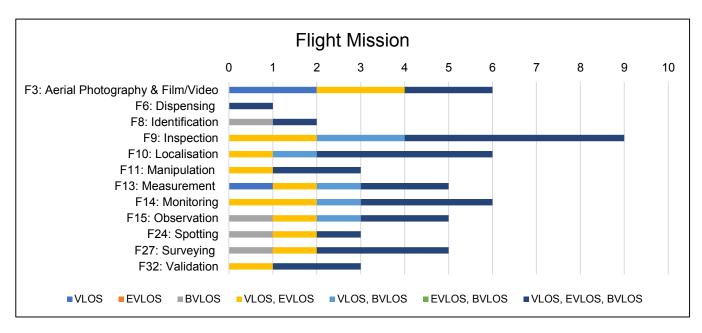


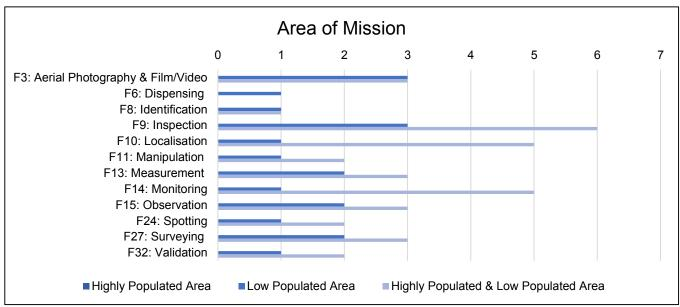


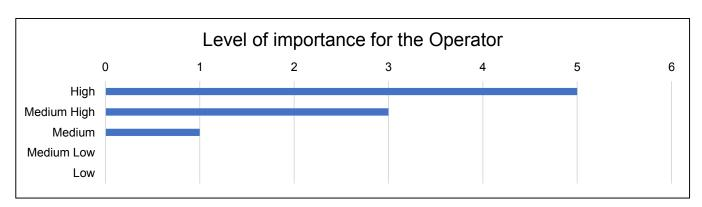
Future Operations 2/4

E12: Maintenance









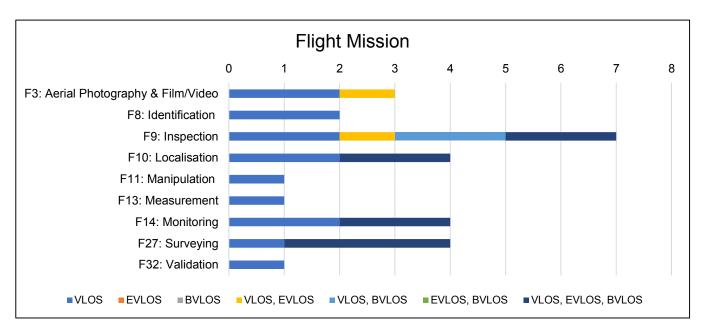


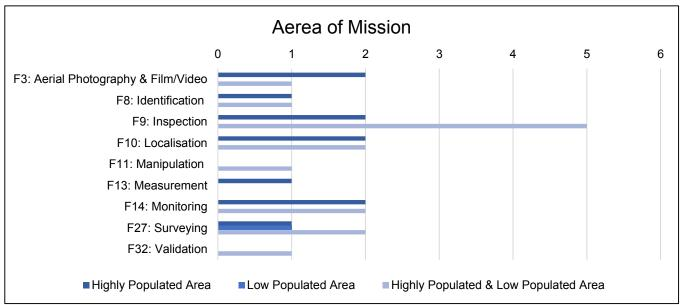


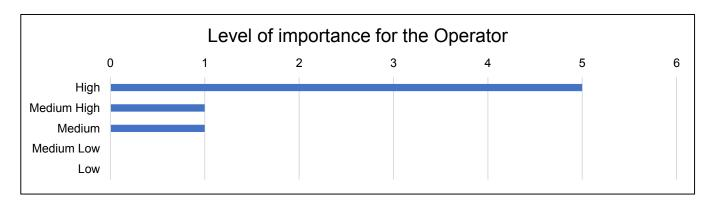
Future Operations 3/4

E12: Maintenance







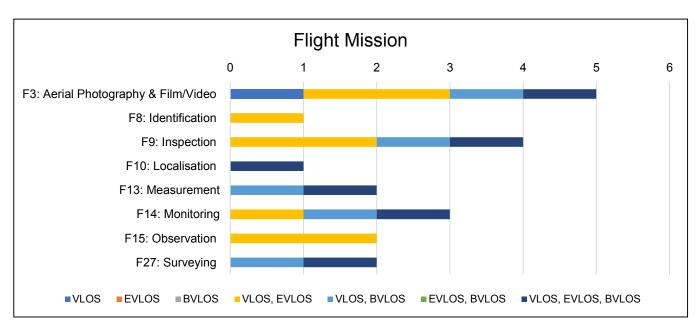


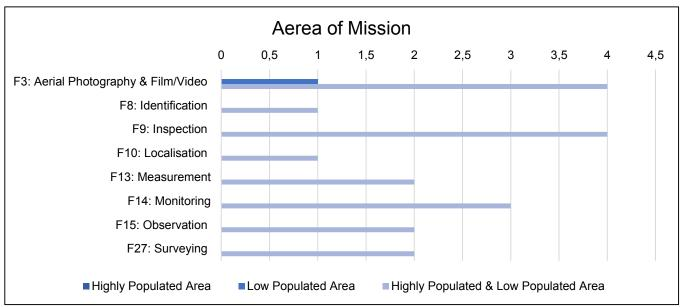


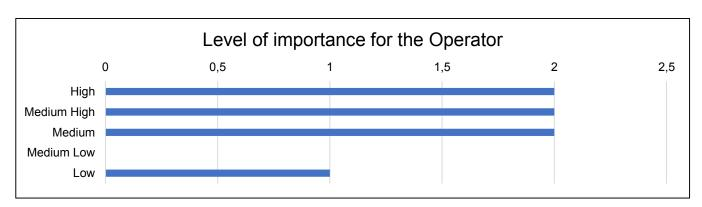


Future Operations 4/4 F12: Maintenance







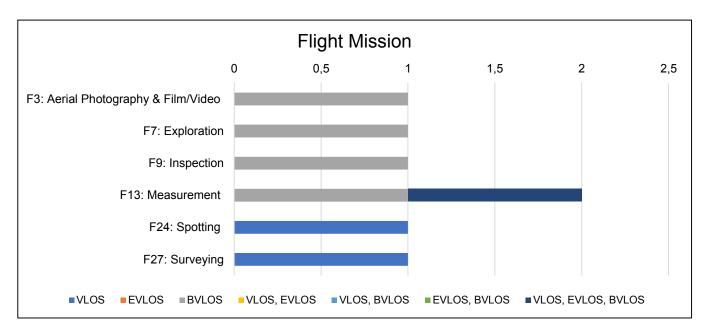


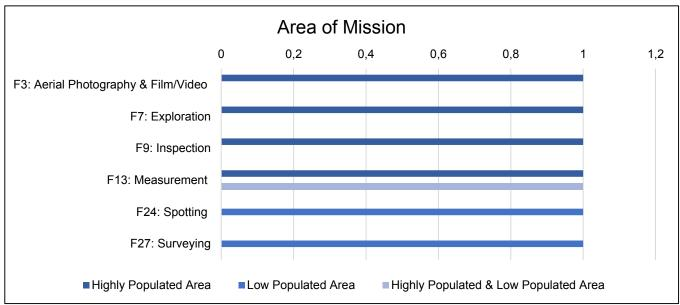


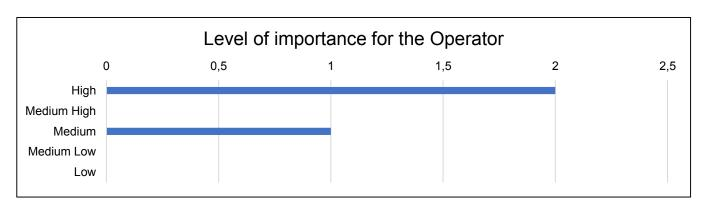


Future Operations 1/4 E13: Mining & Exploration







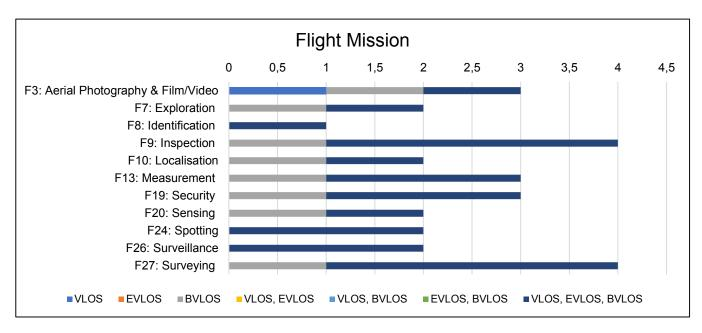


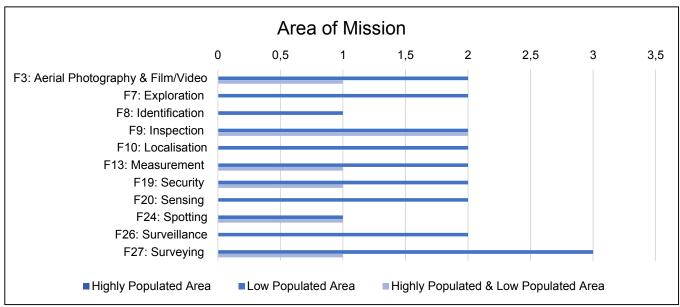


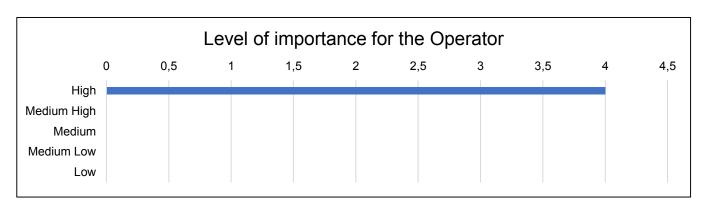


Future Operations 2/4 E13: Mining & Exploration







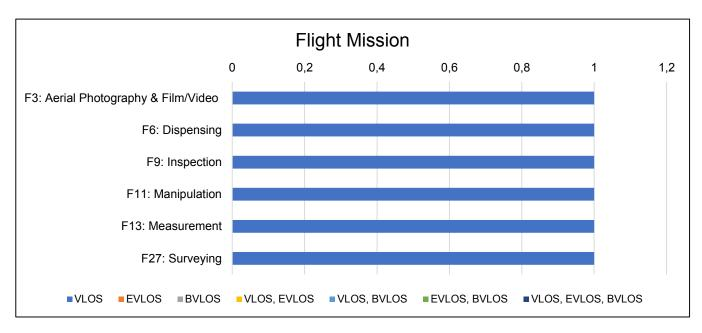


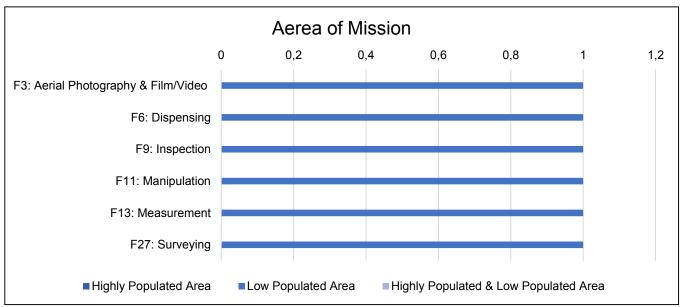





Future Operations 3/4 E13: Mining & Exploration







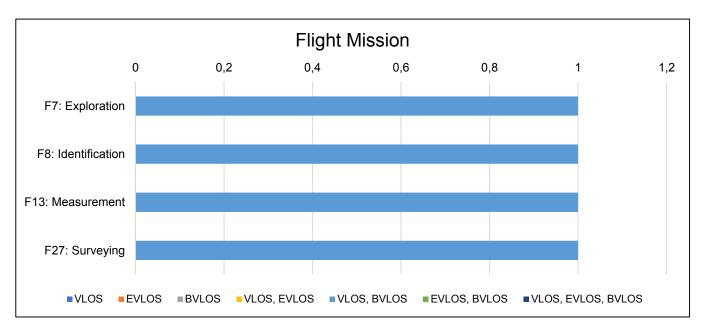


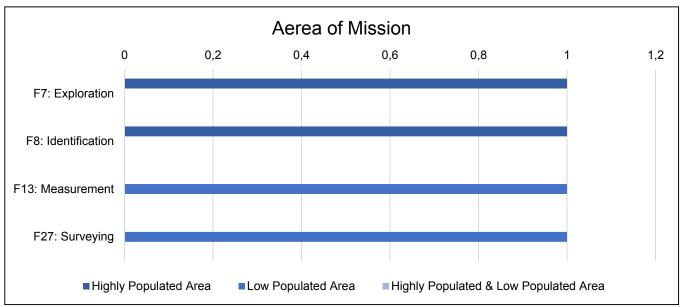


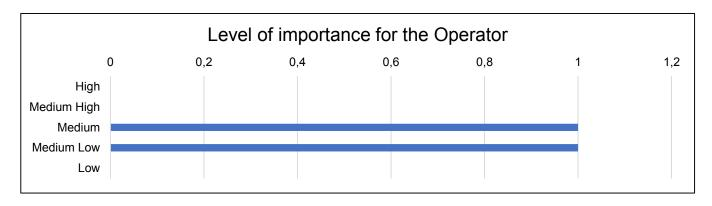


Future Operations 4/4 E13: Mining & Exploration







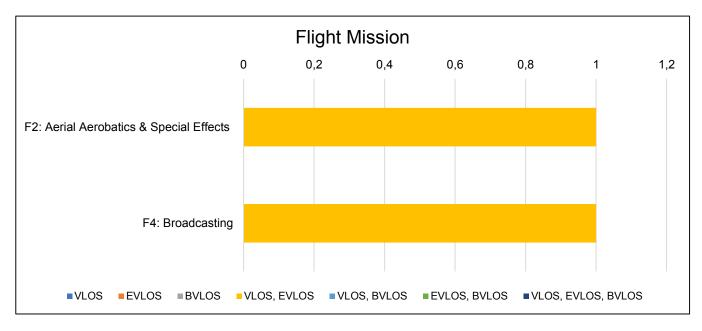


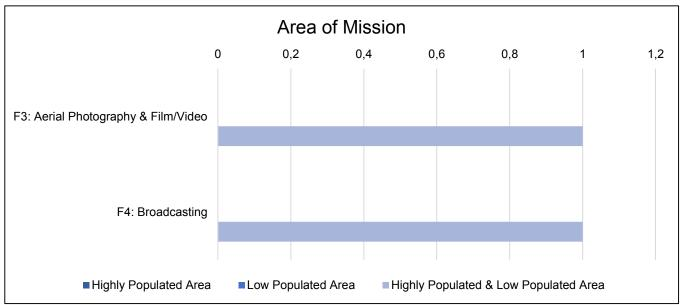


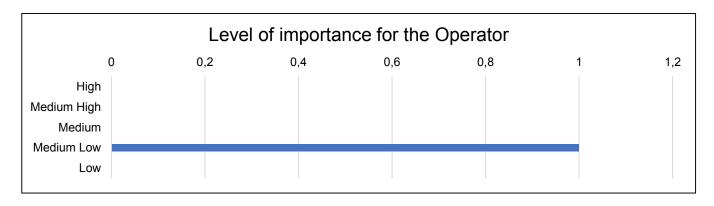


Future Operations 2/4 E14: Miscellaneous - Air Show / Racing







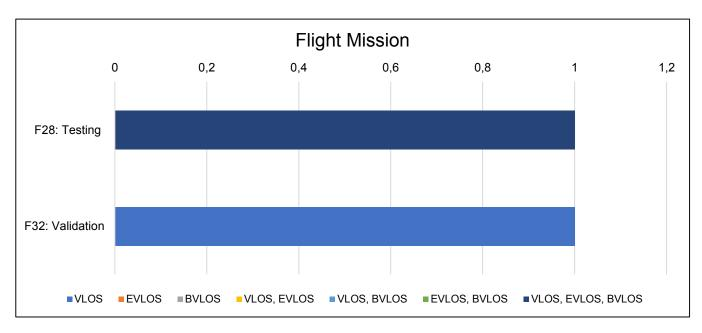


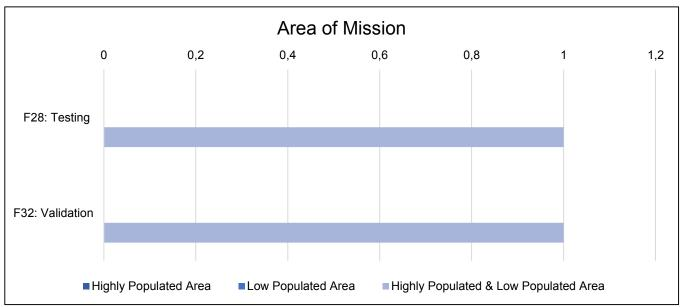





Future Operations 1/4 E15: Miscellaneous - Demonstration







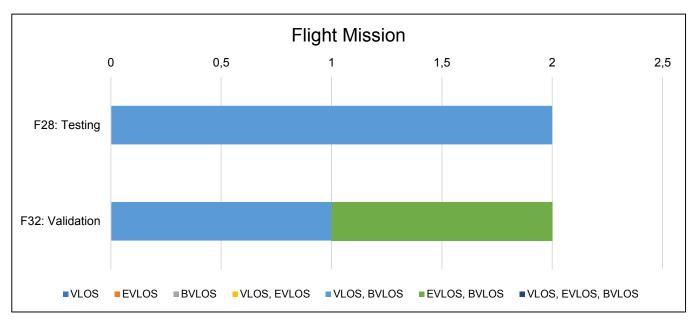


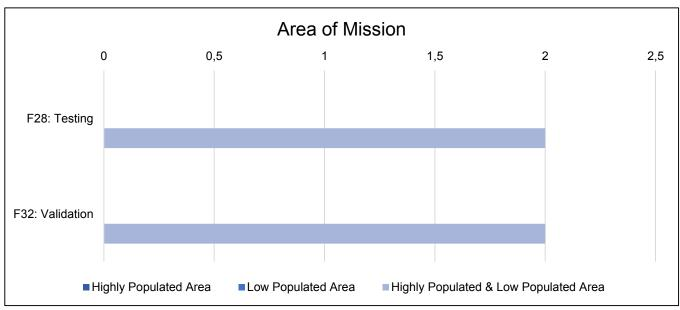


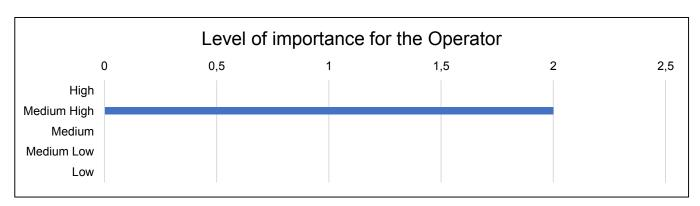


Future Operations 2/4 E15: Miscellaneous - Demonstration







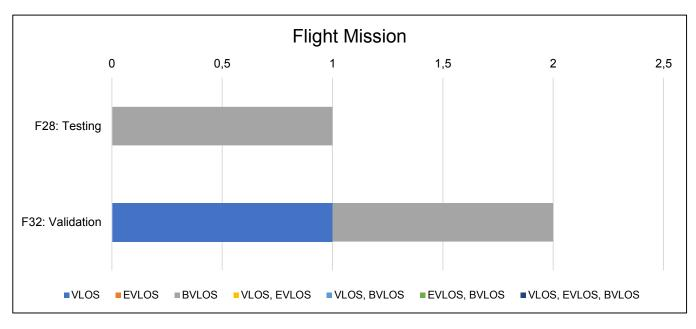


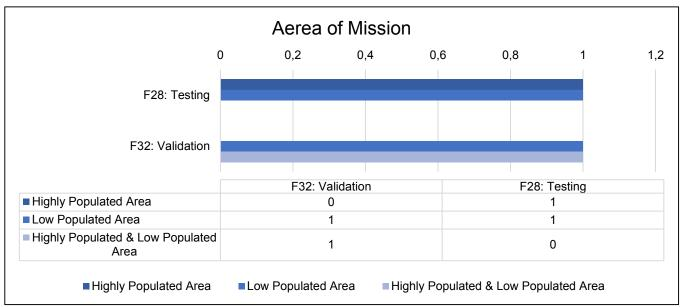


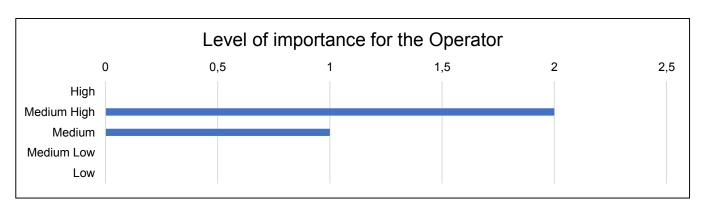


Future Operations 4/4 E15: Miscellaneous - Demonstration







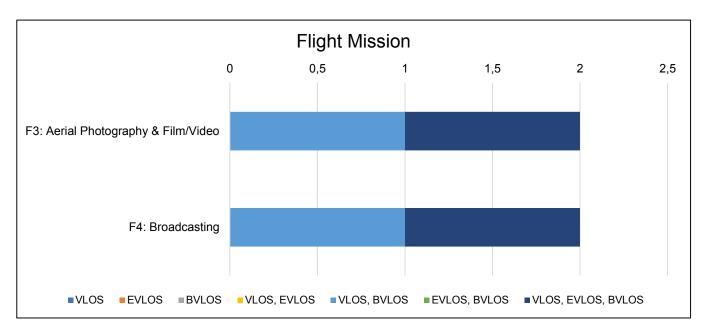


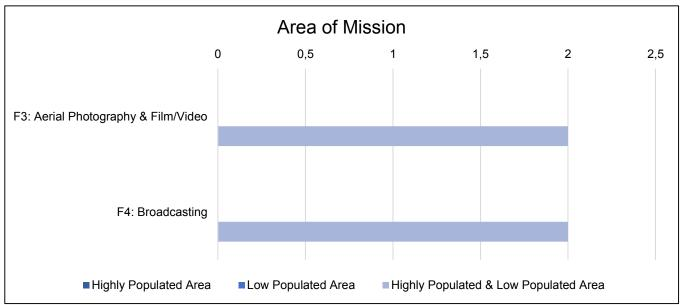


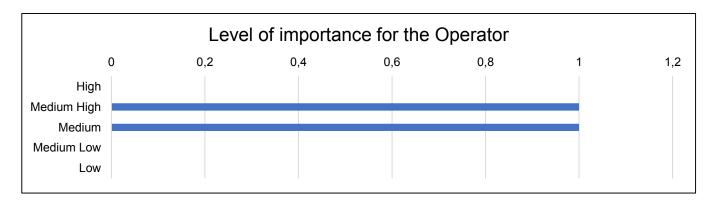


Future Operations 1/4 E17: News Gathering & Broadcasting







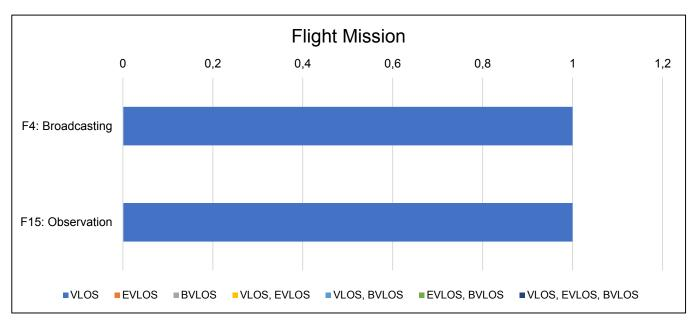


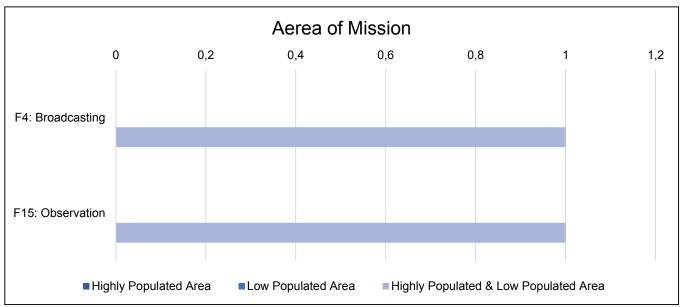


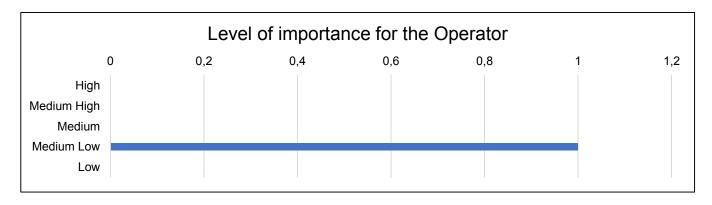


Future Operations 3/4 E17: News Gathering & Broadcasting







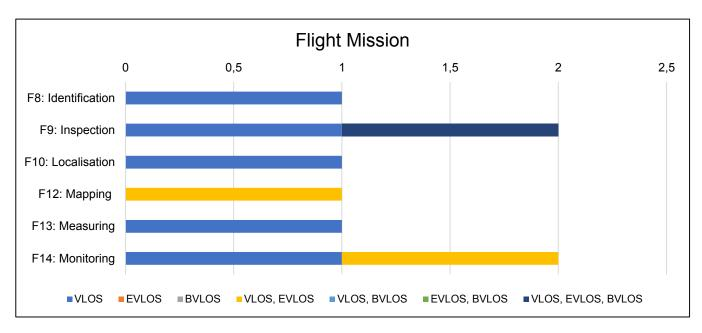


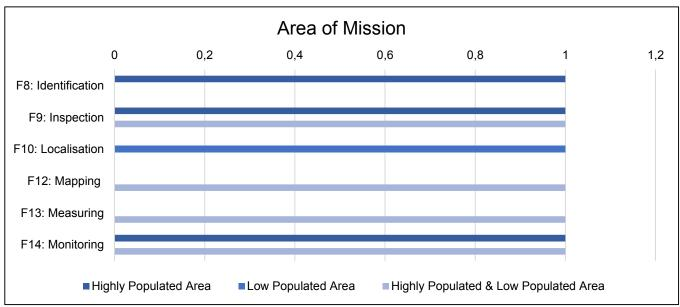


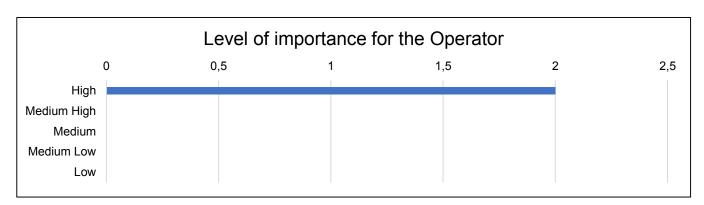


Future Operations 1/4 E18: Policy Compliance & Obtaining Legal Proof







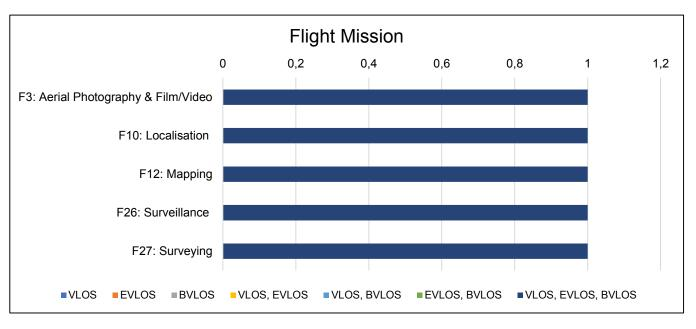


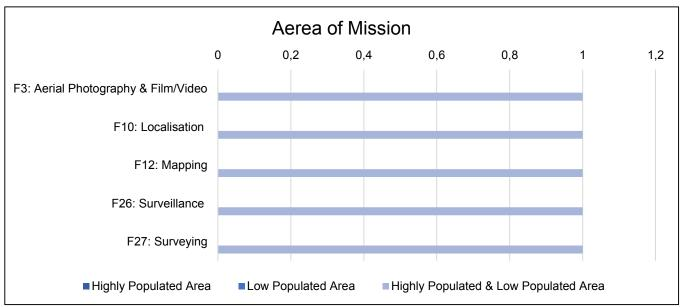


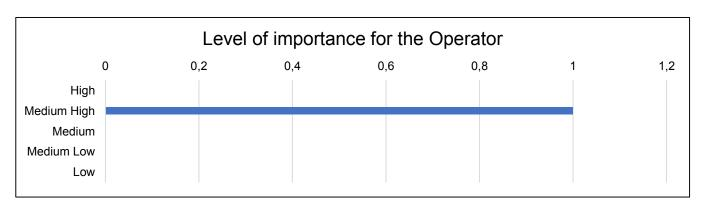


Future Operations 4/4 E18: Policy Compliance & Obtaining Legal Proof







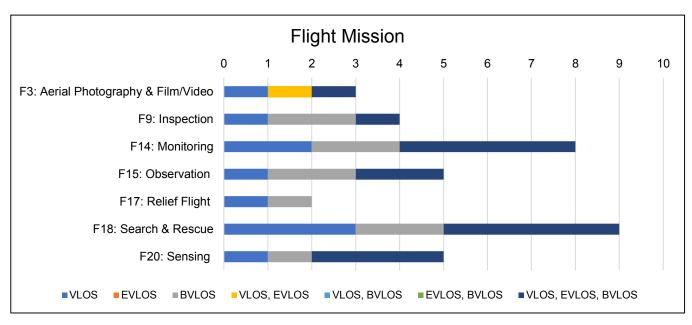


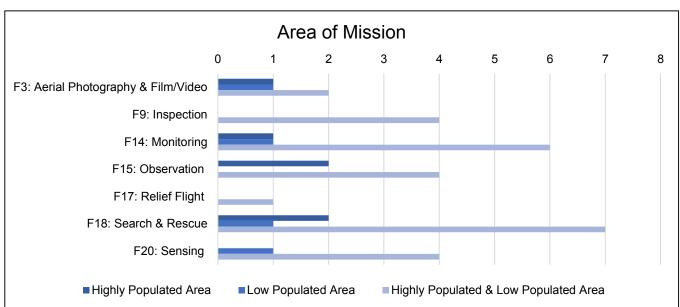


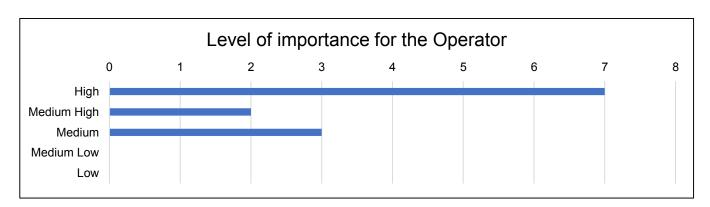


Future Operations 1/4 E19: Public Services & Safety







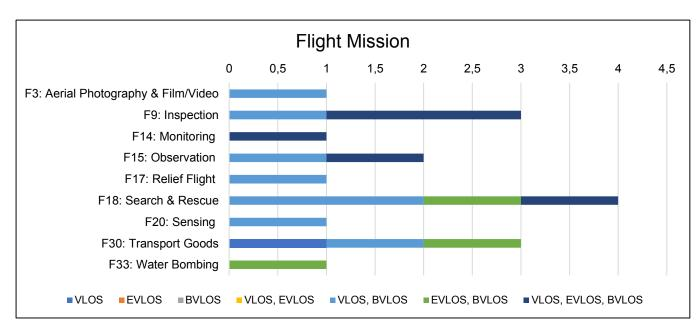


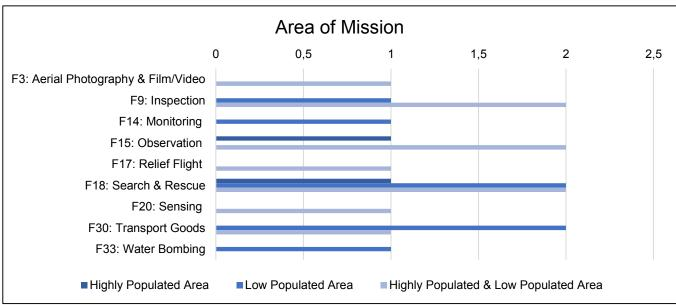


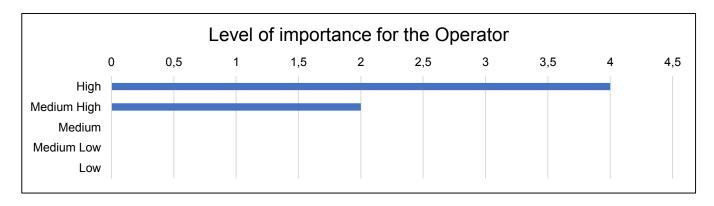


Future Operations 2/4 E19: Public Services & Safety







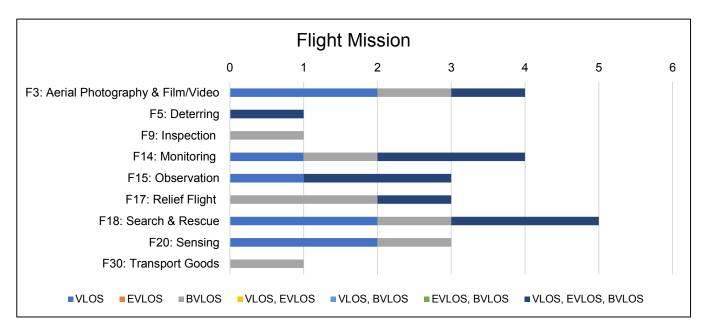


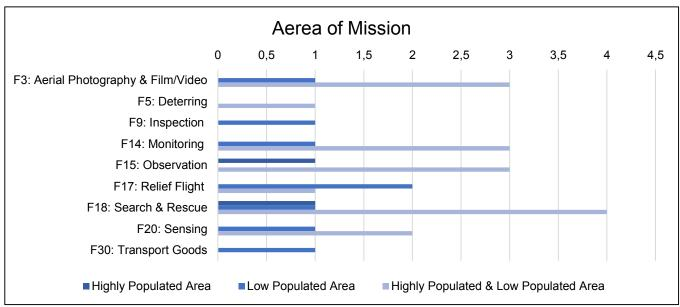


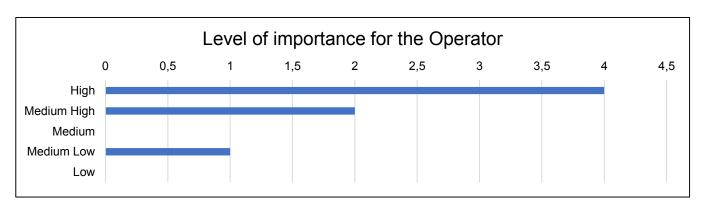


Future Operations 3/4 E19: Public Services & Safety







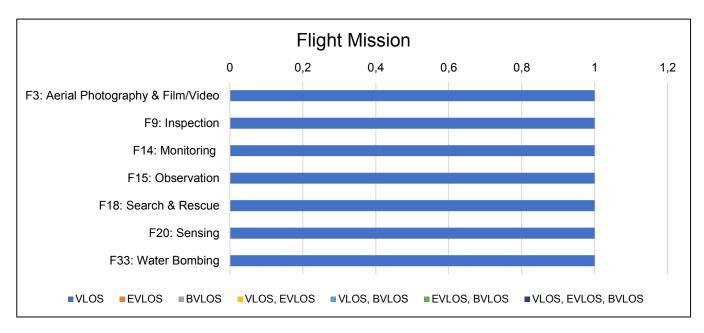


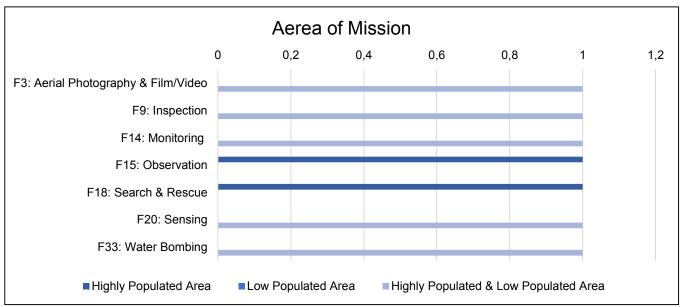


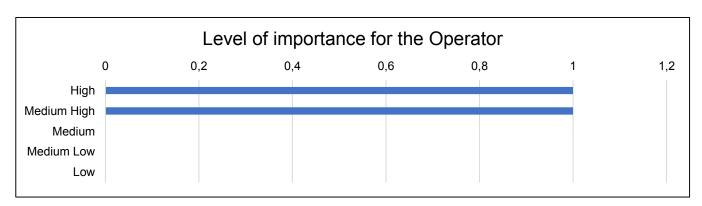


Future Operations 4/4 E19: Public Services & Safety









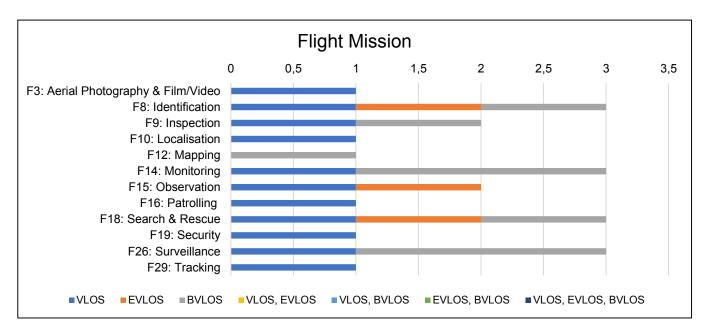


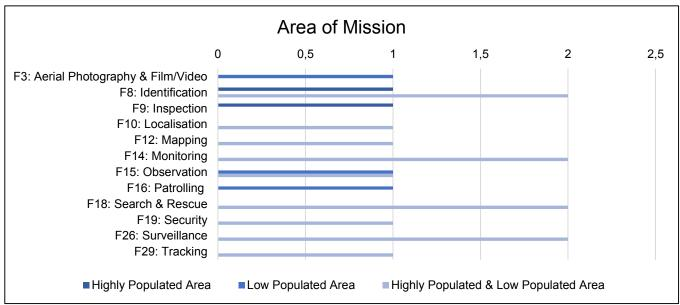


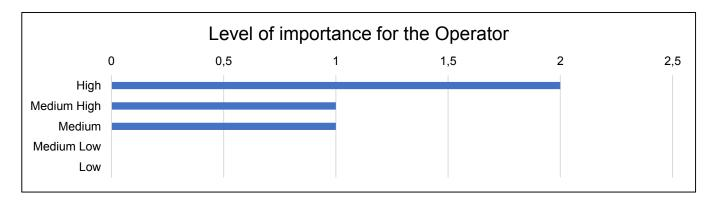
Future Operations 1/4

E20: Security &Law Enforcement Services & Safety









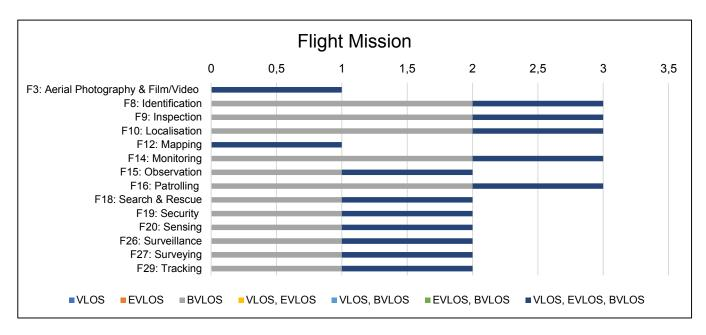


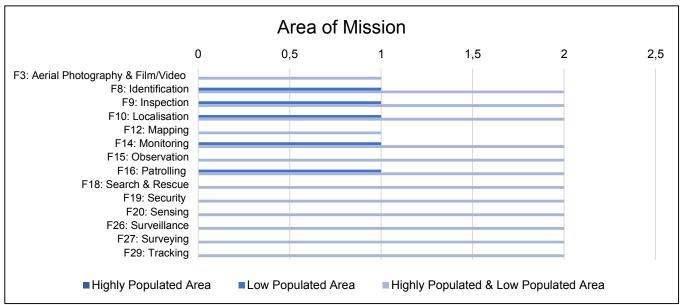


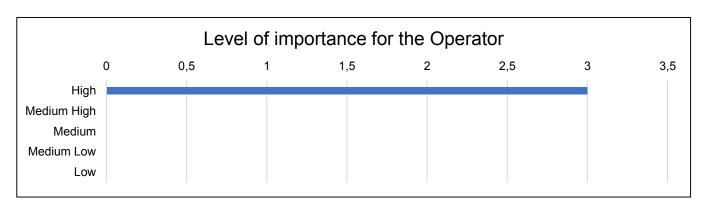
Future Operations 2/4

E20: Security &Law Enforcement Services & Safety









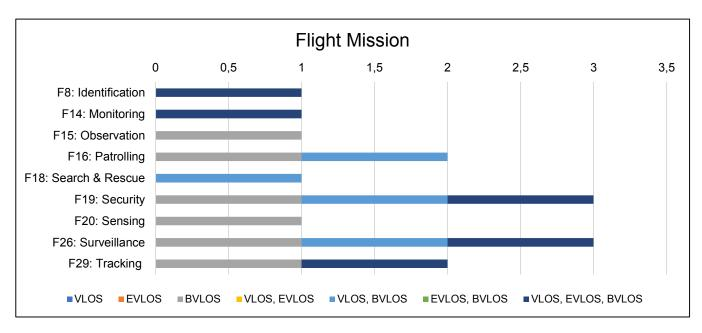


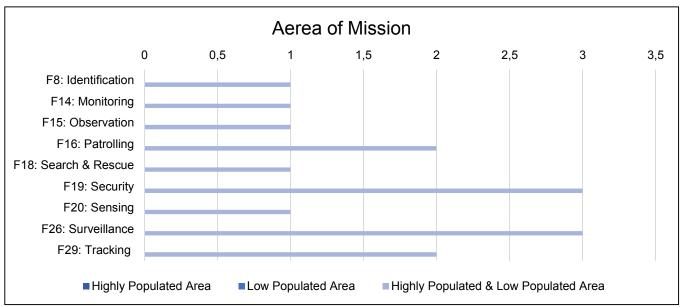


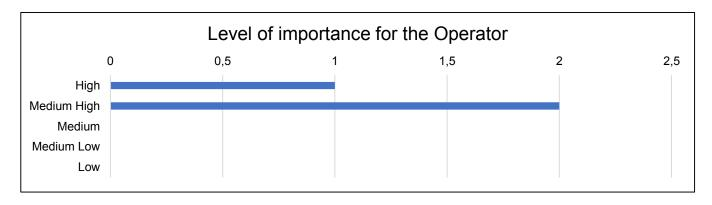
Future Operations 3/4

E20: Security &Law Enforcement Services & Safety







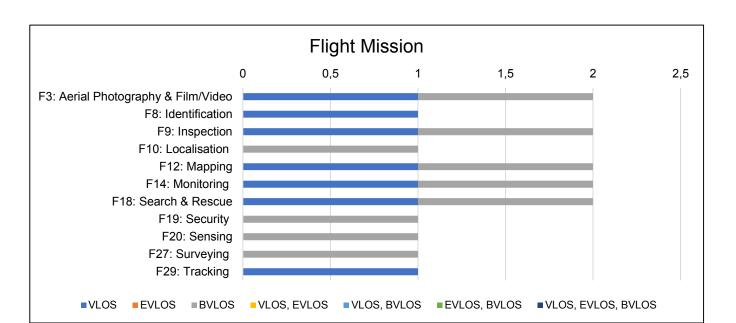


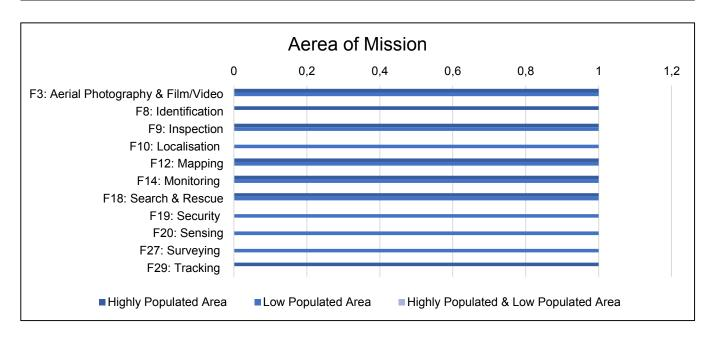


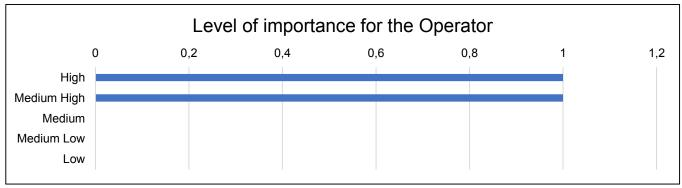


Future Operations 4/4 E20: Security &Law Enforcement Services & Safety







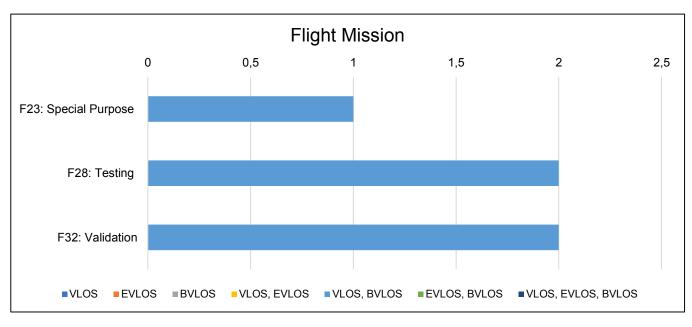


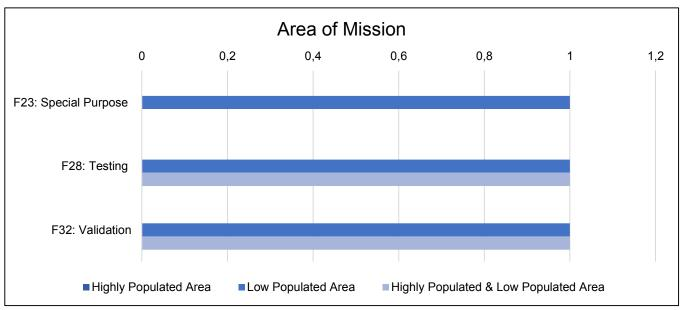


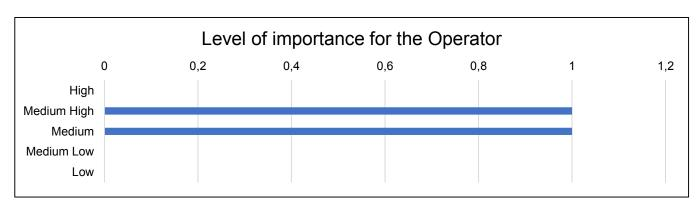


Future Operations 1/4 E21: Remote Operations - Non-Sensing







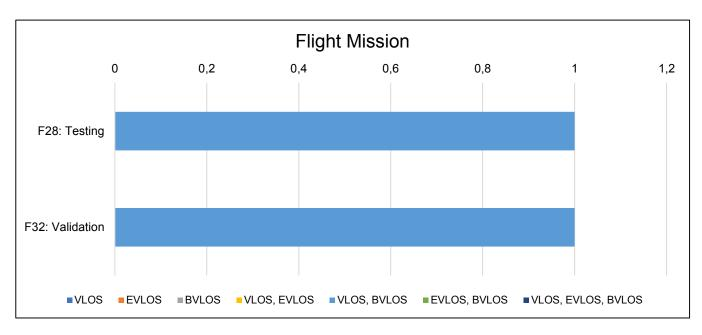


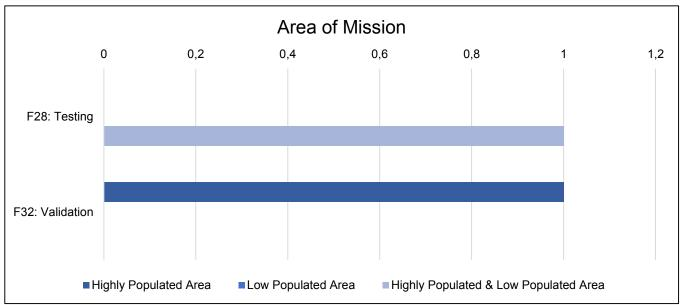


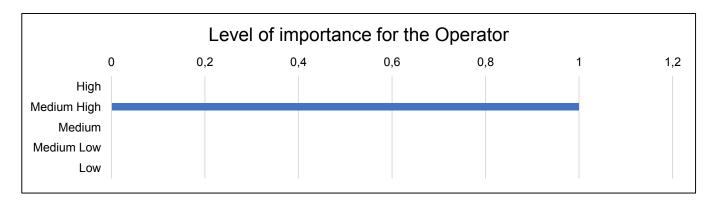


Future Operations 2/4 E21: Remote Operations - Non-Sensing







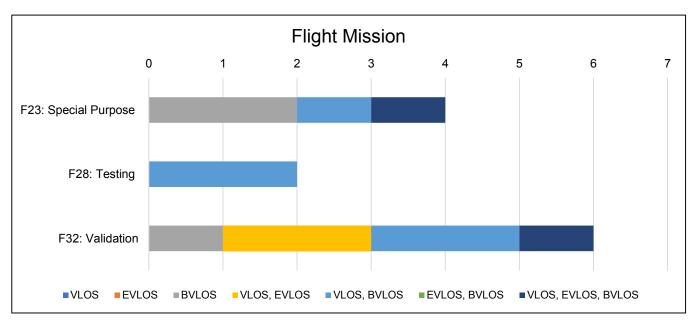


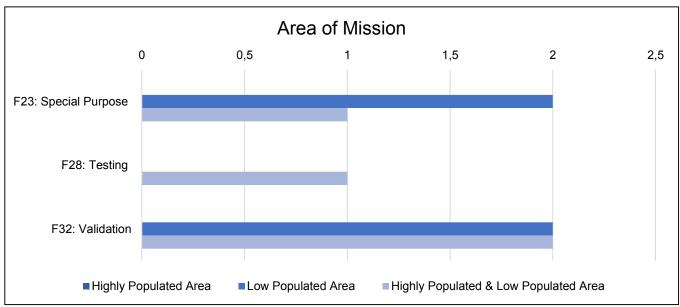


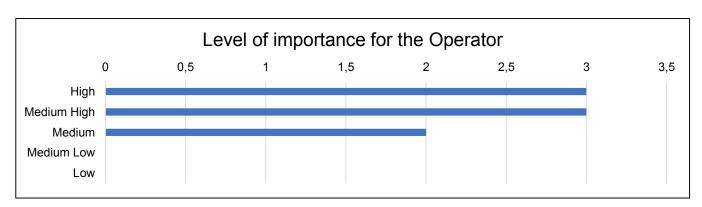


Future Operations 1/4 E22: Remote Operations - Sensing







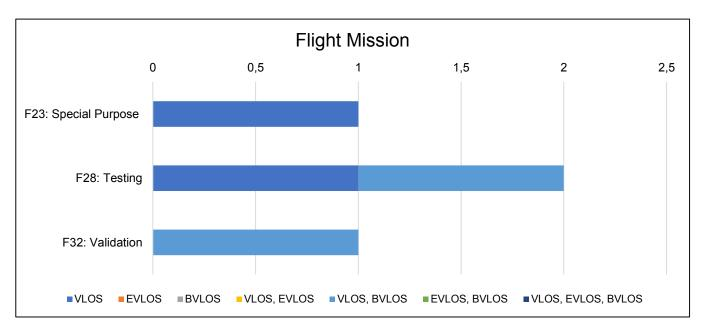


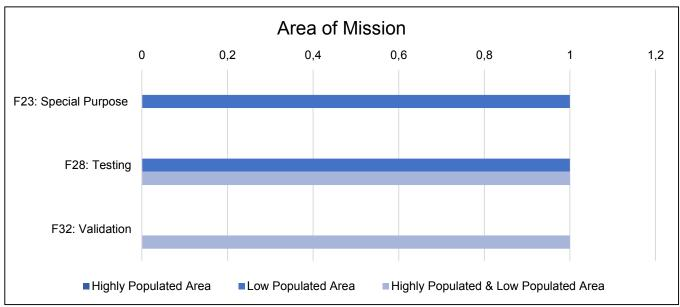


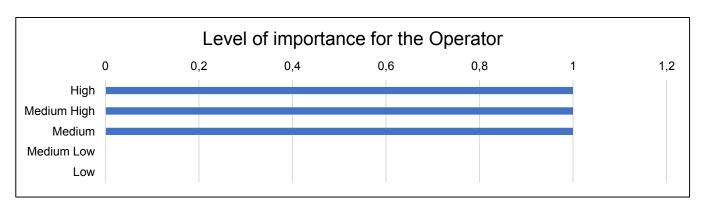


Future Operations 2/4 E22: Remote Operations - Sensing







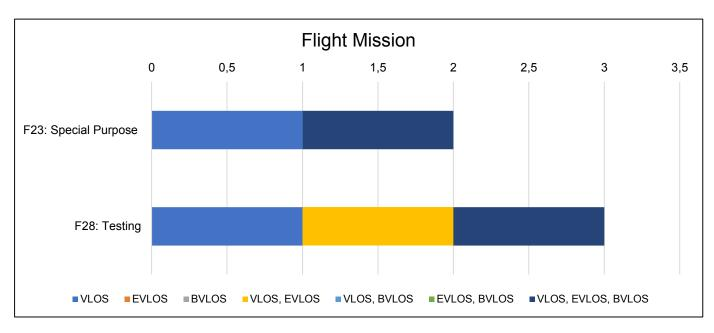


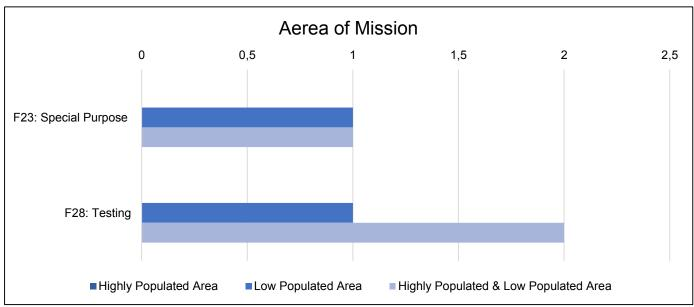


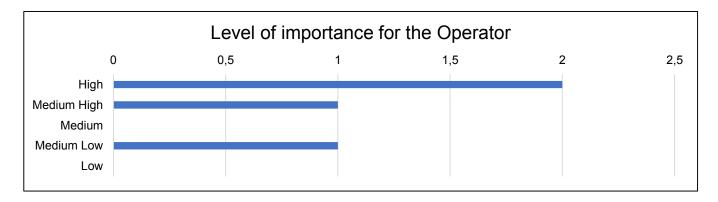


Future Operations 3/4 E22: Remote Operations - Sensing







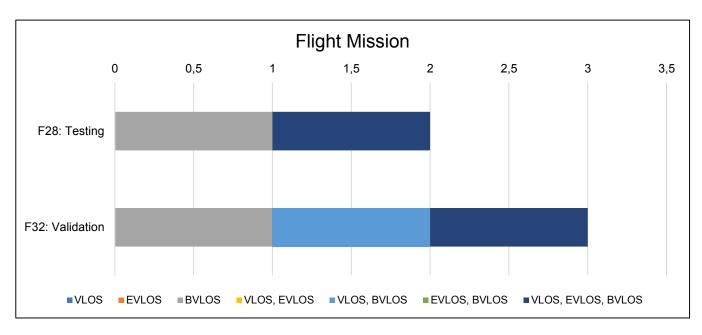


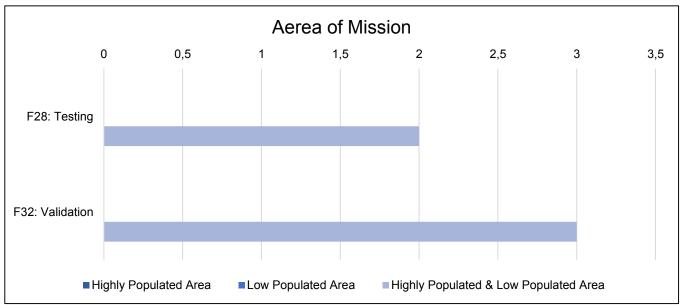


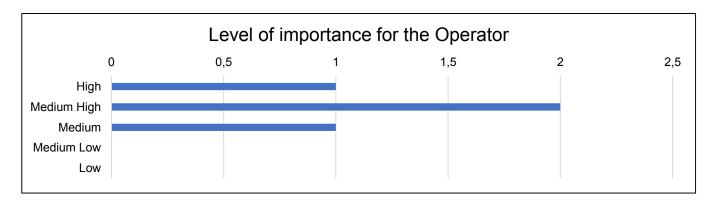


Future Operations 4/4 E22: Remote Operations - Sensing







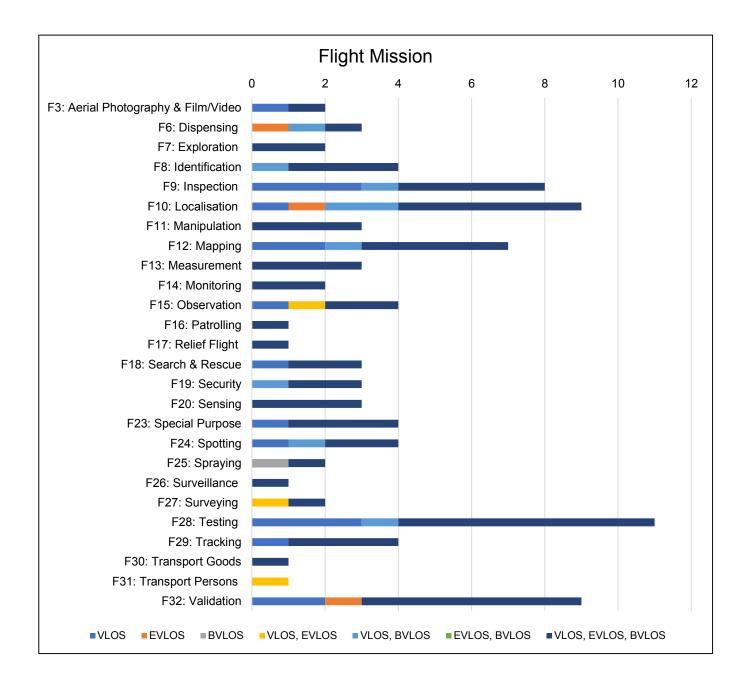






Future Operations 1/4 (1) E23: Testing / Research / Development / Science



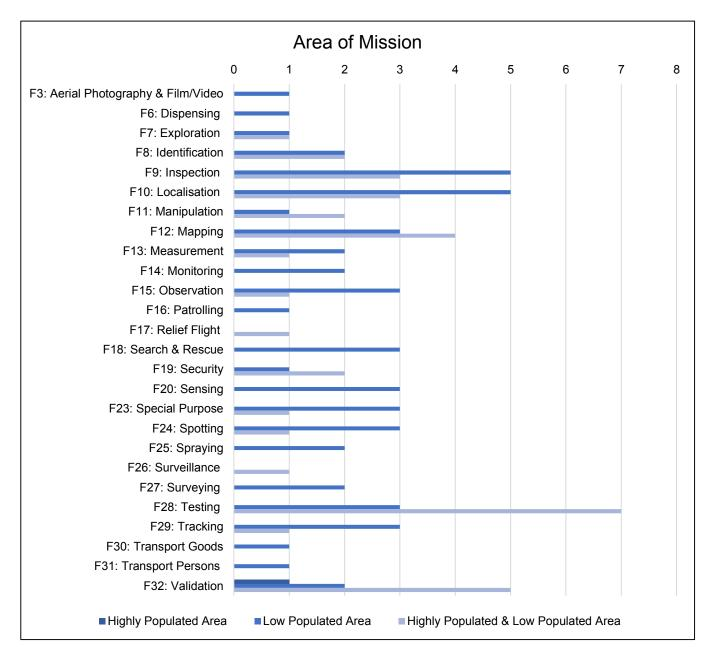


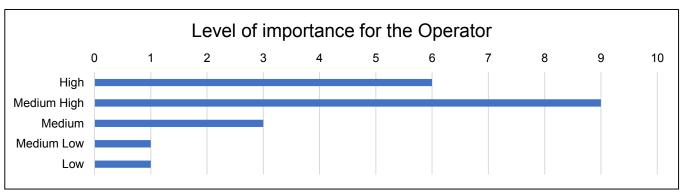




Future Operations 1/4 (2) E23: Testing / Research / Development / Science





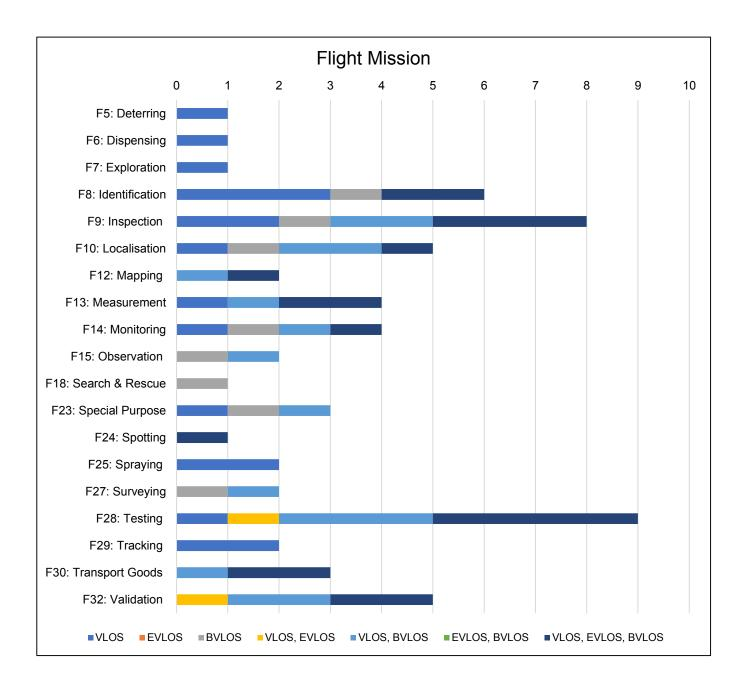






Future Operations 2/4 (1) E23: Testing / Research / Development / Science





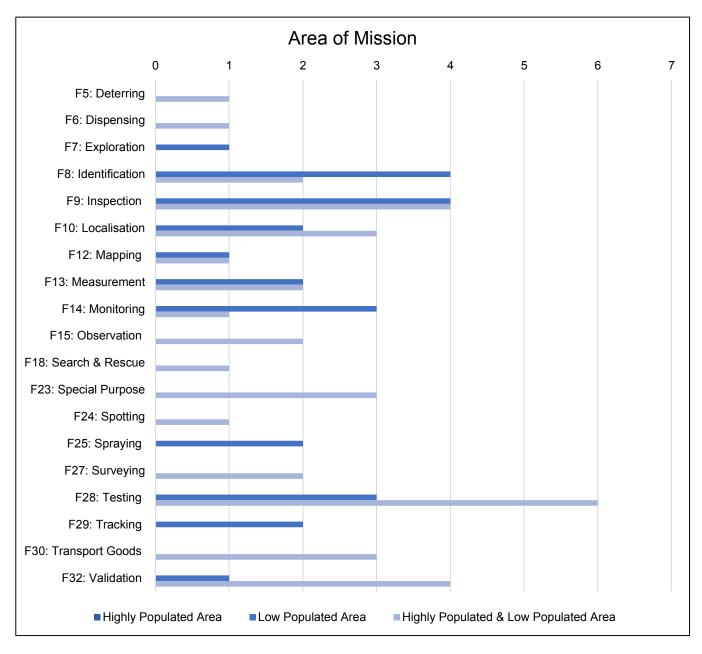


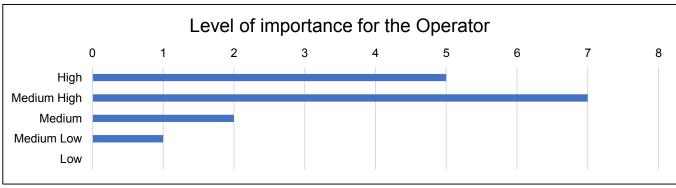


Future Operations 2/4 (2)

E23: Testing / Research / Development / Science





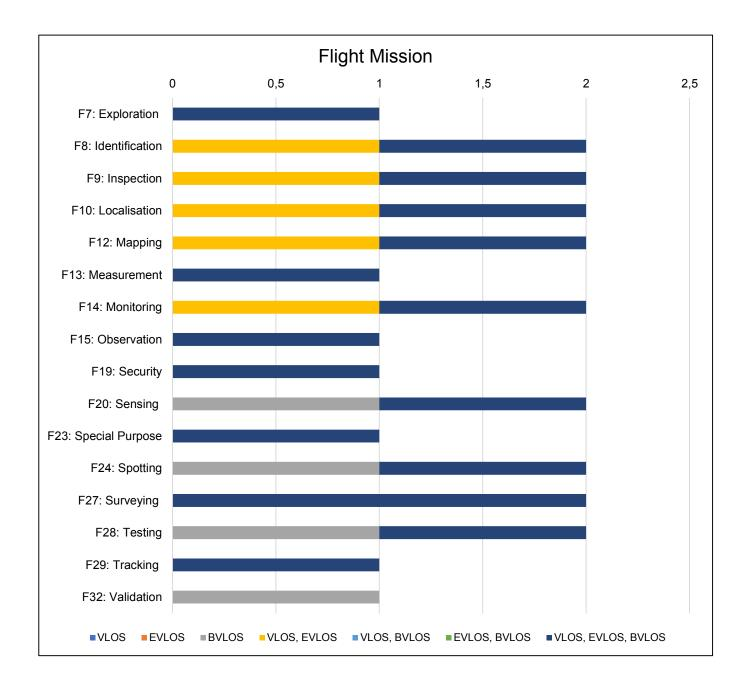






Future Operations 3/4 (1) E23: Testing / Research / Development / Science



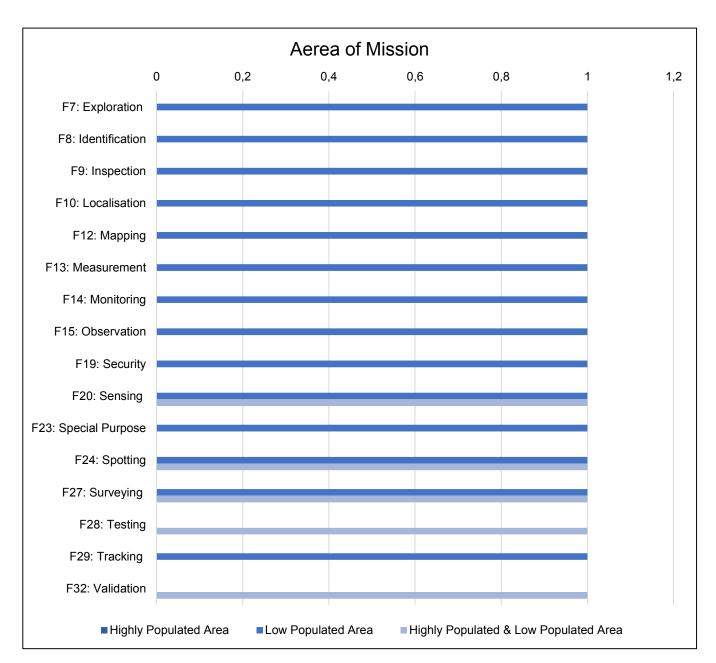


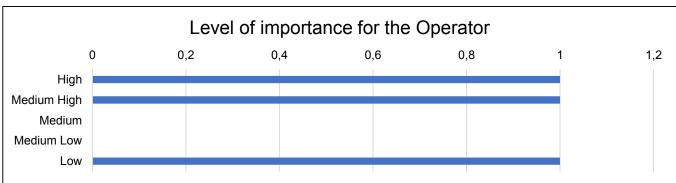




Future Operations 3/4 (2) E23: Testing / Research / Development / Science





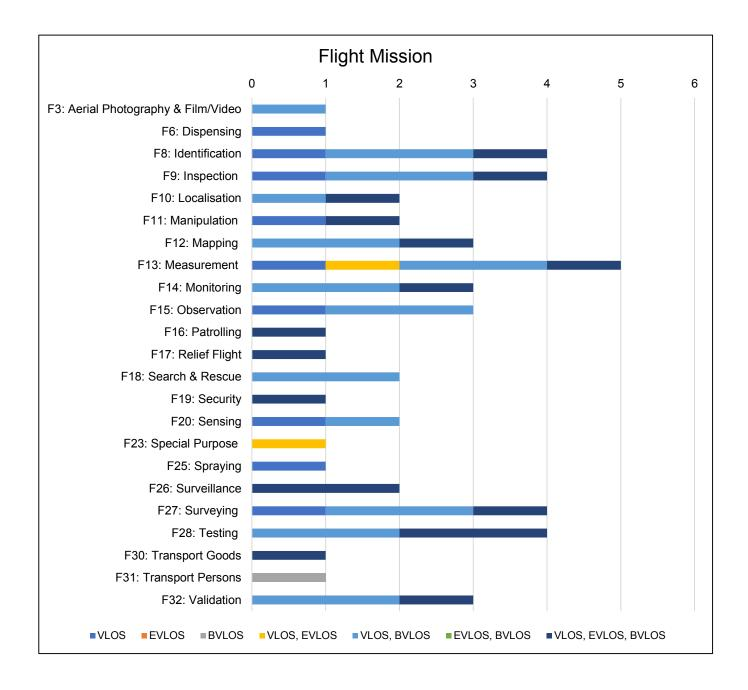






Future Operations 4/4 (1) E23: Testing / Research / Development / Science



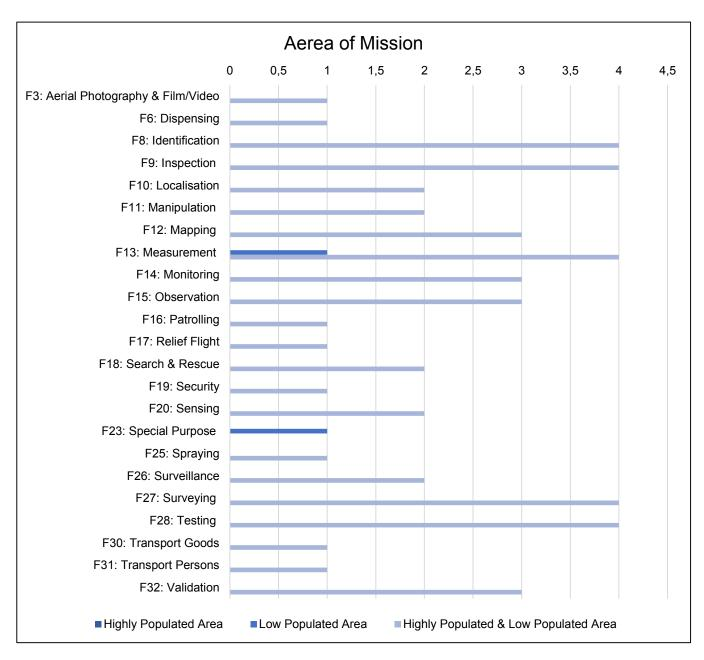


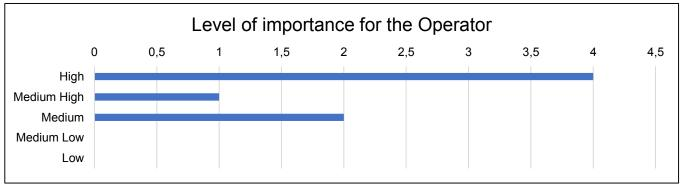




Future Operations 4/4 (2) E23: Testing / Research / Development / Science







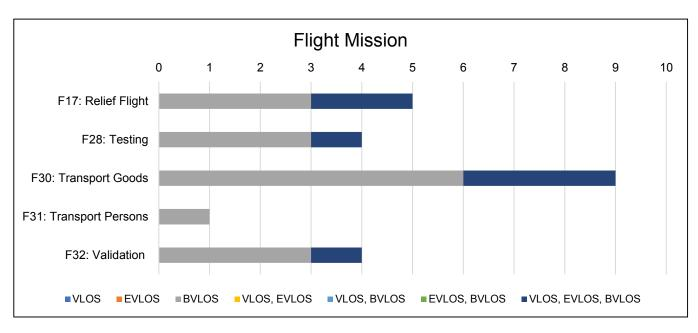


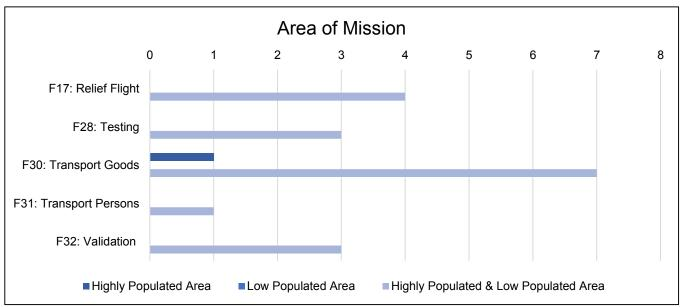


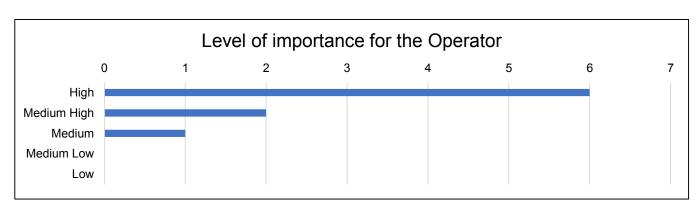
Future Operations 1/4

E24: Transport









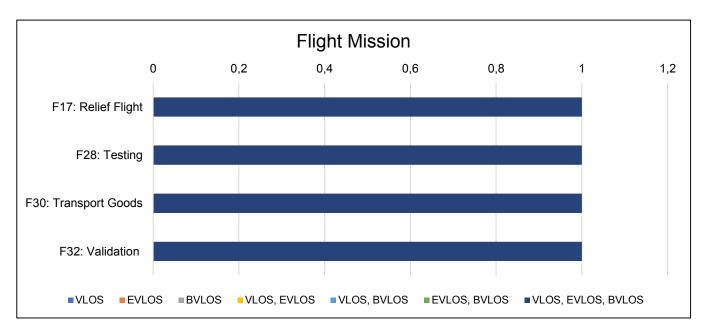


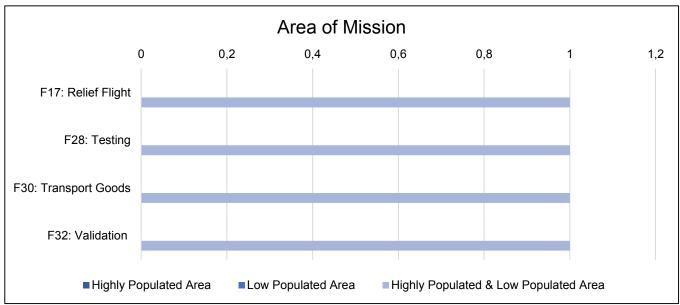


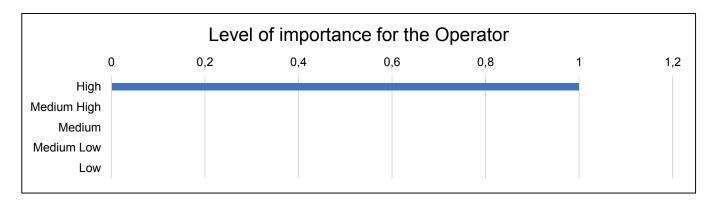
Future Operations 2/4

E24: Transport









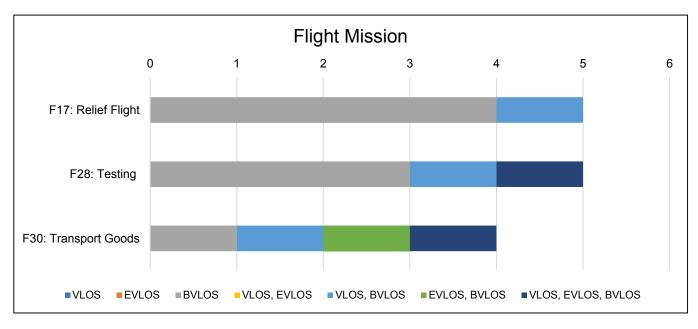


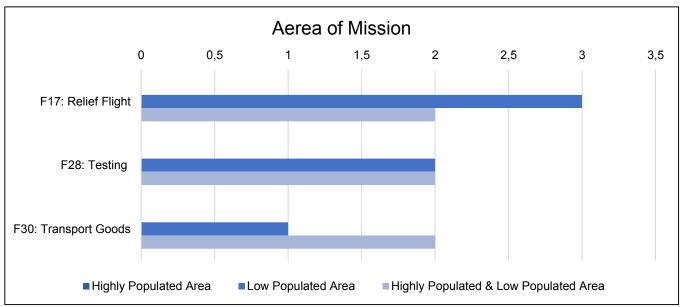


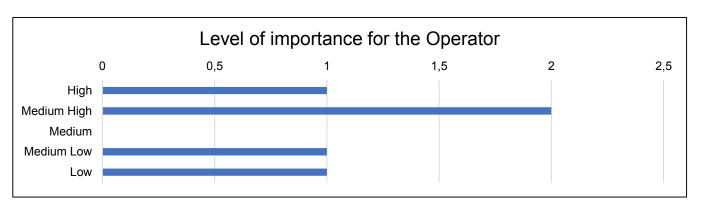
Future Operations 3/4

E24: Transport









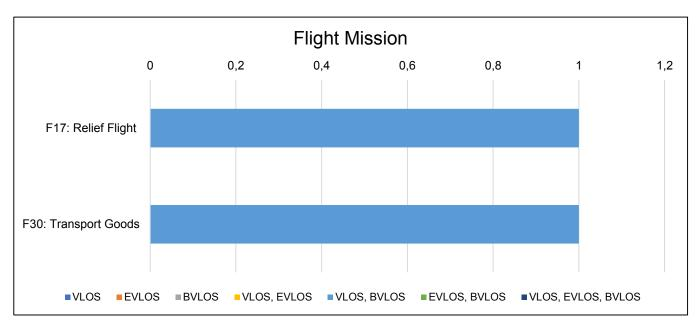


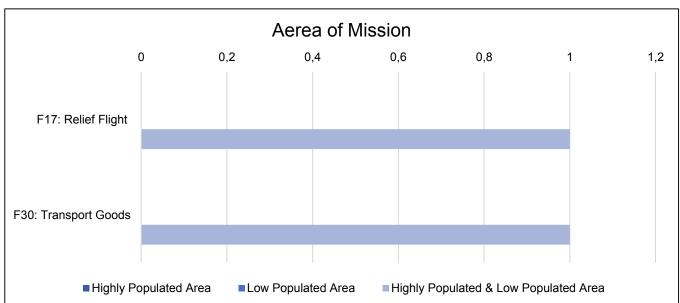


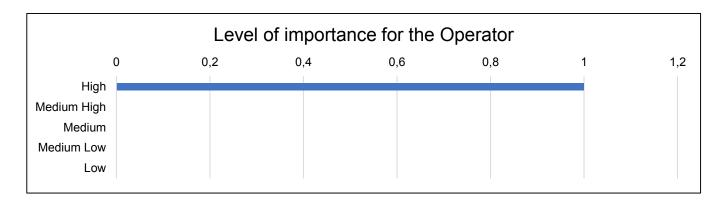
Future Operations 4/4

E24: Transport







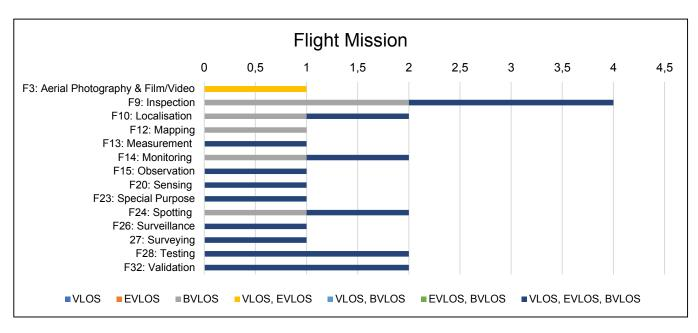


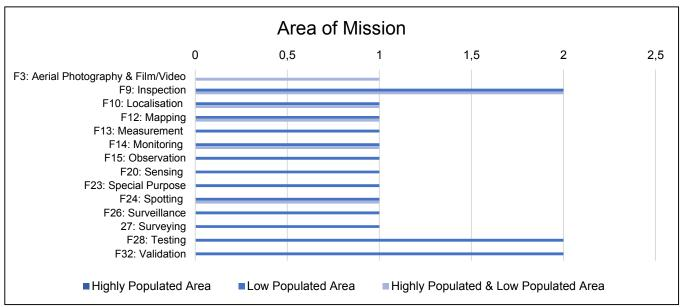


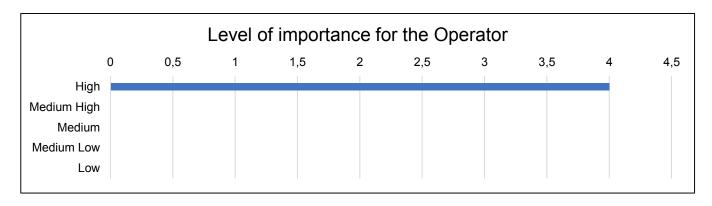


Future Operations 1/4 E25: Utility Companies (Public & Private)







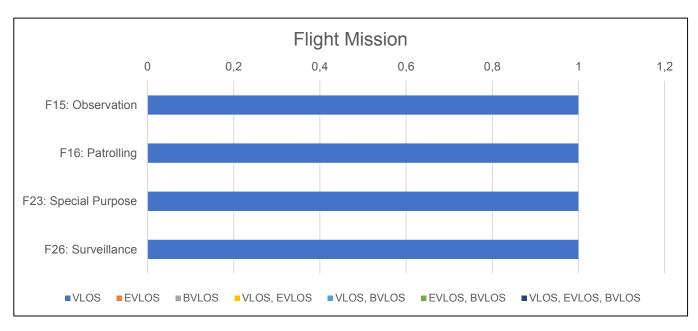


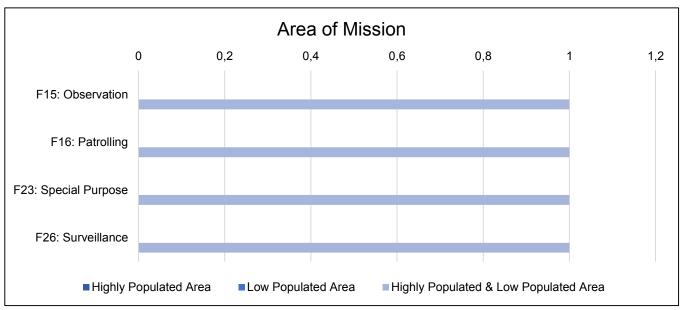


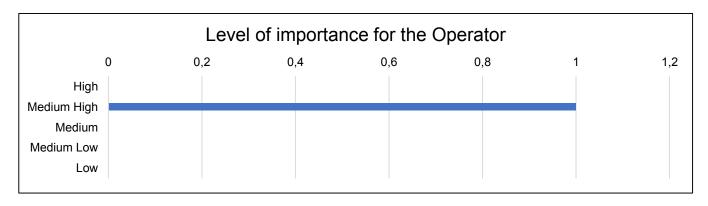


Future Operations 2/4 E25: Utility Companies (Public & Private)







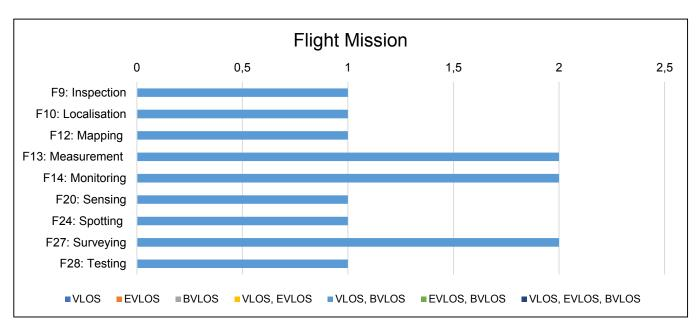


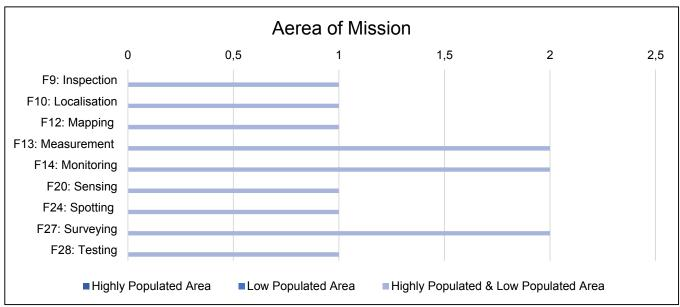


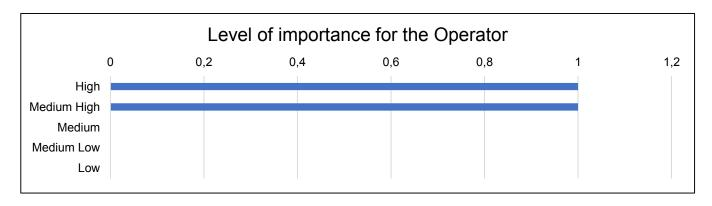


Future Operations 3/4 E25: Utility Companies (Public & Private)







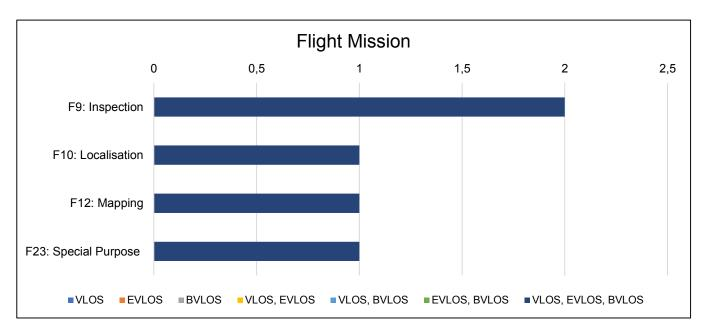


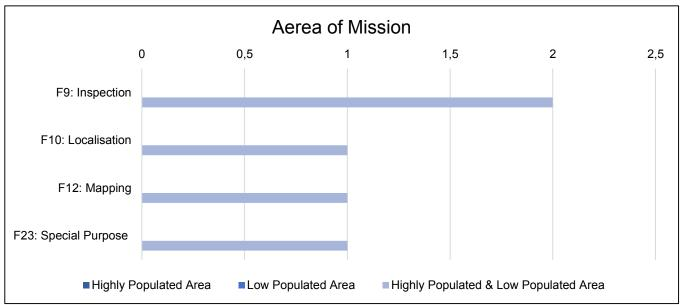


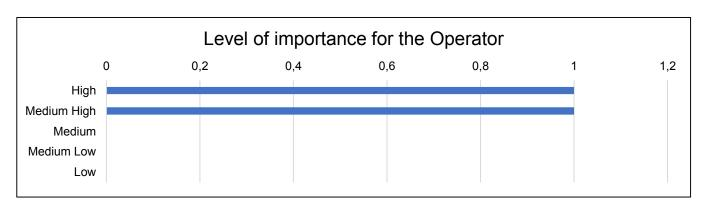


Future Operations 4/4 E25: Utility Companies (Public & Private)















ANNEX

PART 1 – UAS OPS

SECTION 3

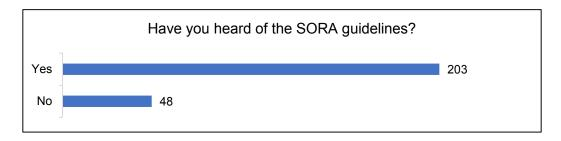
RISK ANALYSIS METHODS

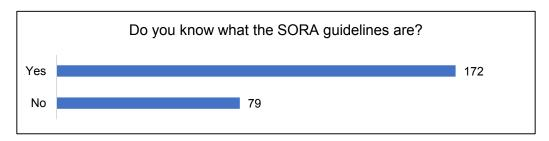
SORA ACCESS & USE

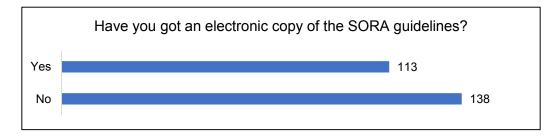


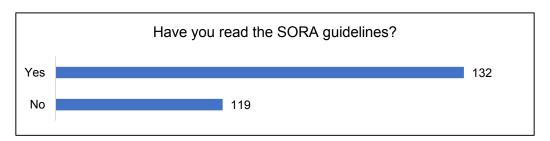
SORA Access & Use 1/5

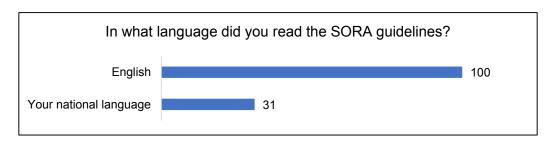








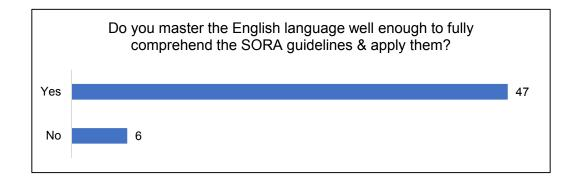


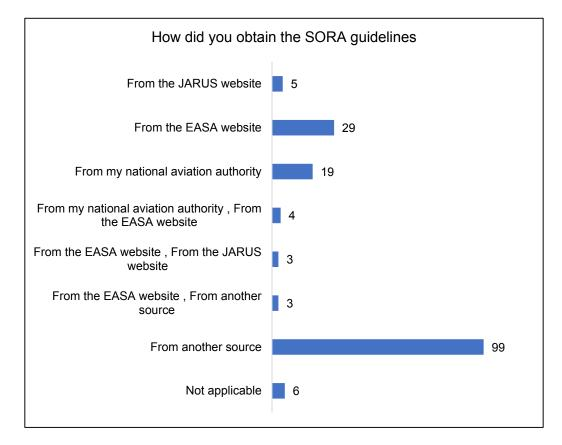


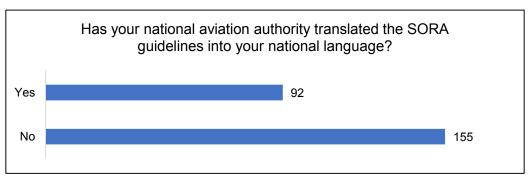


SORA Access & Use 2/5








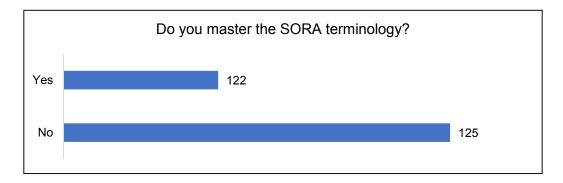


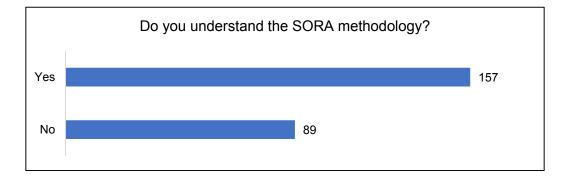


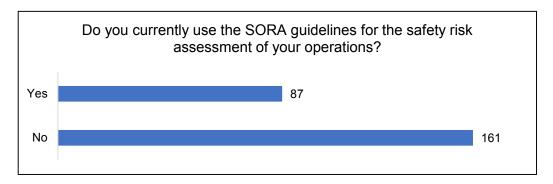
SORA Access & Use 3/5







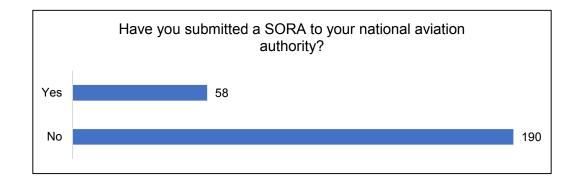


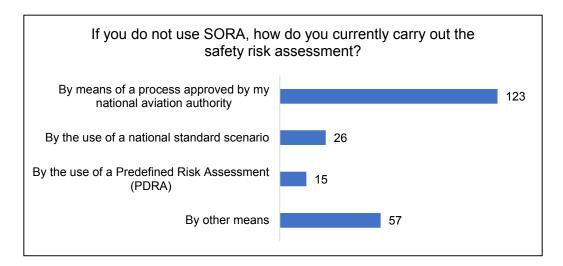




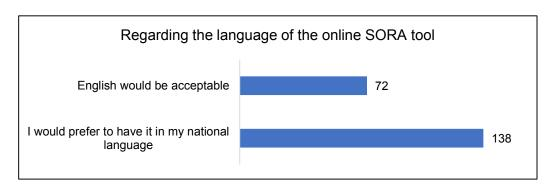
SORA Access & Use 4/5







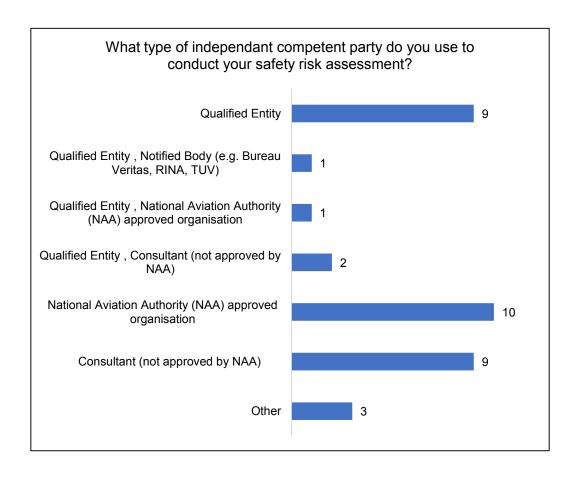


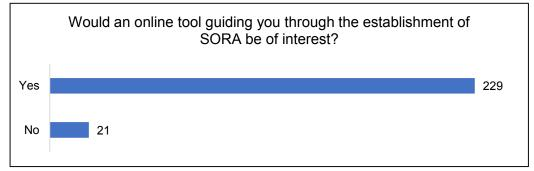




SORA Access & Use 5/5











ANNEX

PART 2 – OPS RISK

PERCEPTION OF SORA



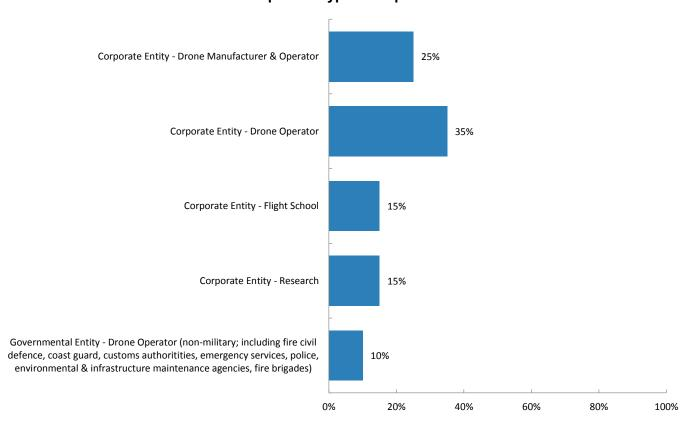


Table 1 The Contributors

(Qualified to contribute in function responses supplied in UAS OPS survey)

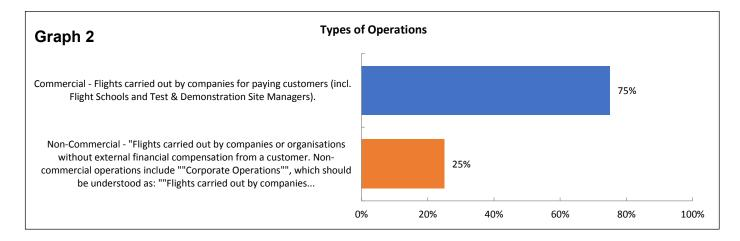
1	Goldy Aviarions	Belgium
2	DeltaCopter SRL	Belgium
3	UAS Consulting	Belgium
4	SKY FUN	Bulgaria
5	Unmanned Systems Bulgaria	Bulgaria
6	Dronotique	France
7	Kopter-Profi GmbH	Germany
8	Aerodrone (Ireland)	Ireland
9	Skyline	Italy
10	Operator X	Italy
11	Flyover di Vania Di Francesco	Italy
12	ANWB Medical Air Assistance	Netherlands
13	NLR	Netherlands
14	Drone Class	Netherlands
15	CNBOP-PIB	Poland
16	Civil Aviation Authority	Poland
17	Zangano	Spain
18	Nordluft	Sweden
19	Fotokite	Switzerland
20	Tethered Drone Systems Ltd	UK

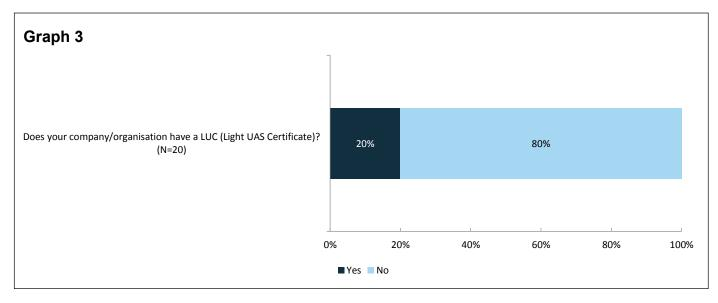
Graph 1 Types of Operators

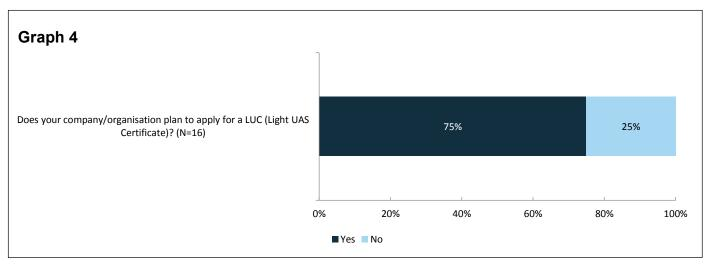






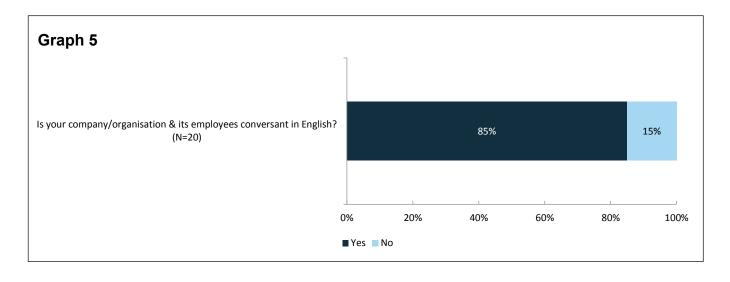




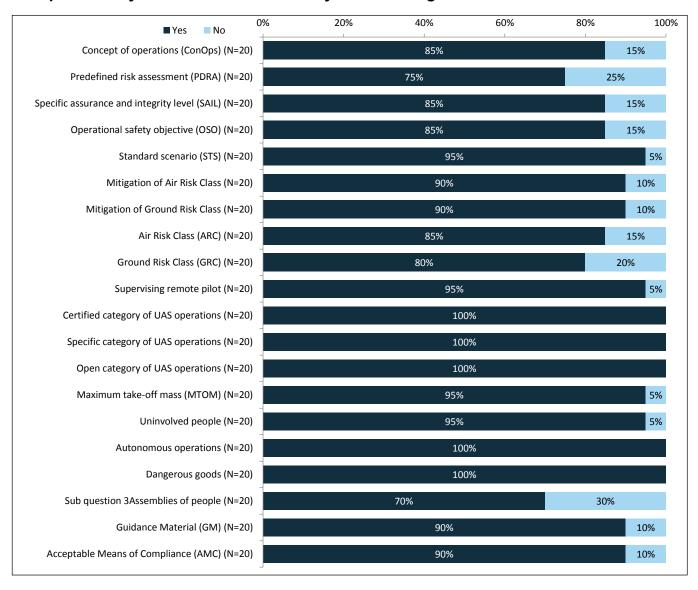








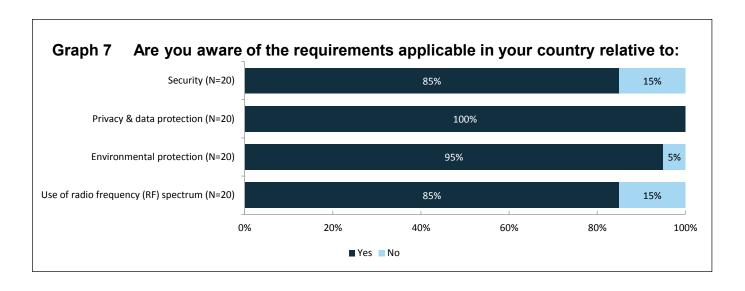
Graph 6 Do you know what is meant by the following

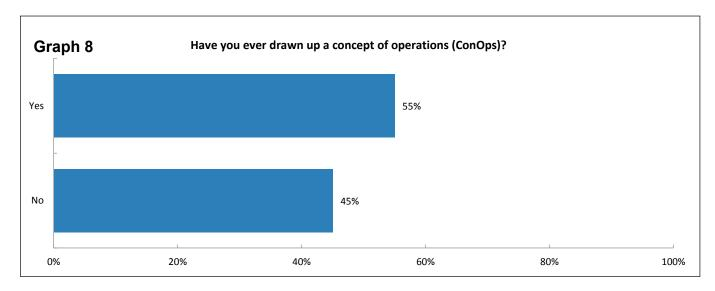


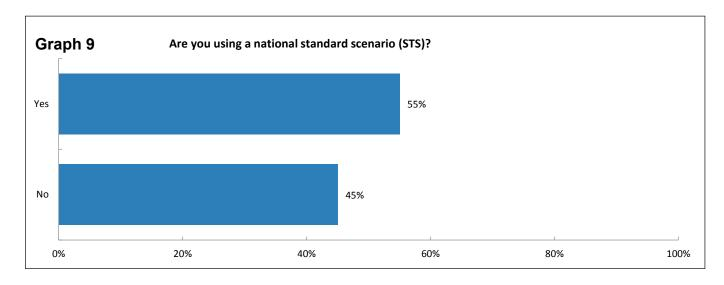






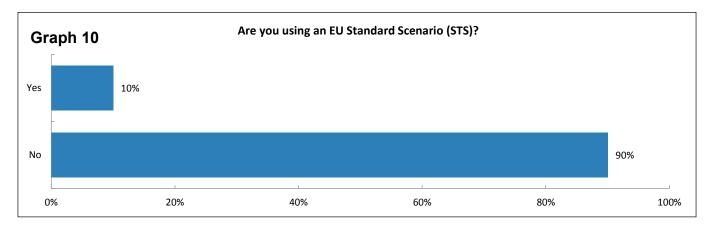


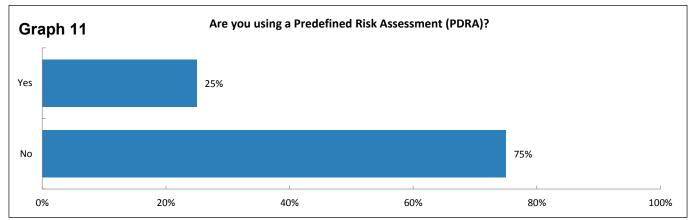


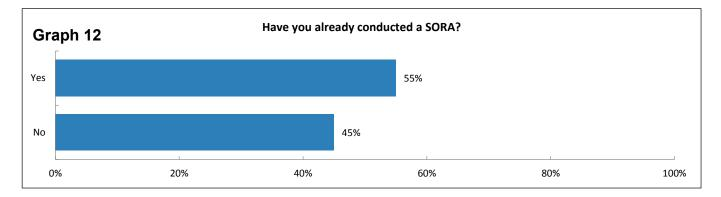


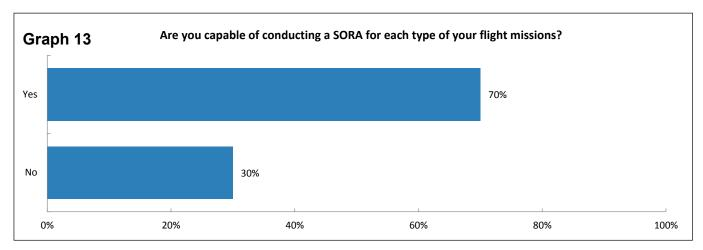










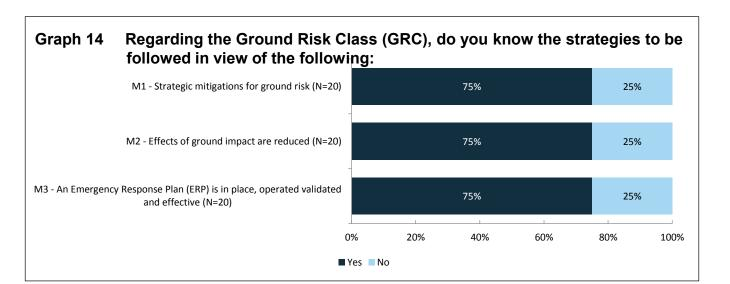


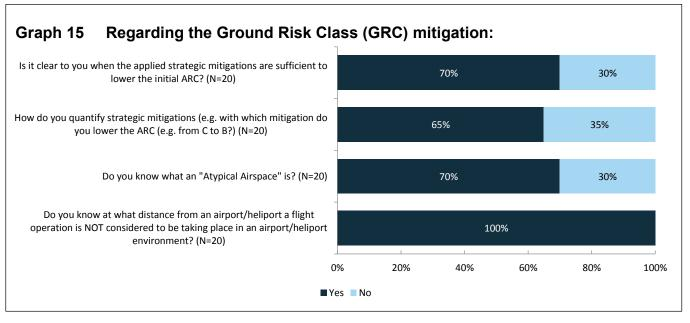


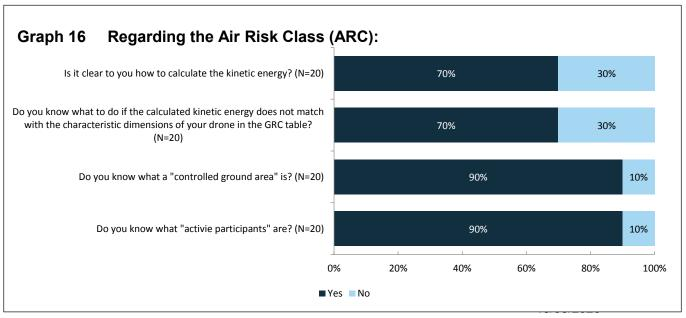






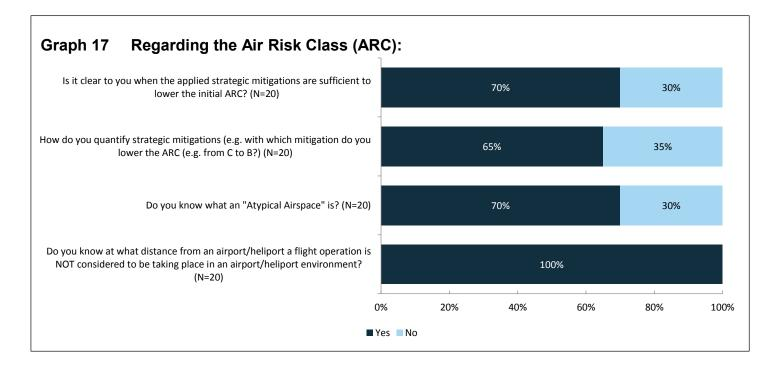


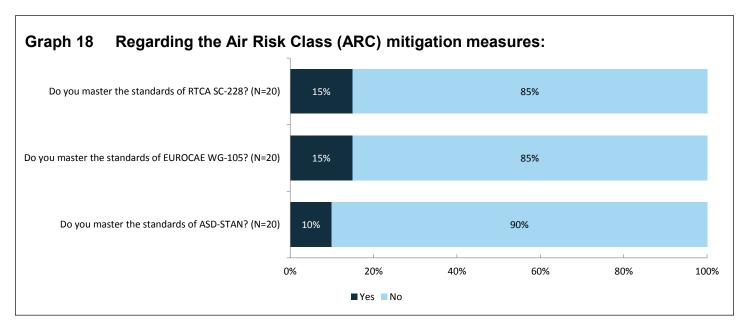


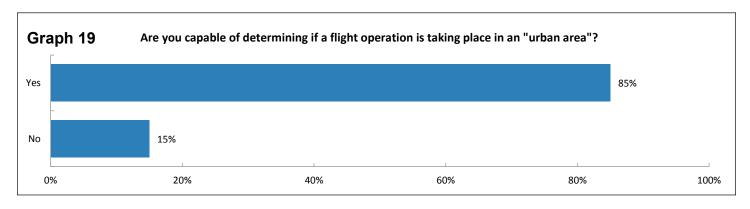








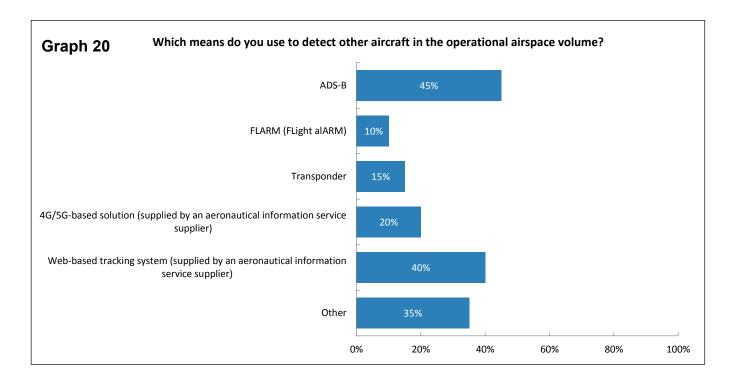


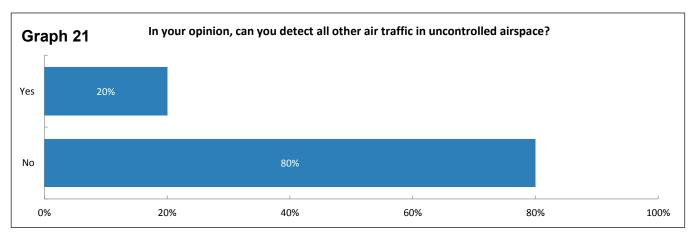


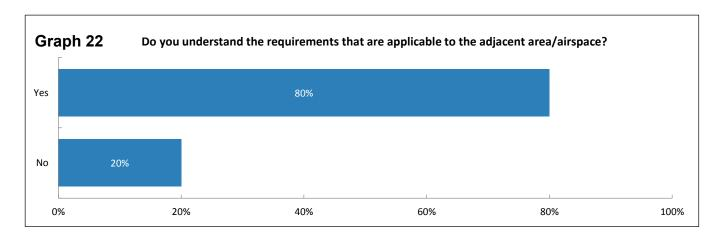
















Incident. An occurrence, other than an accident, associated with the operation of an aircraft which affects or could affect the safety of operation.

